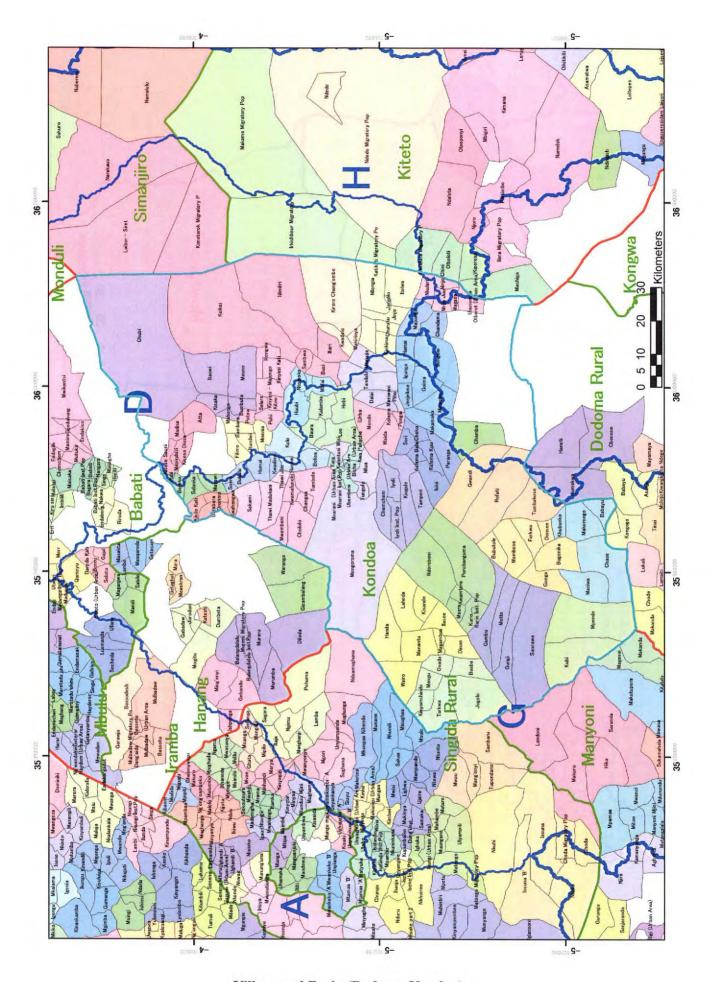
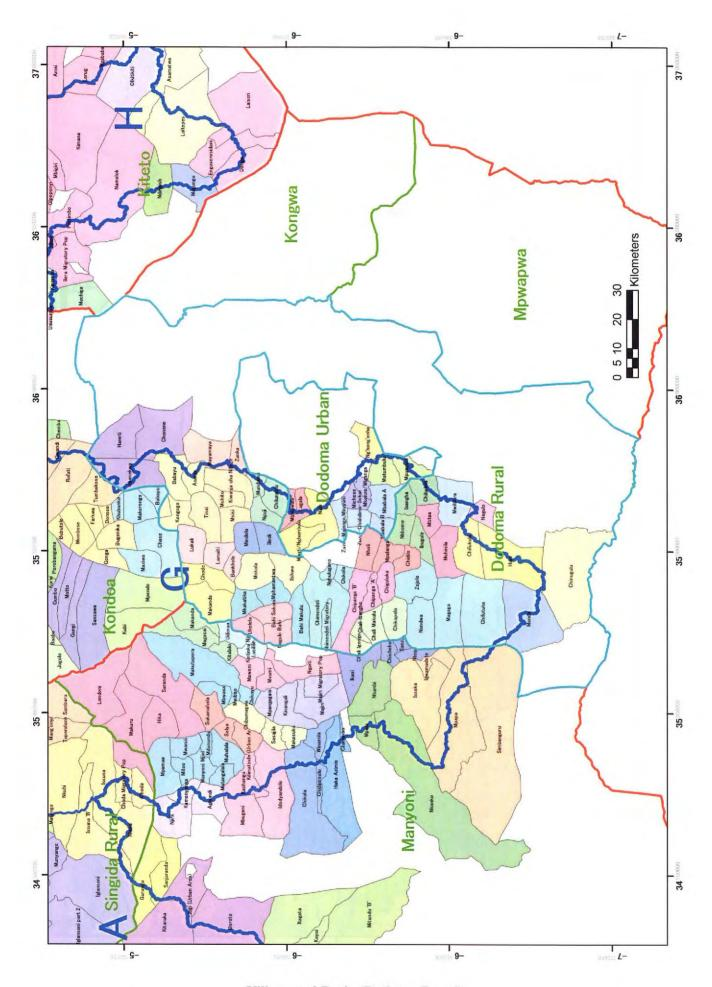
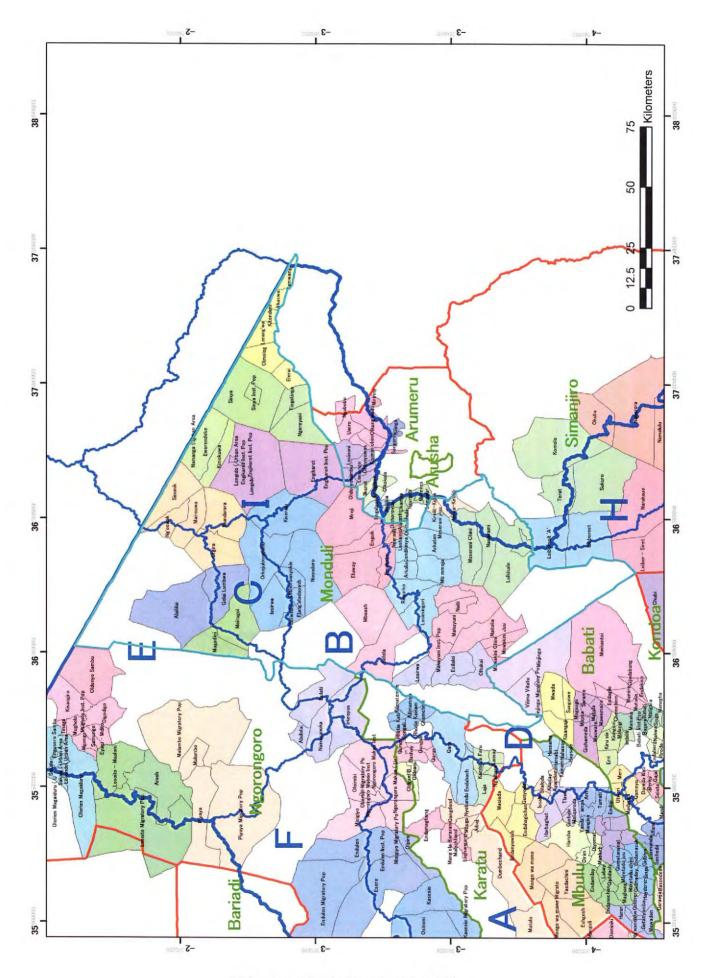
Data J GIS Map for Village and Basin



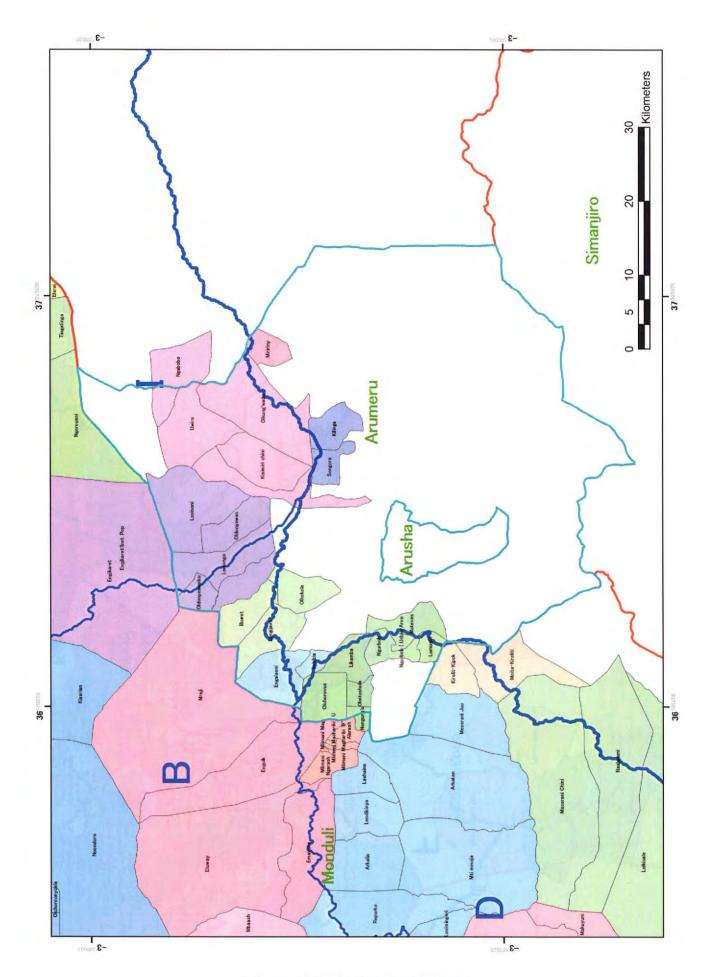
Village and Basin (Dodoma Kondoa)



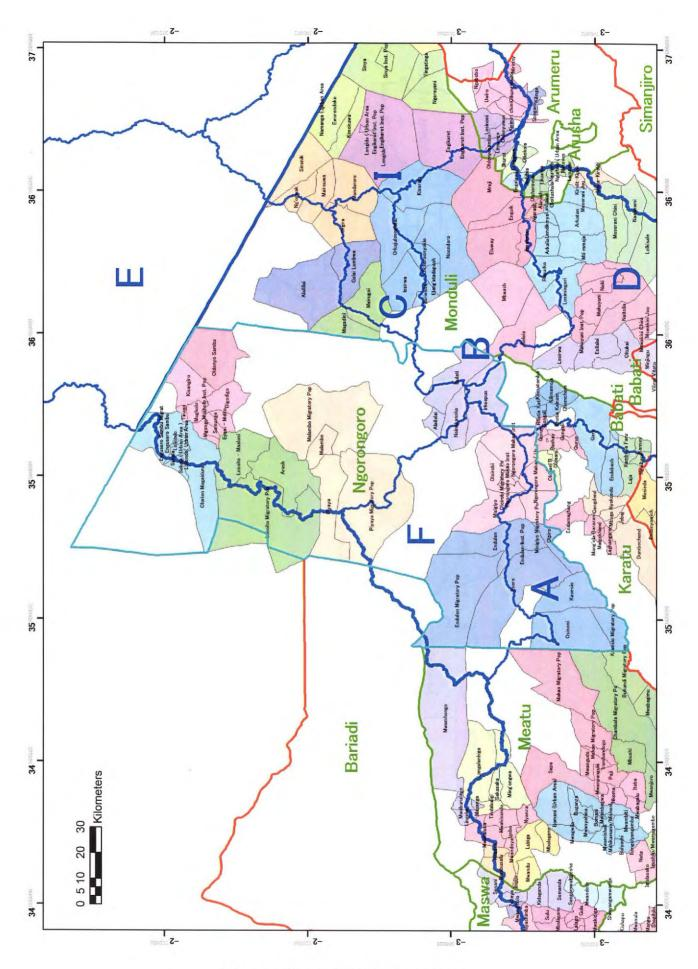
Village and Basin (Dodoma Rural)



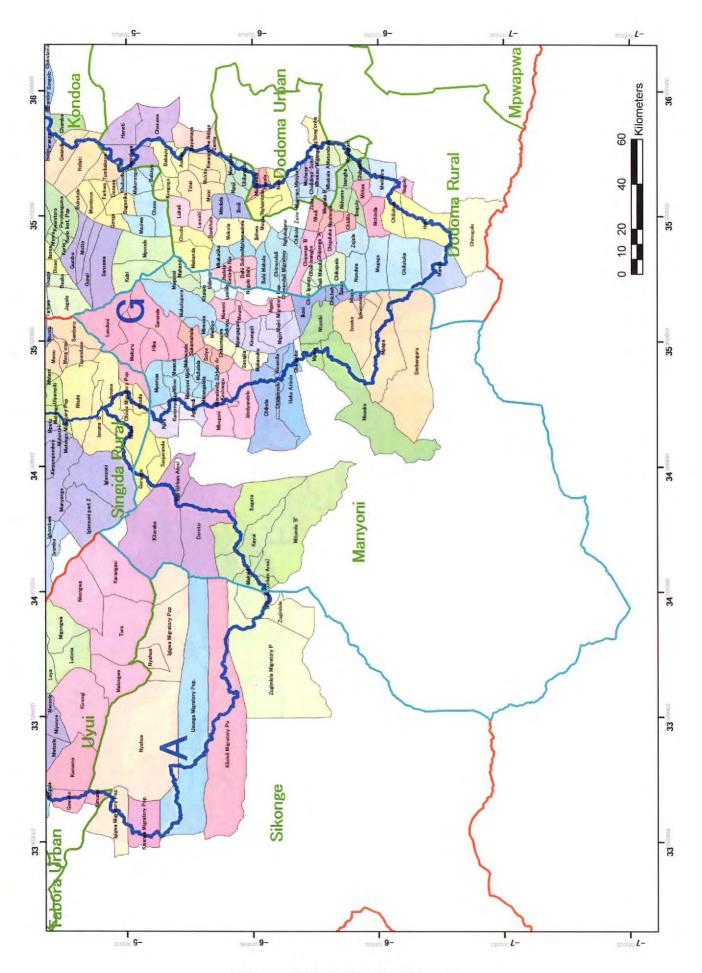
Village and Basin (Arusha Monduli)



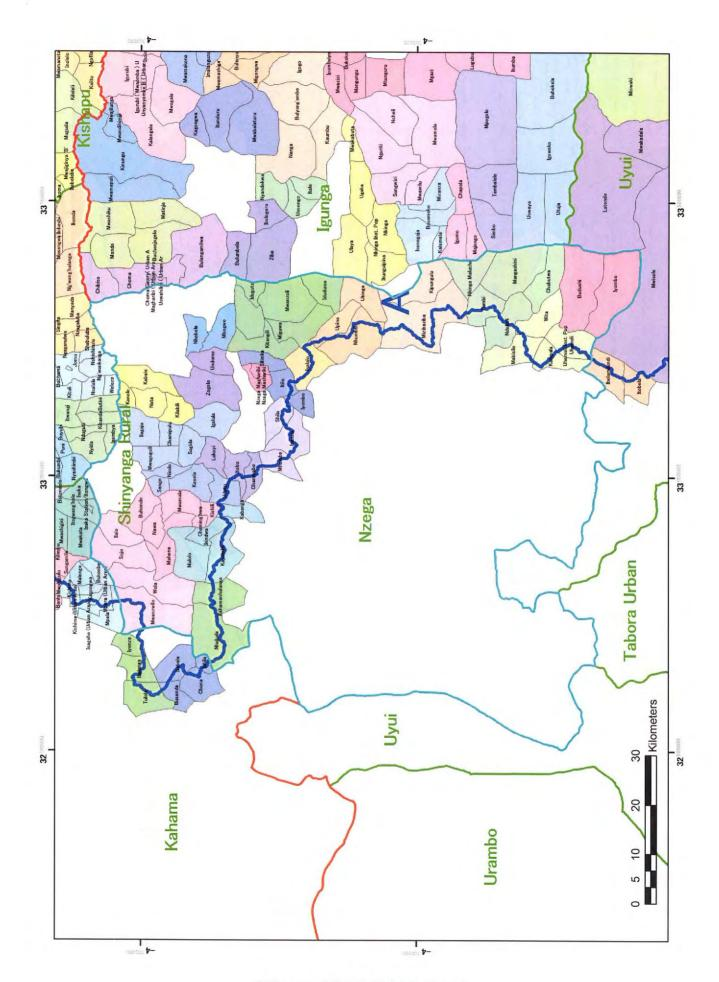
Village and Basin (Arusha Arumeru)



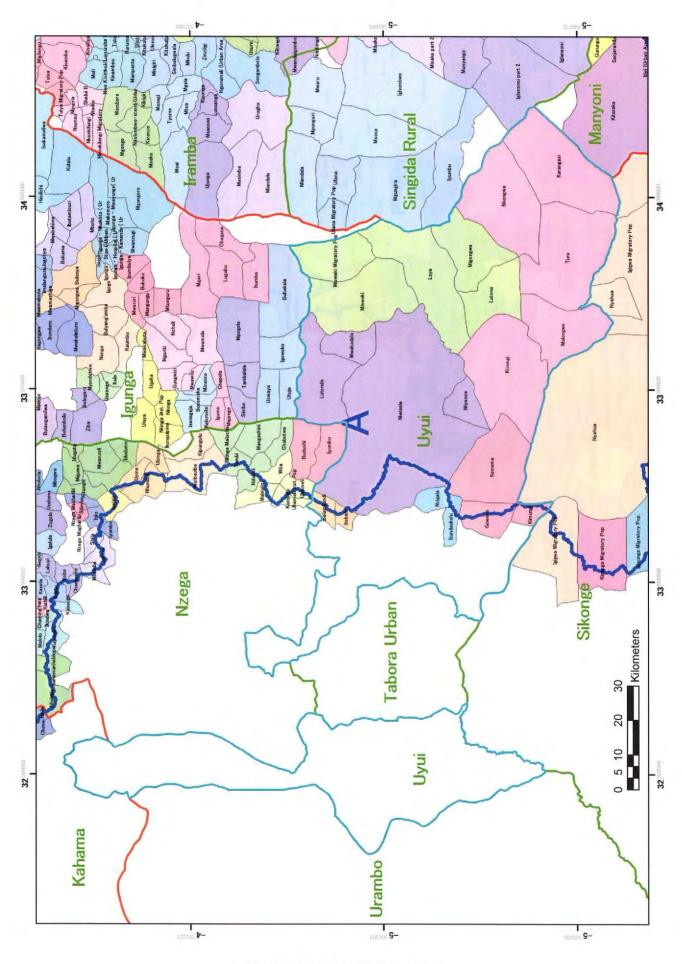
Village and Basin (Arusha Ngorongoro)



Village and Basin (Singida Manyoni)



Village and Basin (Tabora Nzega)



Village and Basin (Tabora Uyui)