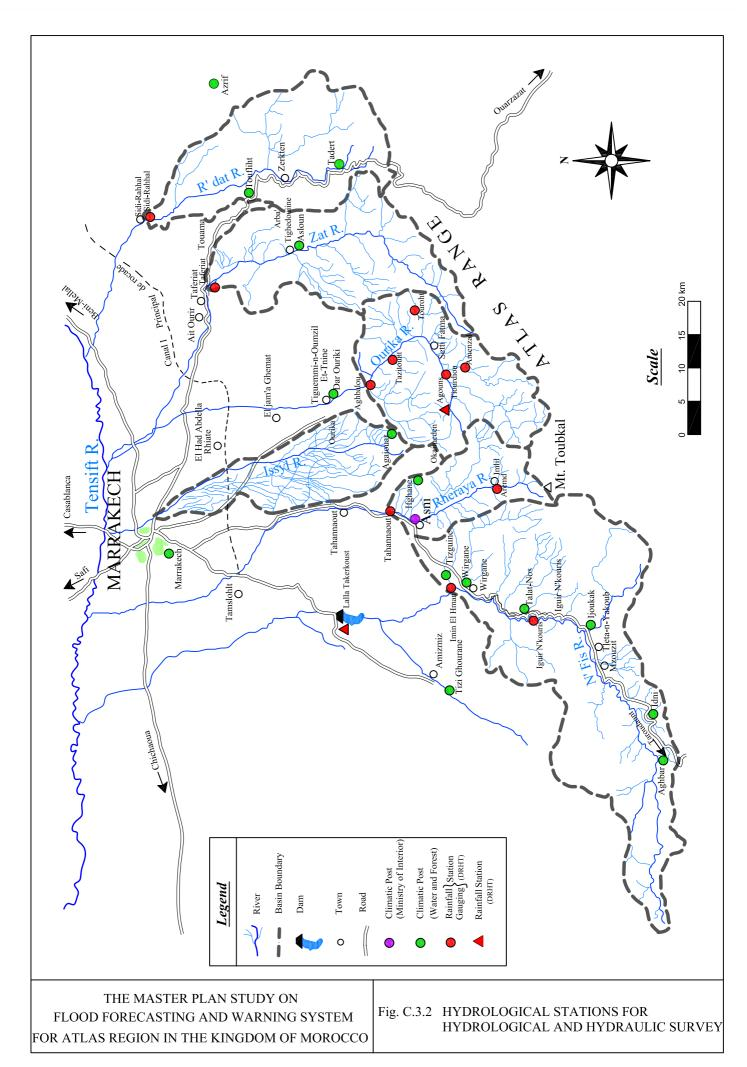
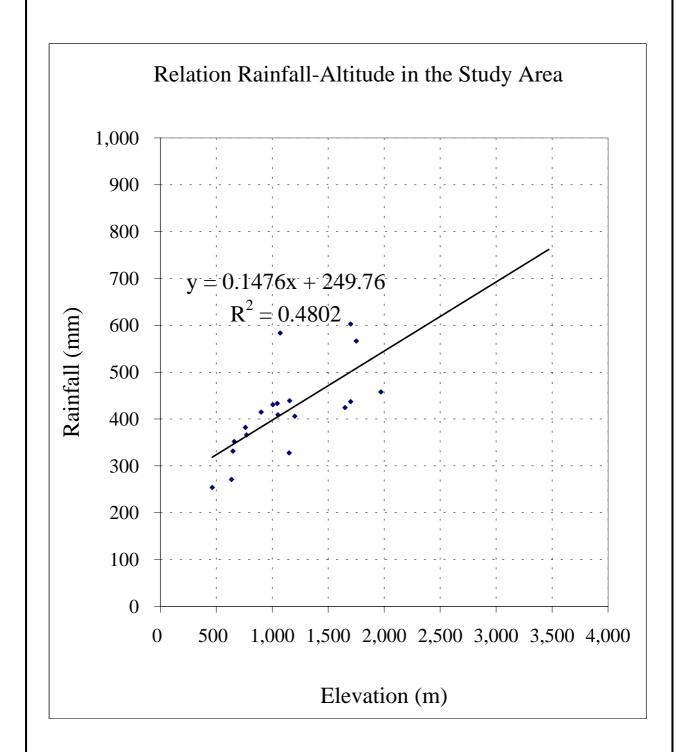


C-F12

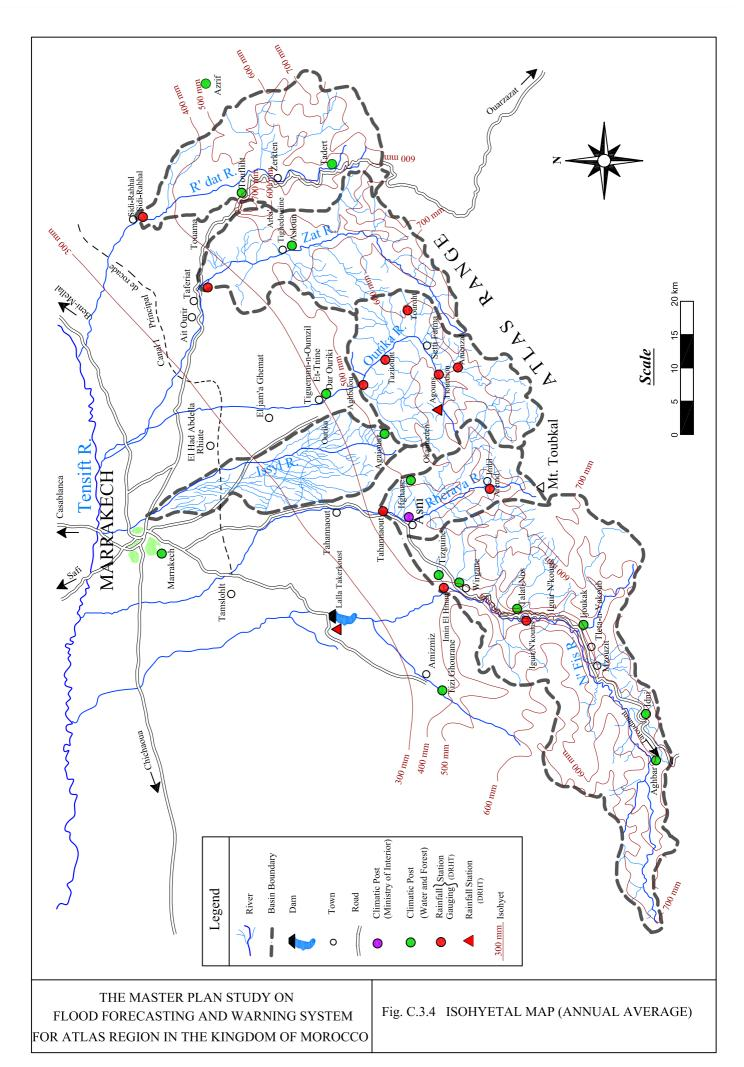


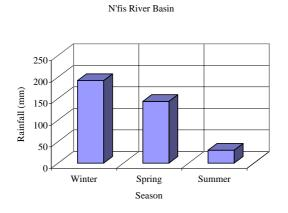
C-F13

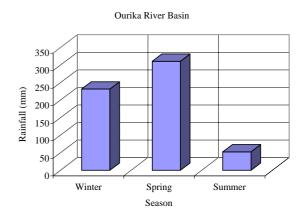


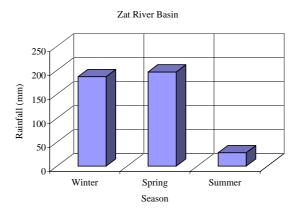
THE MASTER PLAN STUDY ON FLOOD FORECASTING AND WARNING SYSTEM FOR ATLAS REGION IN THE KINGDOM OF MOROCCO

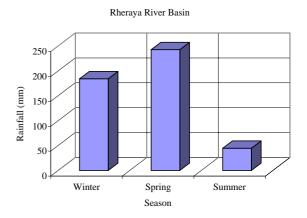
Fig. C.3.3 RELATION BETWEEN RAINFALL AND ALTITUDE IN STUDY AREA

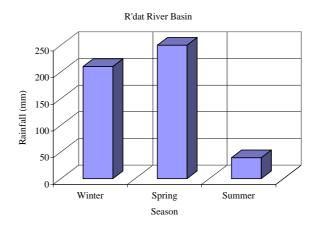


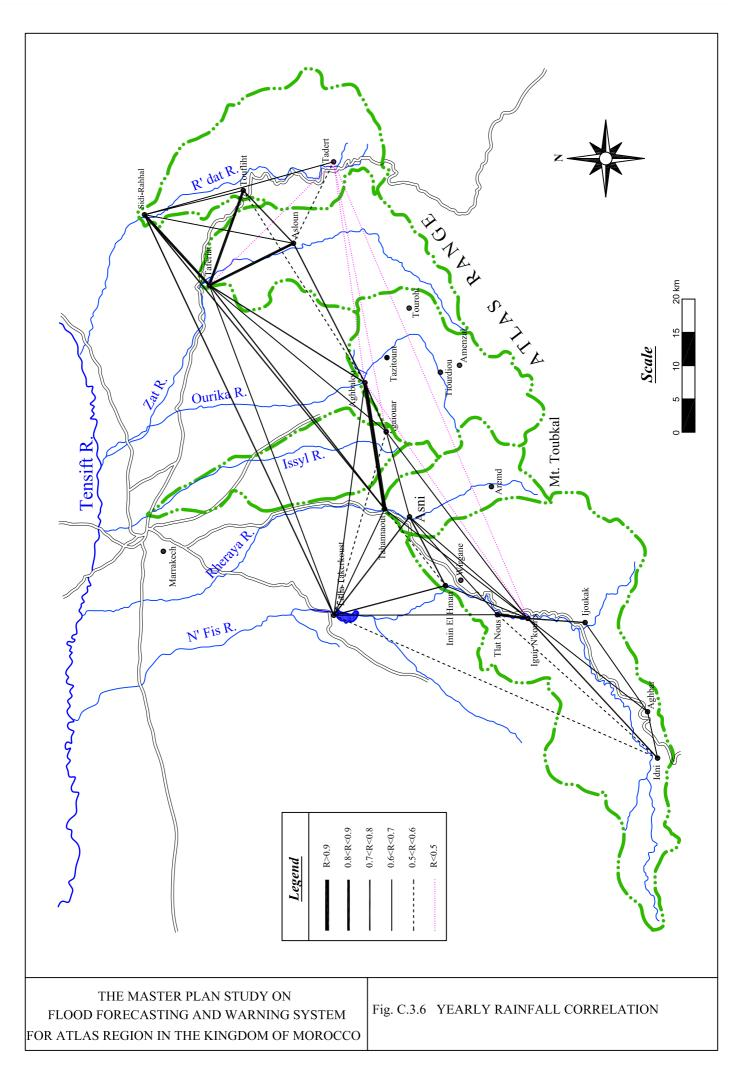












C-F17