

Figure C.7.2 Map of Forest Age Categories

data source: Lesoprojekt

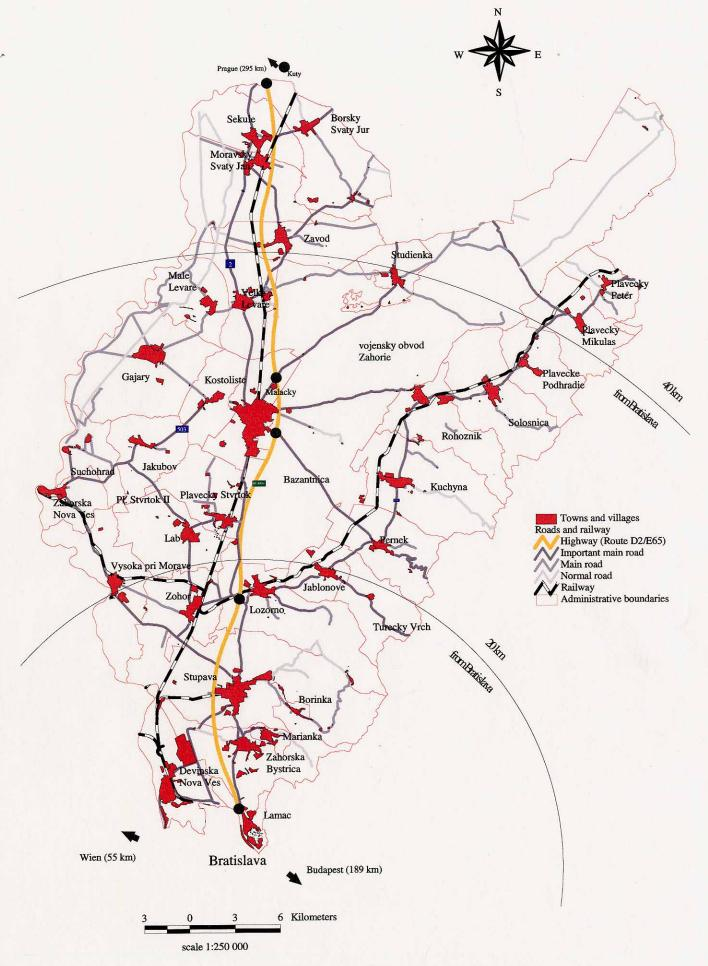


Fig. C.8.1 Road and Railway Network Map

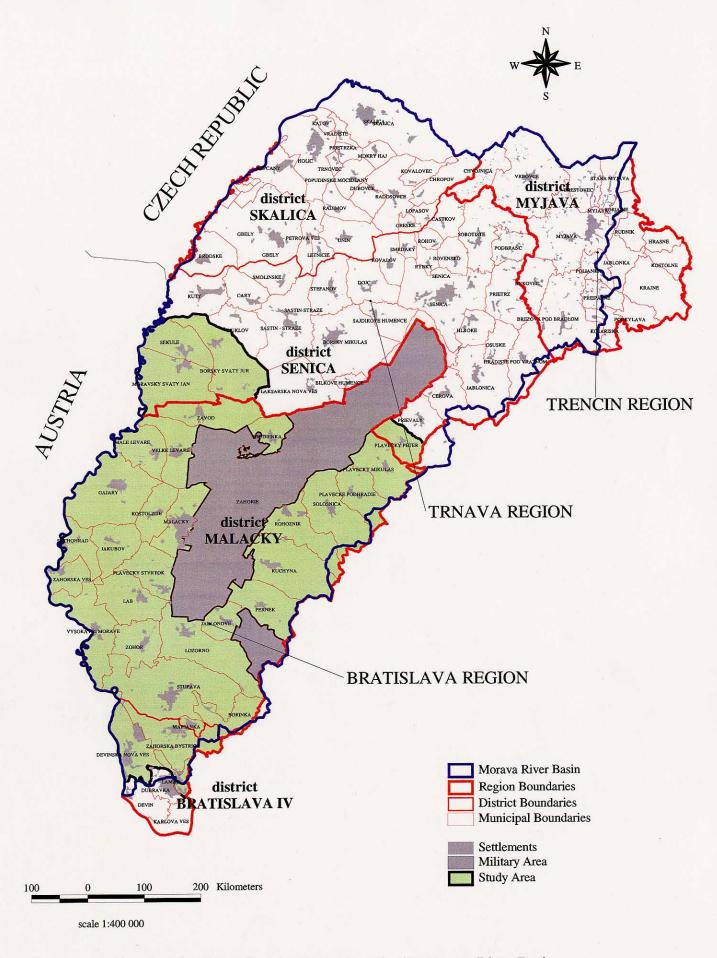


Figure C.9.1 Administrative Boundaries in the Morava River Basin source:GCI

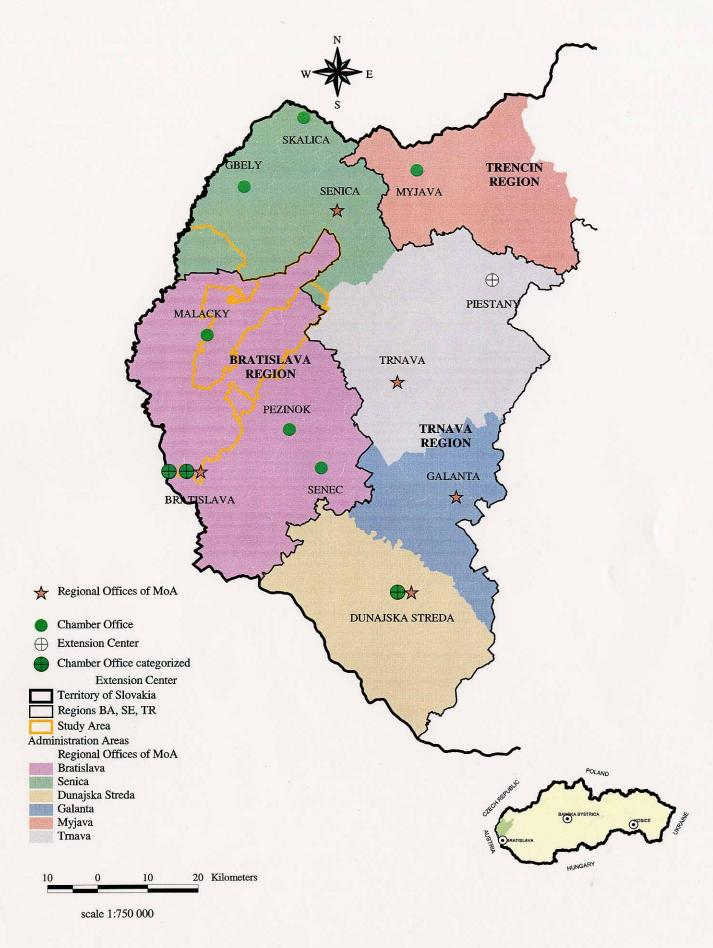


Figure C.9.2 Location Map of Extension Offfice