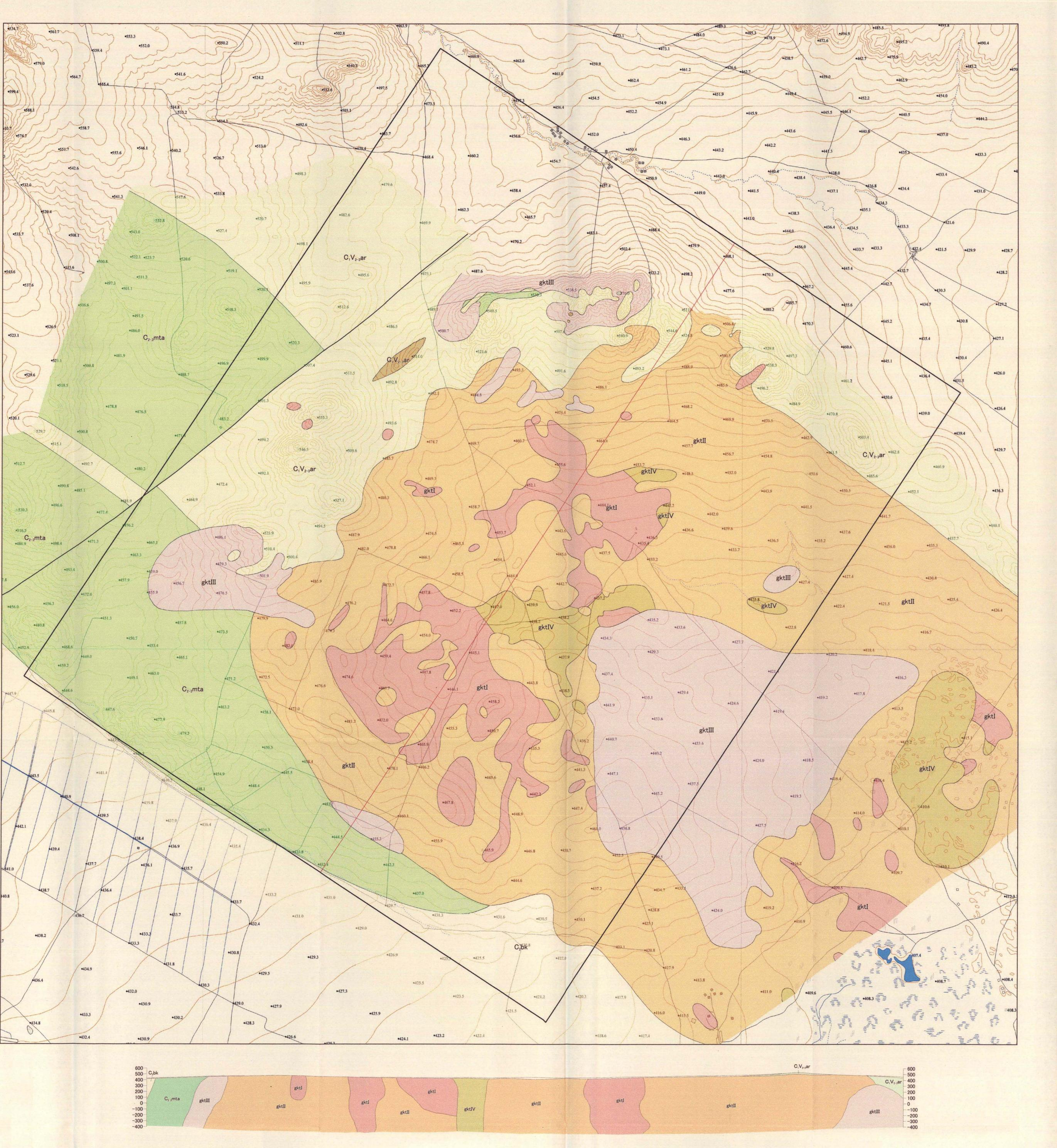
## Appendix 3-3 Progress Record of Drilling

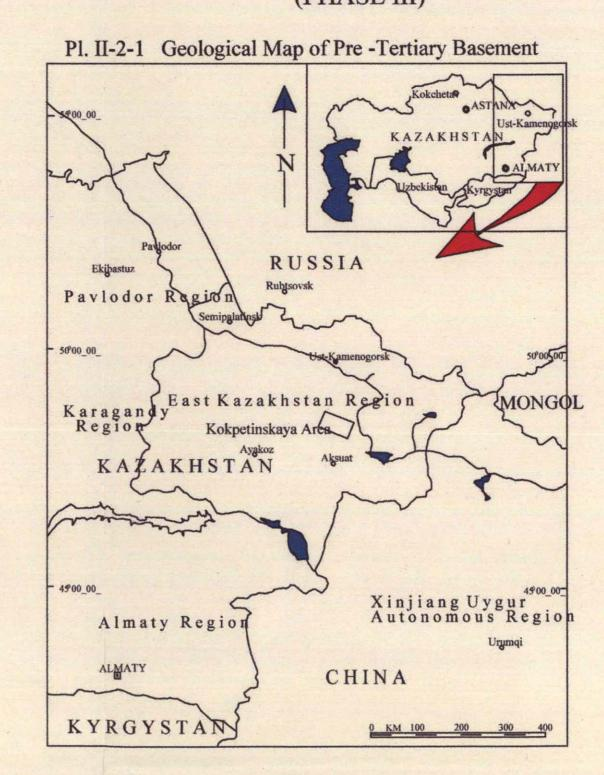
Appendix 3-3 Progress Record of Drilling

							Plan	Result
Item of the survey		Quantity of works	2002					2003
			June	July	August		September -	- January
Travel (Japan to Kazakhstan)				30				
	ransportation of materials and preparation			7. 4 S				
Drilling survey	No. 1 machine No. 2 machine No. 3 machine total  Dismount	9holes, 508.5m 9holes, 432.0m 49holes, 1327.0m 67holes, 2267.5m No.1 machine No.2 machine		4	21	27 3 3 27 28 30 23 27 28 30		
Travel (Kazakhstan to Japan) Report making		No. 1 No. 2, 3				31 6 2 9 26 4		
						7		

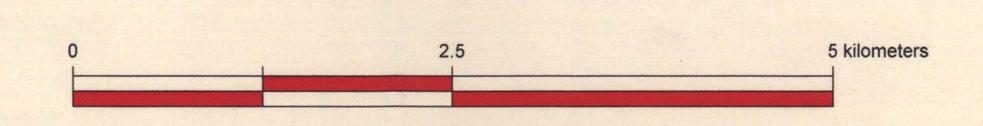
A - 349



## THE MINERAL EXPLORATION IN THE KOKPETINSKAYA AREA THE THE REPUBLIC OF KAZFKHSTAN (PHASE III)



## JAPAN INTERNATIONAL COOPERATION AGENCY METAL MINING AGENCY OF JAPAN JANUARY 2003



## LEGEND

	Maityub formation	C <sub>2-3</sub> mta	conglomerate, sandstone, siltstone, mudstone		
Carboniferous	Bukon formation	C₂bk	conglomerate, sandstone, siltstone, mudstone		
	Arkalyk formation	C <sub>1</sub> V <sub>2-3</sub> ar	shale, sandstone, conglomerate /magnetite rich sandstone		
		gktIV	gabbro		
Permian to Jurassic	Karaotkel batholith	gktIII	granite		
remian to ourassic	Karaotkei batriolitri	gktII	syenite		
		gktI	granitoids		