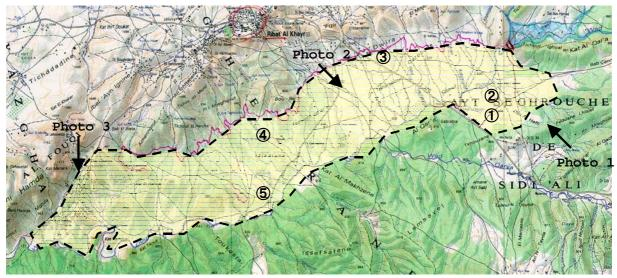
## (7) Site No. 17 Azghar

1) Area of Soil Survey



Map of Azghar Area

2) View of the Area



Photo No.48 View at Upstream of Left Bank of the River (Wad Zloul), near dam site



Photo No.49 Overview of Azghar Area



Photo No.50 View at Downstream of Right Band (Olive cultivation)

3) Soil Investigation



Photo No.51 Point ① Left Bank, Sloping area Shallow soil depth (30-40cm)



Photo No.52 Point ② Left Bank, Gentle sloping area Soil depth (more than 1m)



Photo No.53 Point ③ (1) Very gentle slope



Photo No.54 Point ③ (2) Soil profile Reddish color, deep soil



Photo No.55 Point ④ (1) Gentle sloping area



Photo No.56 Point ④ (2) Soil profile



Photo No.57 Point (5)(1) Flat area




Photo No.58 Point (5) (2) Soil profile

## (8) Equipment et Laboratories des Analyses du Sol



Photo No.59 At the Entrance of Laboratory



Photo No.60 Soil Sample for Analysis



Photo No.61 Soil Preparation (Air Dry)



Photo No.62 Mechanical Analysis



Photo No.63 Extraction of Soil Solution




Photo No.64 Equipments of Atomic Absorption (behind) and Kjeldahl Analysis (front)



Photo No.65 Nitrogen Analysis



Photo No.66 Centrifuge



Photo No.67 Flame Photometer