

10.	DATE	DESCRIPTIONS	BY	APRO	
REVISIONS					

THE DETAILED DESIGN STUDY ON HO CHI MINH CIT WATER ENVIRONMENT IMPROVEMENT PROJECT IN THE SOCIALIST REPUBLIC OF VIET NAM

BEN ME COC (2) AREA

CROSS SECTION SURVEY OF SEWER ROUTE (1) BM2 - N1 (0+00 ~ 0+250)

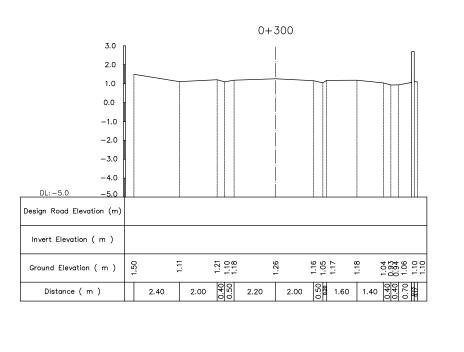
SCALE = 1:100

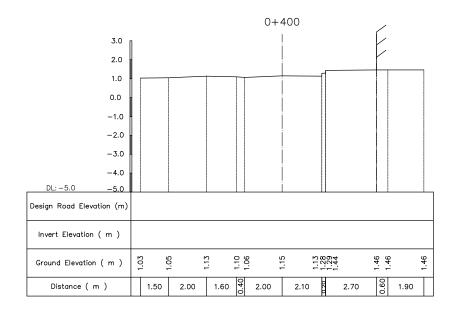
JAPAN INTERNATIONAL COOPERATION AGENCY (JICA)

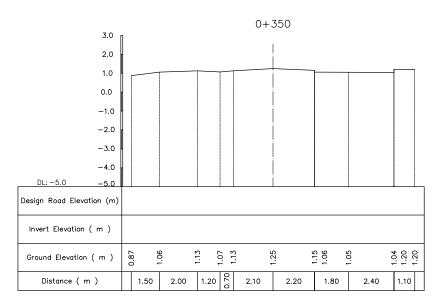


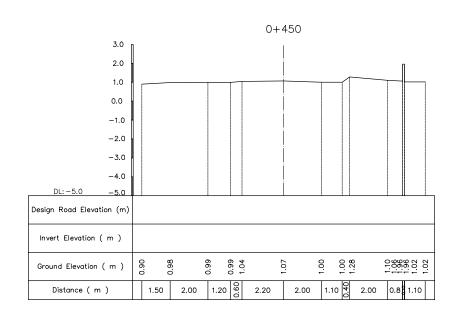
PACIFIC CONSULTANTS INTERNATIONAL

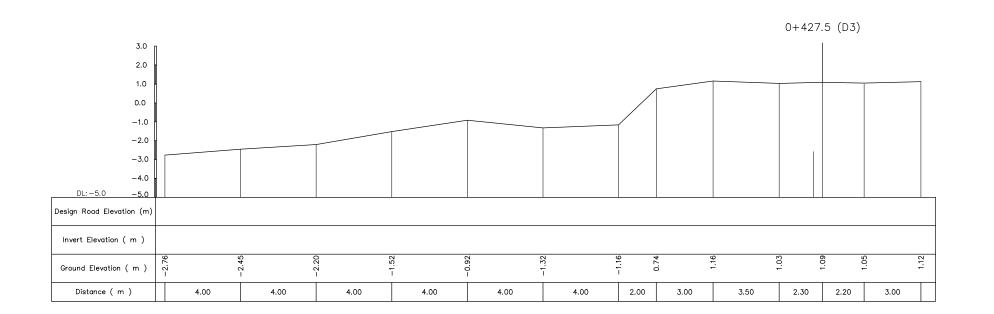
DESIGNED CHECKED DATE: DWG. No.

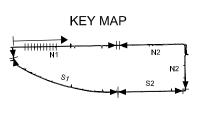












NO.	DATE	DESCRIPTIONS	BY	APRO		
	REVISIONS					

THE DETAILED DESIGN STUDY ON HO CHI MINH CIT WATER ENVIRONMENT IMPROVEMENT PROJECT IN THE SOCIALIST REPUBLIC OF VIET NAM

BEN ME COC (2) AREA

CROSS SECTION SURVEY OF SEWER ROUTE (2)

BM2 - N1 (0+300 ~ 0+450)

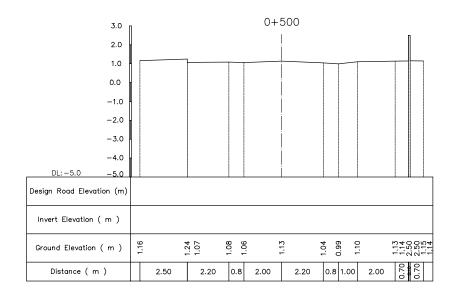
JAPAN INTERNATIONAL COOPERATION AGENCY (JICA)

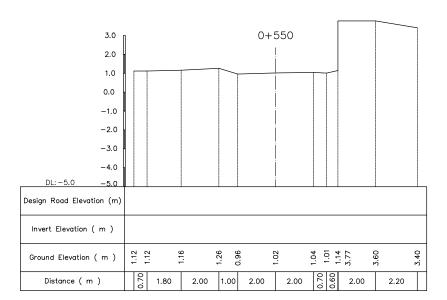


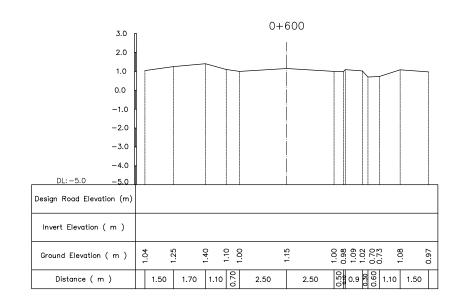
SCALE = 1:100

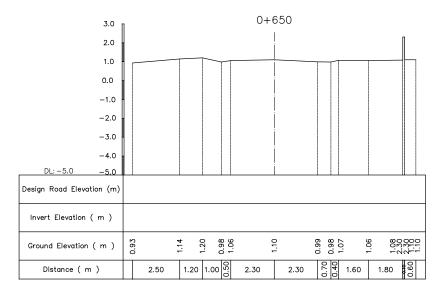
PACIFIC CONSULTANTS INTERNATIONAL

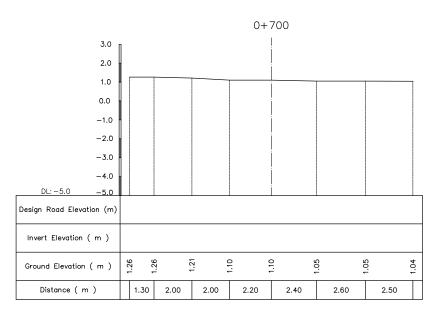
DESIGNED		CHECKED
DATE :	DWG	6. No.

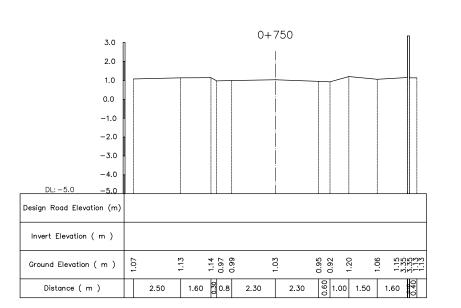


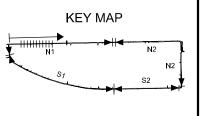












NO.	DATE	DESCRIPTIONS	BY	APRO		
	REVISIONS					

THE DETAILED DESIGN STUDY ON HO CHI MINH CIT WATER ENVIRONMENT IMPROVEMENT PROJECT IN THE SOCIALIST REPUBLIC OF VIET NAM

BEN ME COC (2) AREA

CROSS SECTION SURVEY OF SEWER ROUTE (3)

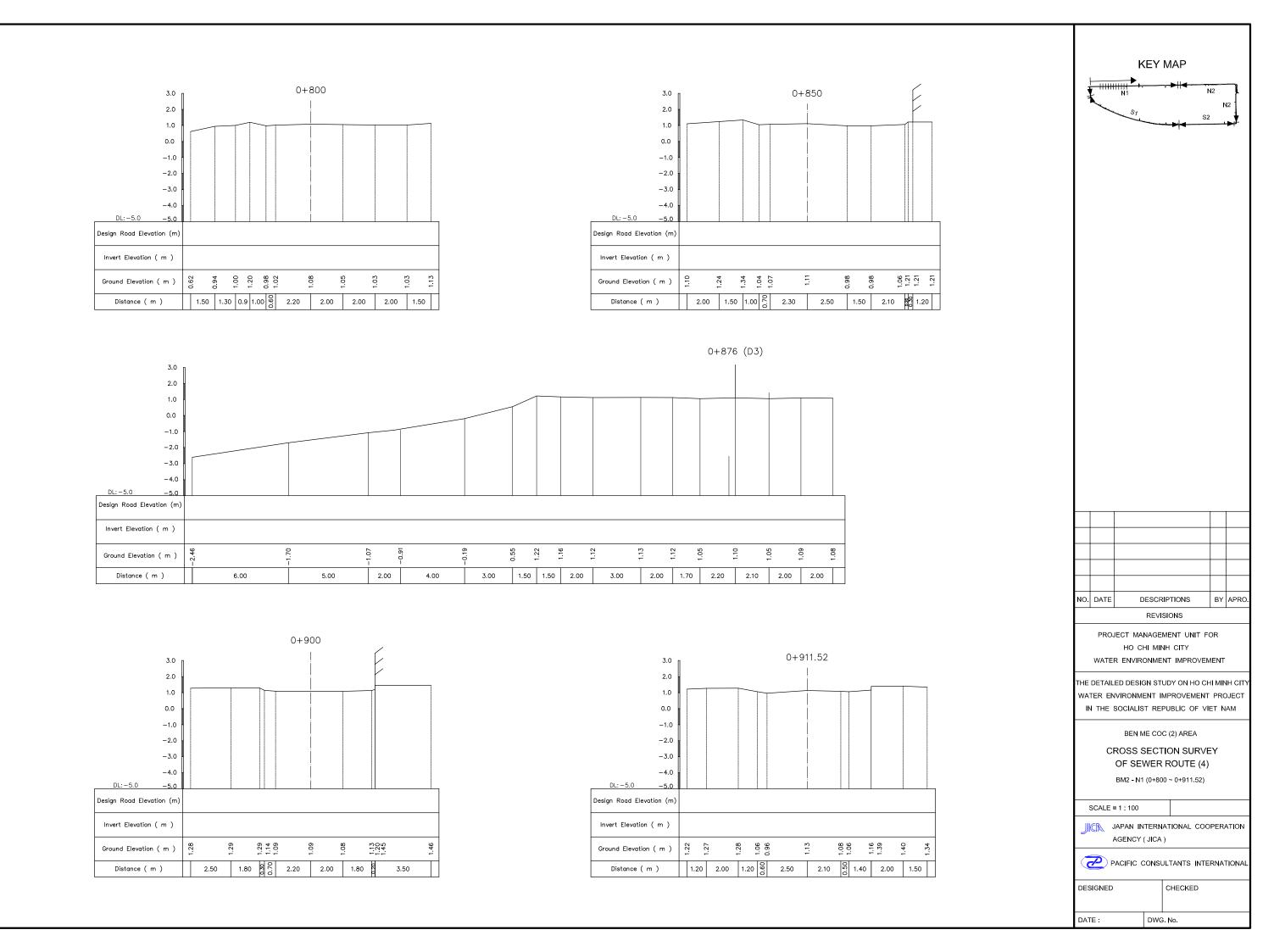
BM2 - N1 (0+500 ~ 0+750)

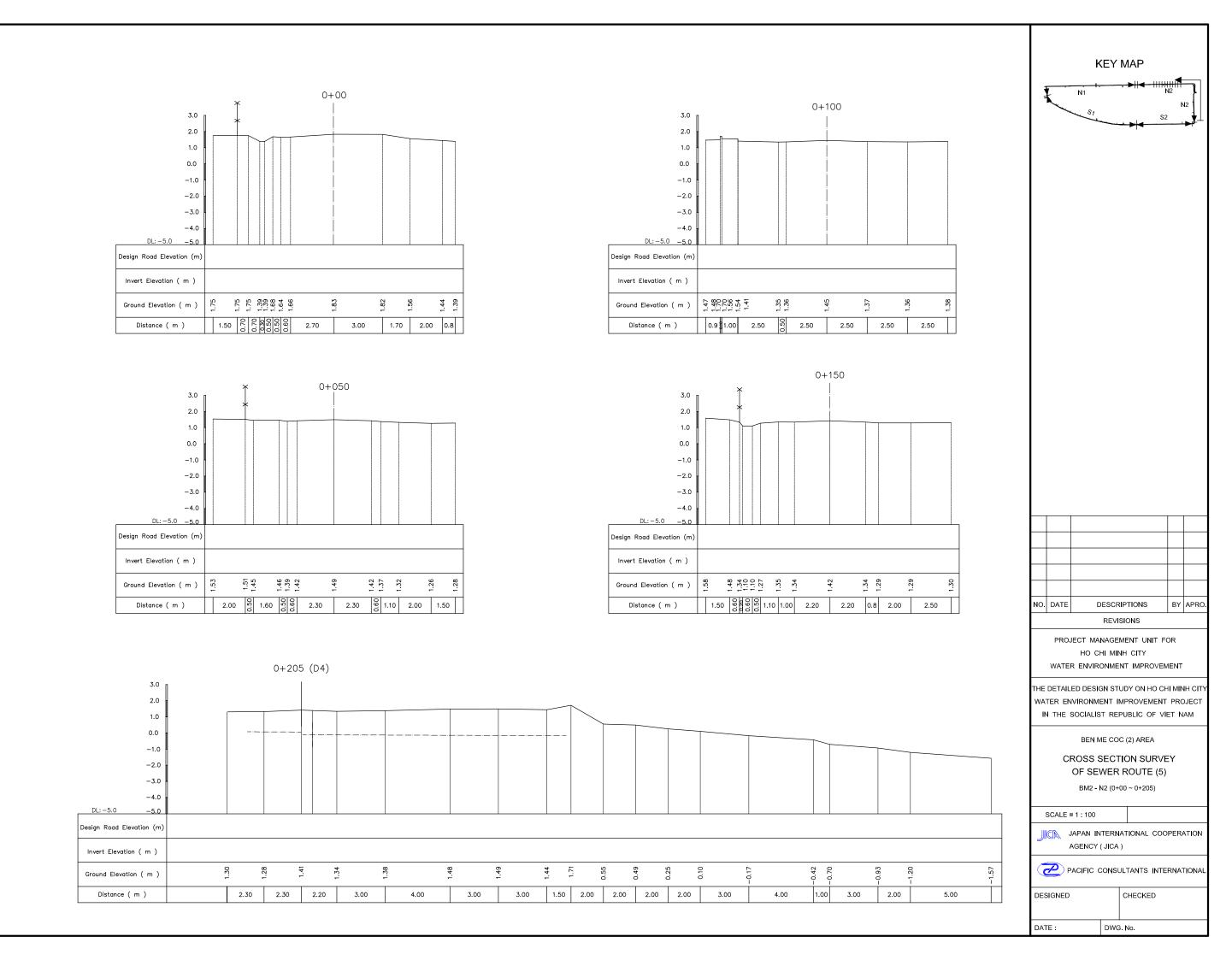
SCALE = 1:100

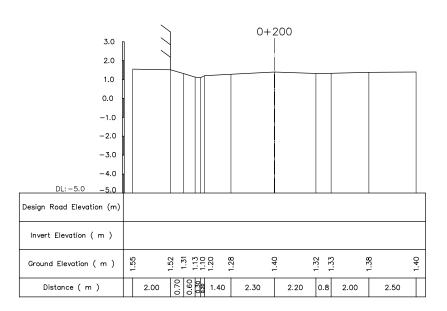
JAPAN INTERNATIONAL COOPERATION AGENCY (JICA)

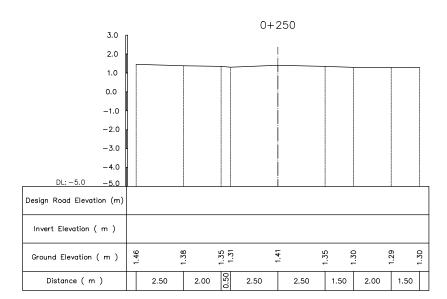


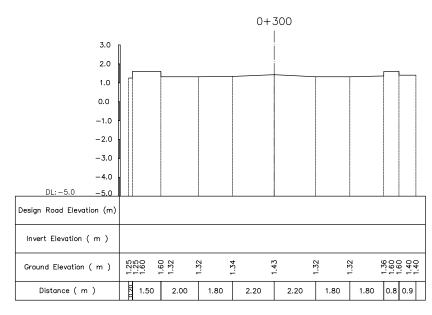
DESIGNED	CHECKED	
DATE .	DWC	N. N

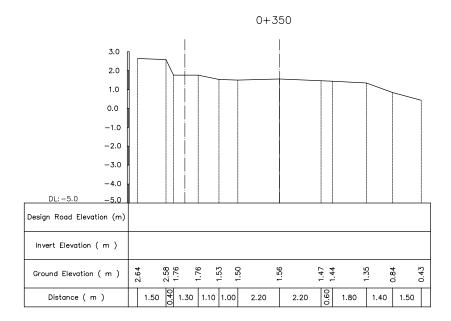


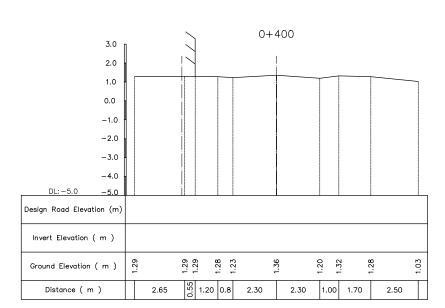


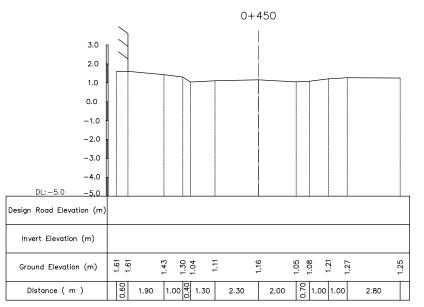


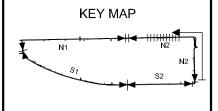


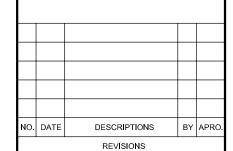












THE DETAILED DESIGN STUDY ON HO CHI MINH CIT
WATER ENVIRONMENT IMPROVEMENT PROJECT
IN THE SOCIALIST REPUBLIC OF VIET NAM

BEN ME COC (2) AREA

CROSS SECTION SURVEY OF SEWER ROUTE (6)

BM2 - N2 (0+200 ~ 0+450)

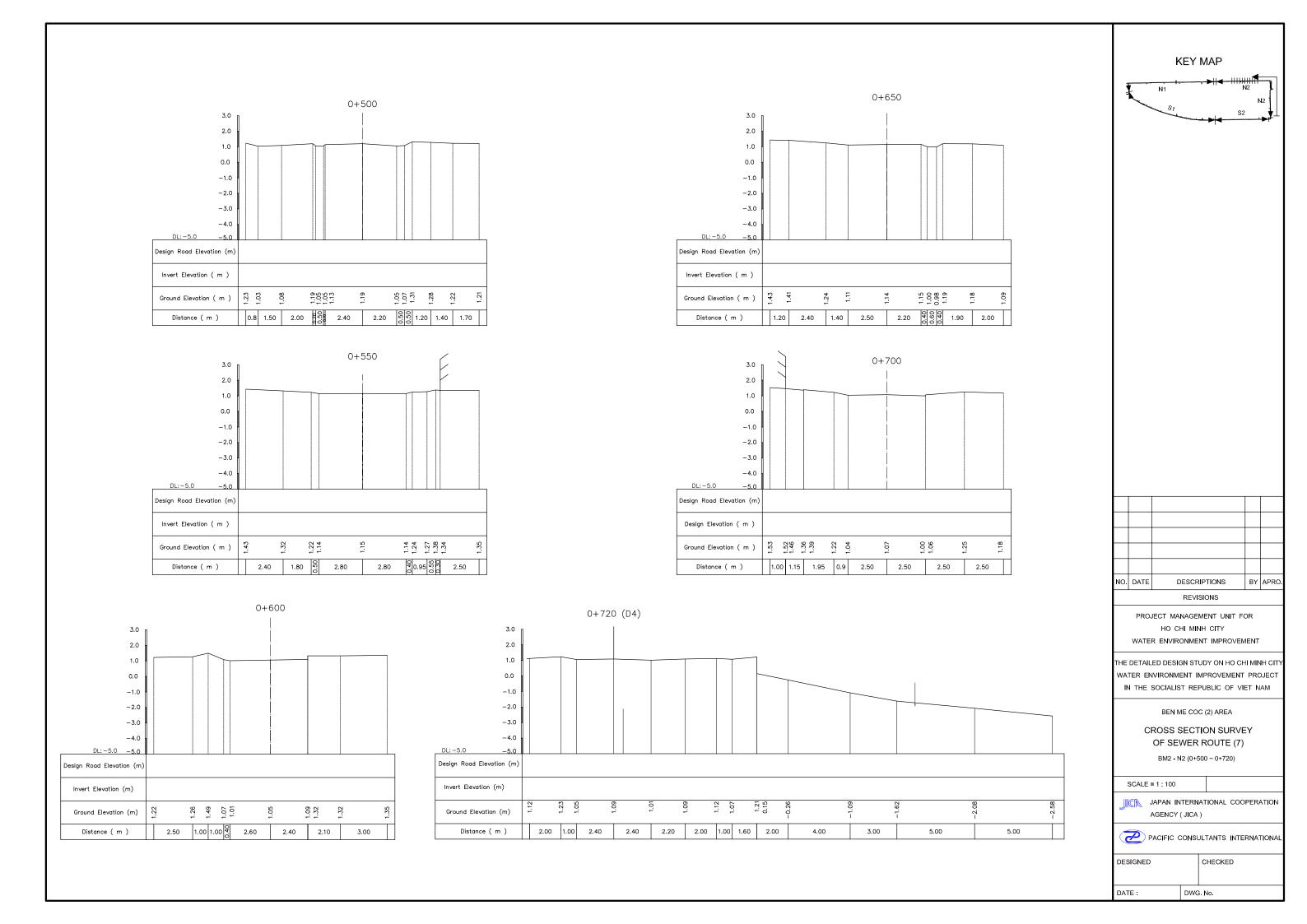
SCALE = 1:100

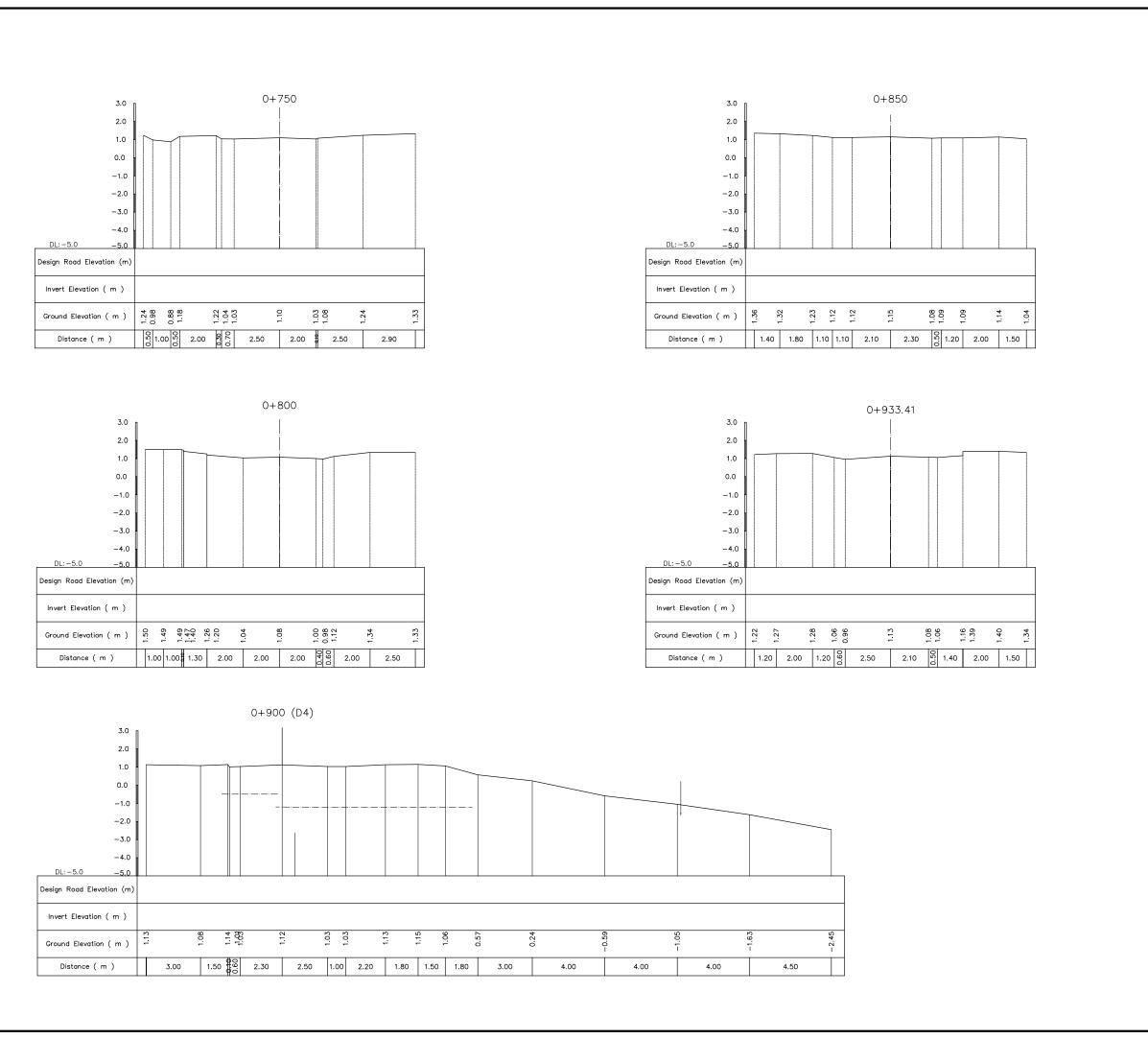
JAPAN INTERNATIONAL COOPERATION
AGENCY (JICA)

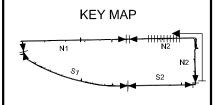


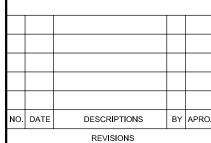
DESIGNED CHECKED

DATE: DWG. No.









THE DETAILED DESIGN STUDY ON HO CHI MINH CIT WATER ENVIRONMENT IMPROVEMENT PROJECT IN THE SOCIALIST REPUBLIC OF VIET NAM

BEN ME COC (2) AREA

CROSS SECTION SURVEY OF SEWER ROUTE (8)

BM2 - N2 (0+750 ~ 0+933.41)

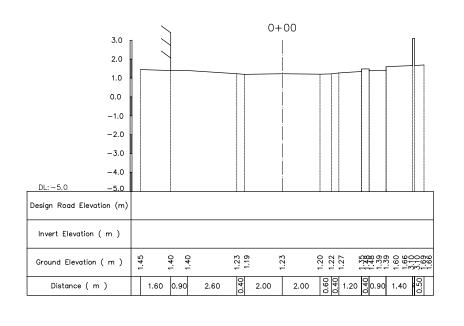
SCALE = 1:100

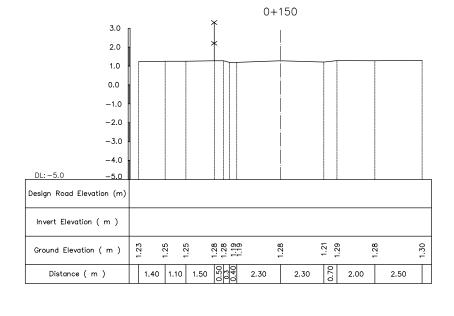
JAPAN INTERNATIONAL COOPERATION AGENCY (JICA)

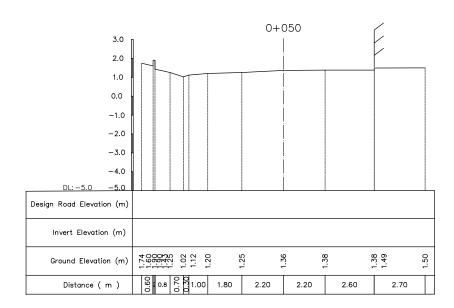


DESIGNED CHECKED

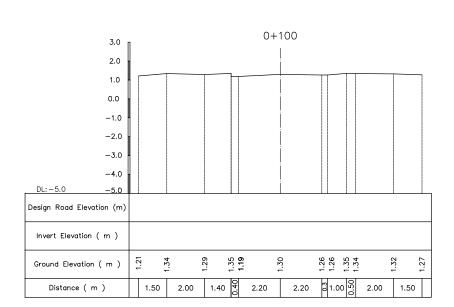
DATE: DWG. No.

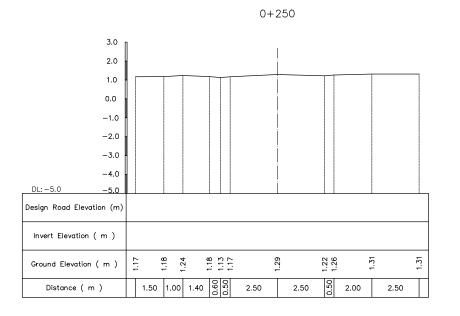







7.0	Υ 0+200
3.0 2.0	*
1.0	
0.0	
-1.0	
-2.0	
-3.0	
-4.0 DL: -5.0 -5.0	
Design Road Elevation (m)	
Invert Elevation (m)	
Ground Elevation (m)	1.10 1.10 1.10 1.23 1.23 1.27 1.20 1.26 1.29
Distance (m)	1.00 2.80 1.60 2.00 2.00 8 1.30 2.00 1.50

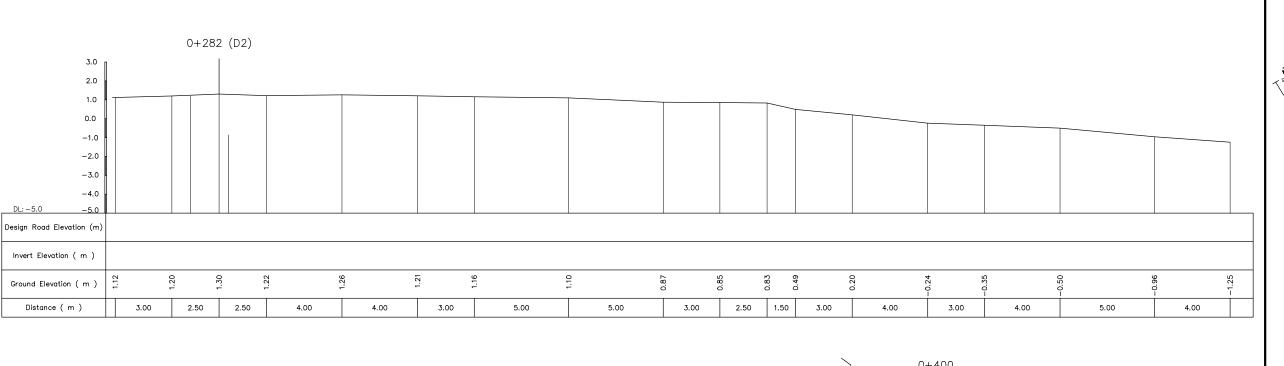


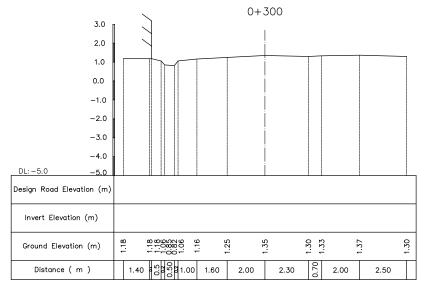


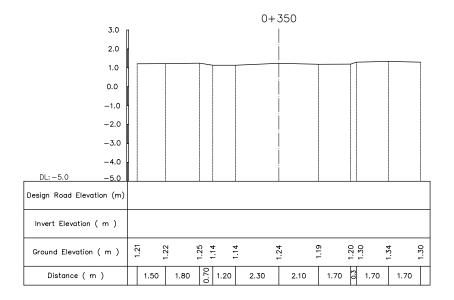


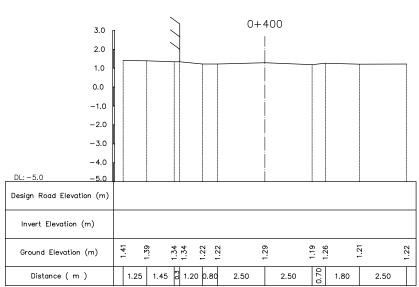
DATE:

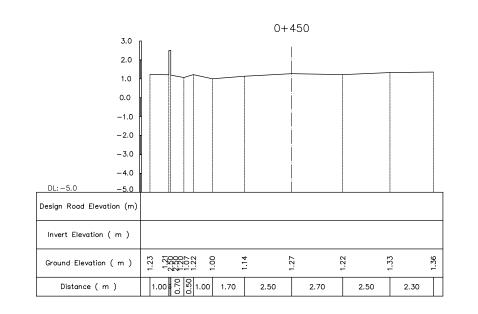
DWG. No.

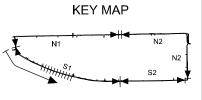












NO.	DATE	DESCRIPTIONS	BY	APRO		
	REVISIONS					

THE DETAILED DESIGN STUDY ON HO CHI MINH CITY
WATER ENVIRONMENT IMPROVEMENT PROJECT
IN THE SOCIALIST REPUBLIC OF VIET NAM

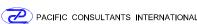
BEN ME COC (2) AREA

CROSS SECTION SURVEY OF SEWER ROUTE (10)


BM2 S-1

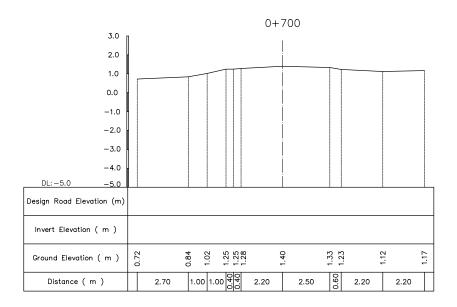
SCALE = 1:100

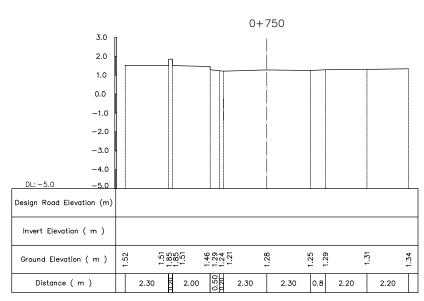
JAPAN INTERNATIONAL COOPERATION AGENCY (JICA)

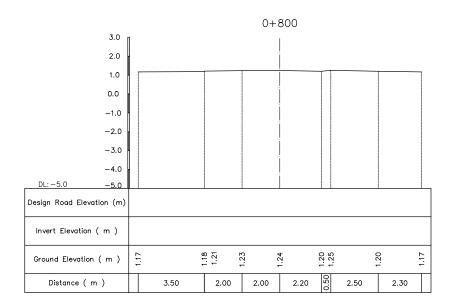


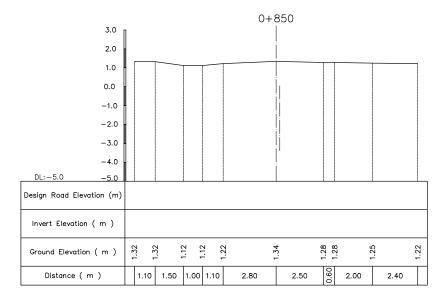
DESIGNED		CHECKED
DATE :	DWG	G. No.

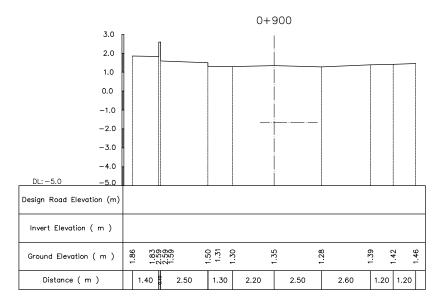


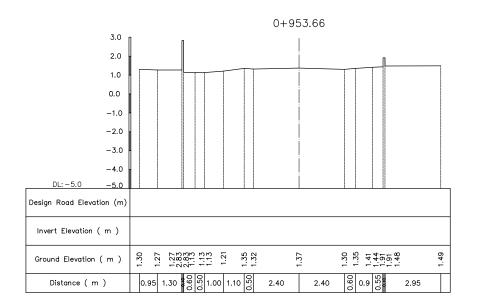









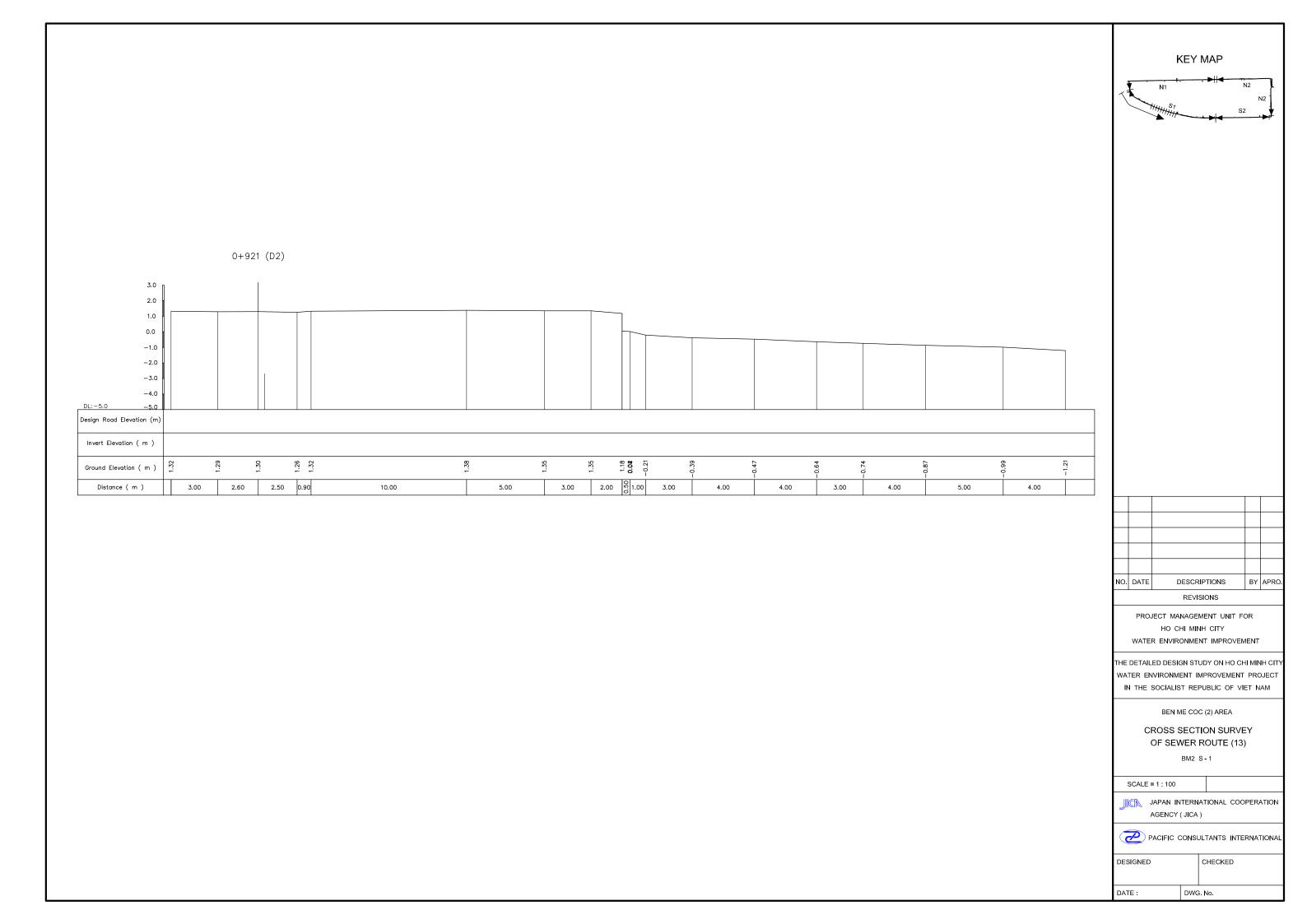


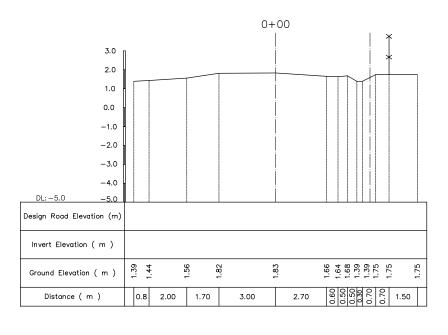


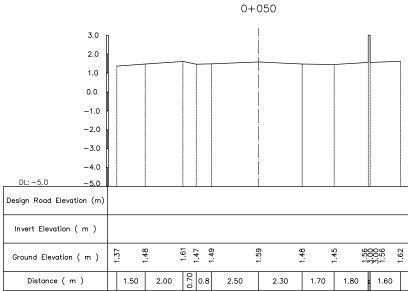


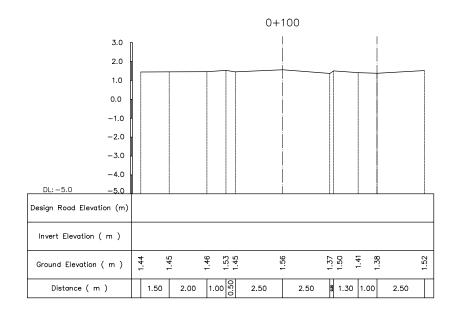
DATE:

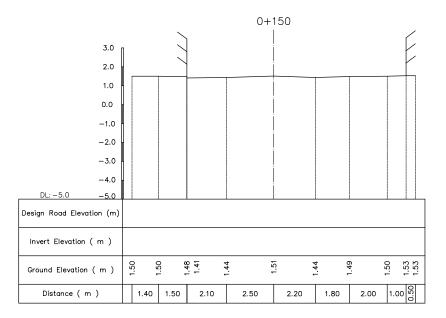
DWG. No.

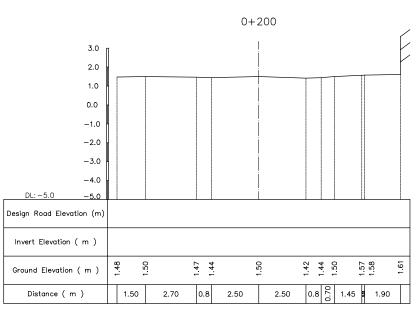


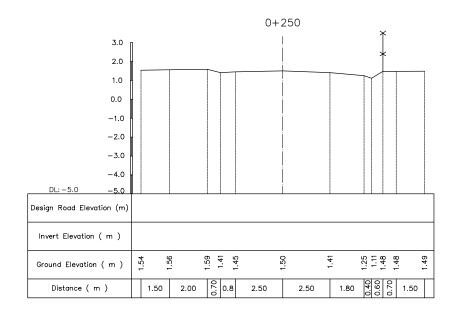


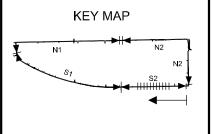


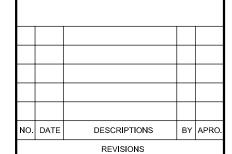












THE DETAILED DESIGN STUDY ON HO CHI MINH CIT
WATER ENVIRONMENT IMPROVEMENT PROJECT
IN THE SOCIALIST REPUBLIC OF VIET NAM

BEN ME COC (2) AREA

CROSS SECTION SURVEY
OF SEWER ROUTE (14)

BM2 S-2

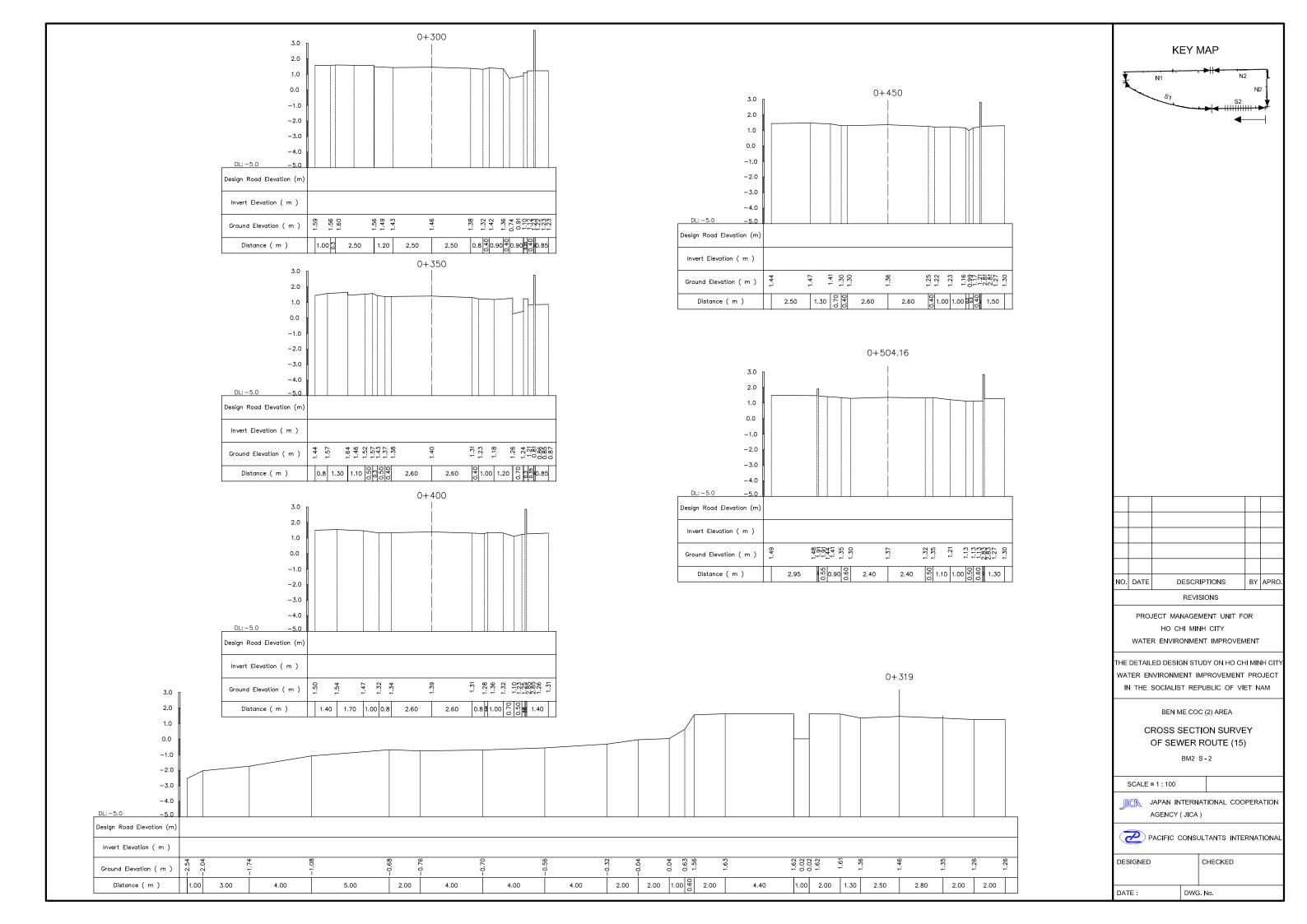
SCALE = 1:100

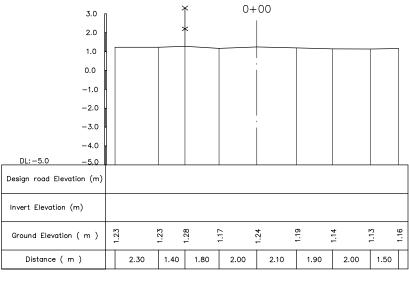
JAPAN INTERNATIONAL COOPERATION AGENCY (JICA)

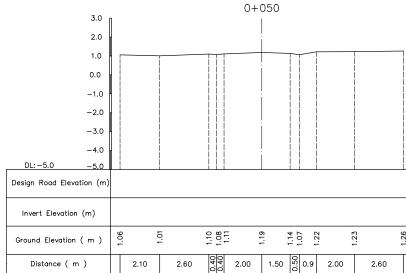


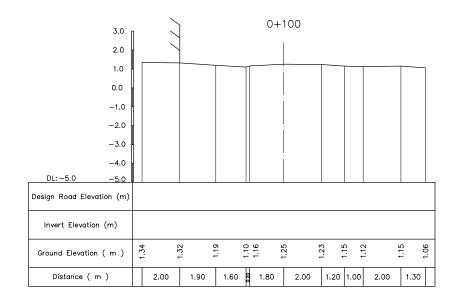
DESIGNED CHECKED

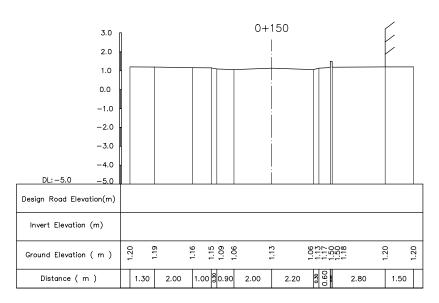
DATE: DWG. No.

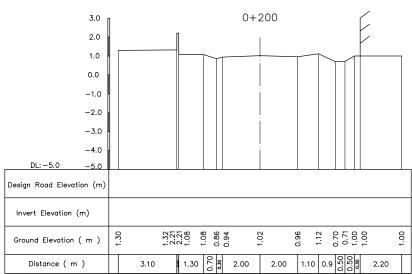


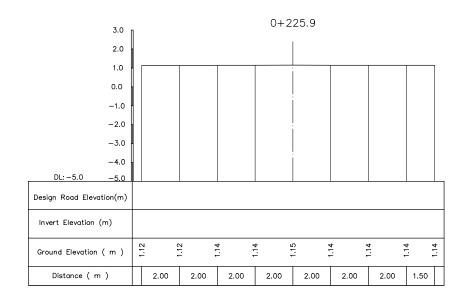















NO.	DATE	DESCRIPTIONS	ВҮ	APRO.
DEVISIONS				

THE DETAILED DESIGN STUDY ON HO CHI MINH CIT WATER ENVIRONMENT IMPROVEMENT PROJECT IN THE SOCIALIST REPUBLIC OF VIET NAM

BEN ME COC (2) AREA

CROSS SECTION SURVEY OF SEWER ROUTE (16)

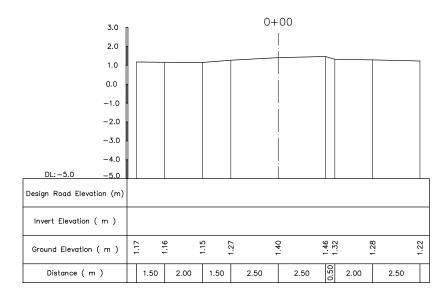
BM2 N - 1.2

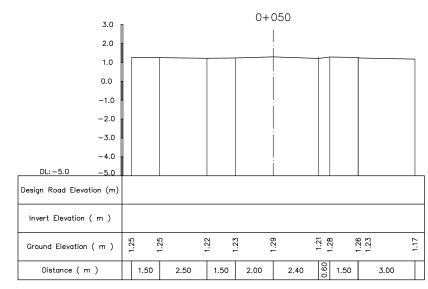
SCALE = 1:100

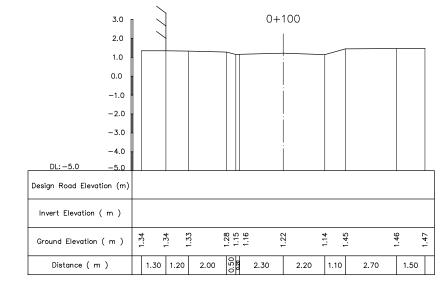
JAPAN INTERNATIONAL COOPERATION AGENCY (JICA)

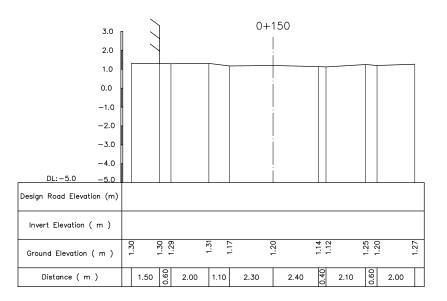


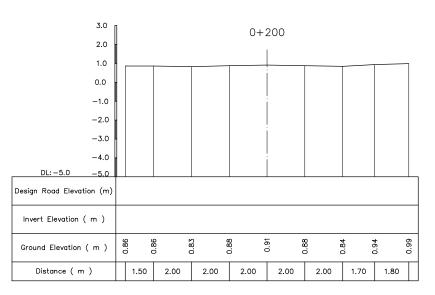
DESIGNED CHECKED DATE: DWG. No.

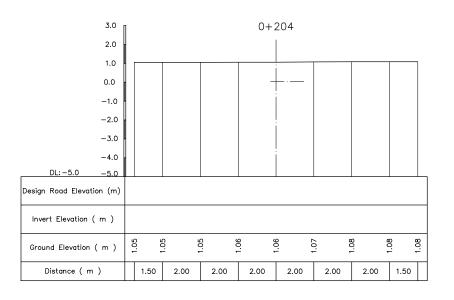




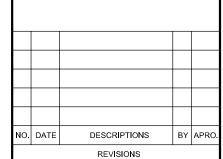












THE DETAILED DESIGN STUDY ON HO CHI MINH CIT WATER ENVIRONMENT IMPROVEMENT PROJECT IN THE SOCIALIST REPUBLIC OF VIET NAM

BEN ME COC (2) AREA

CROSS SECTION SURVEY OF SEWER ROUTE (17)

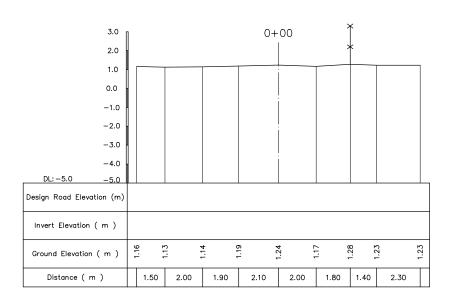
BM2 N - 1.4

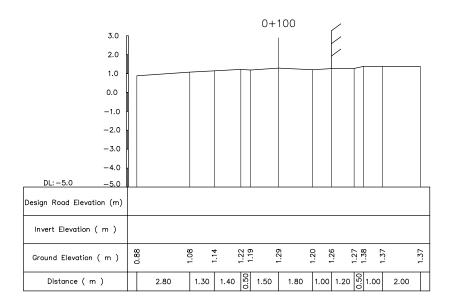
SCALE = 1:100

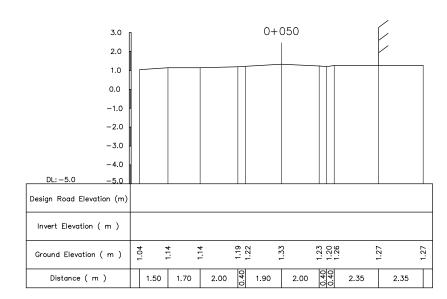
JAPAN INTERNATIONAL COOPERATION AGENCY (JICA)

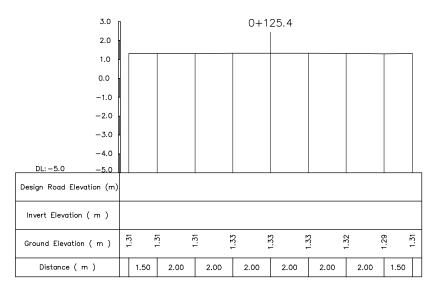



DESIGNED CHECKED DATE: DWG. No.

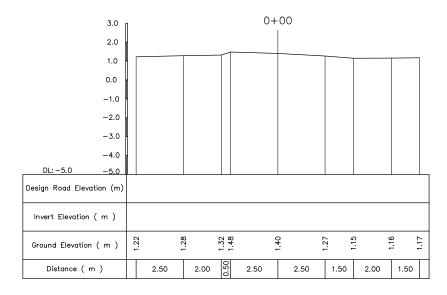


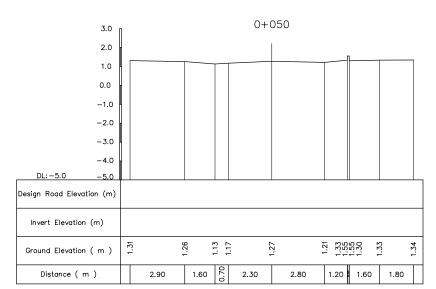


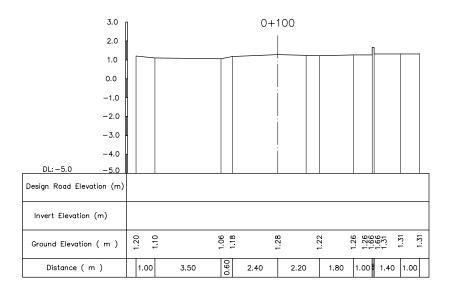


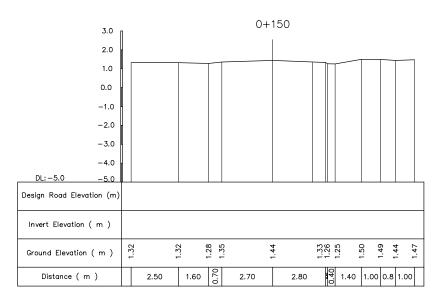


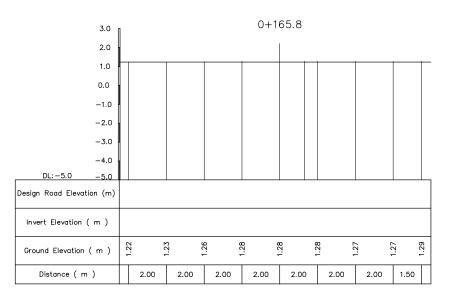


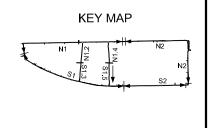












NO.	DATE	DESCRIPTIONS	BY	APRO.

REVISIONS

PROJECT MANAGEMENT UNIT FOR HO CHI MINH CITY WATER ENVIRONMENT IMPROVEMENT

THE DETAILED DESIGN STUDY ON HO CHI MINH CITY WATER ENVIRONMENT IMPROVEMENT PROJECT IN THE SOCIALIST REPUBLIC OF VIET NAM

BEN ME COC (2) AREA

CROSS SECTION SURVEY OF SEWER ROUTE (19)

BM2 S-1.5

SCALE = 1:100

JAPAN INTERNATIONAL COOPERATION AGENCY (JICA)



DESIGNED		CHECKED
DATE: DWG		S. No.