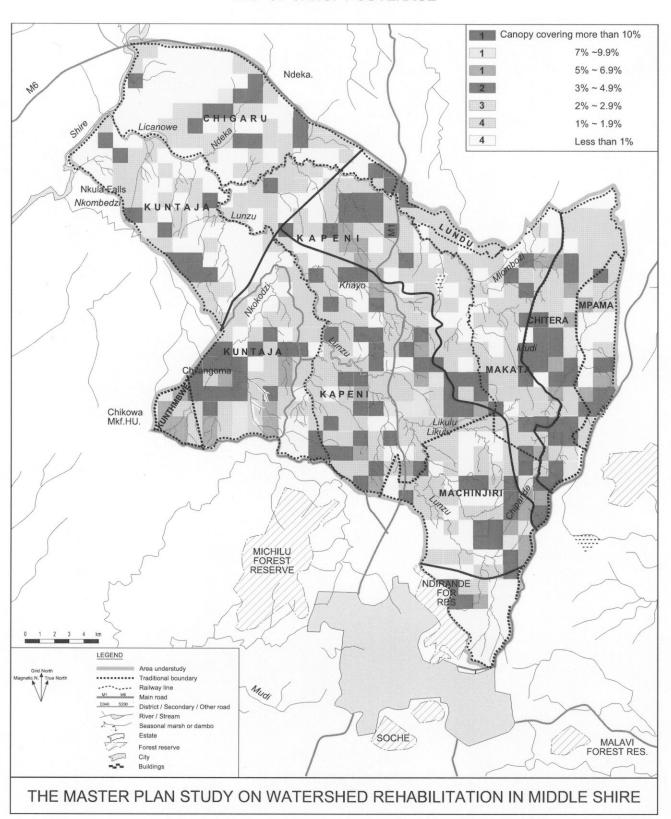
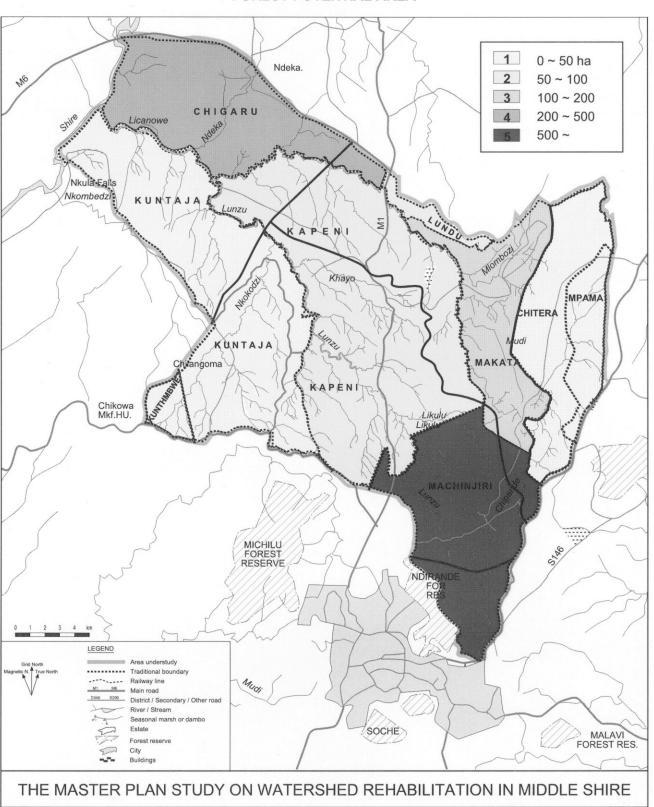
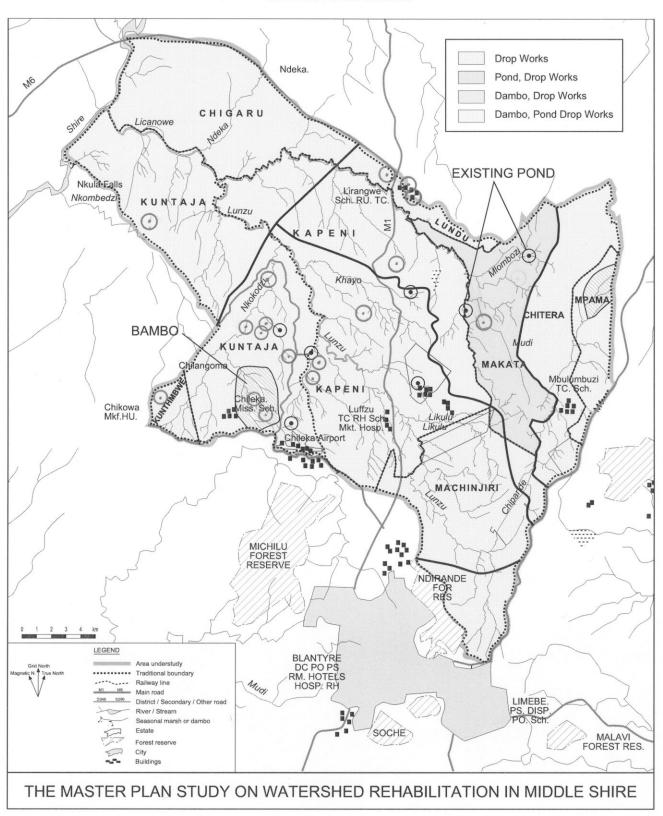
MAP OF CANOPY COVERAGE

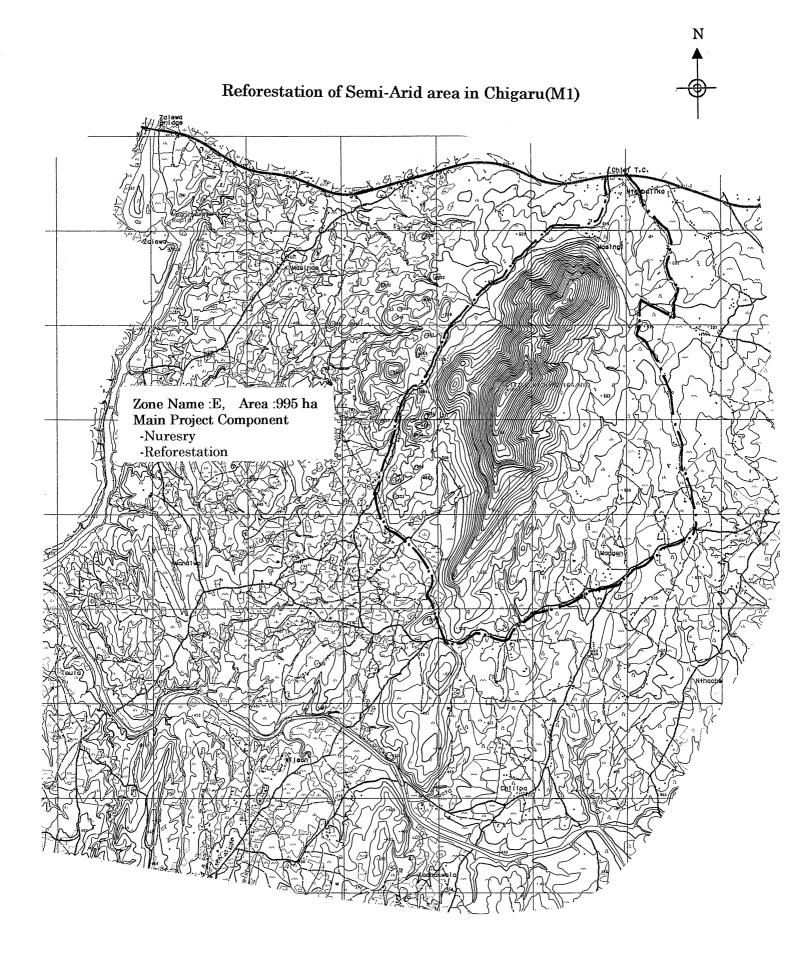


FOREST POTENTIAL AREA



WATER RESOURCES





Candidate Proposed Model Area of M1