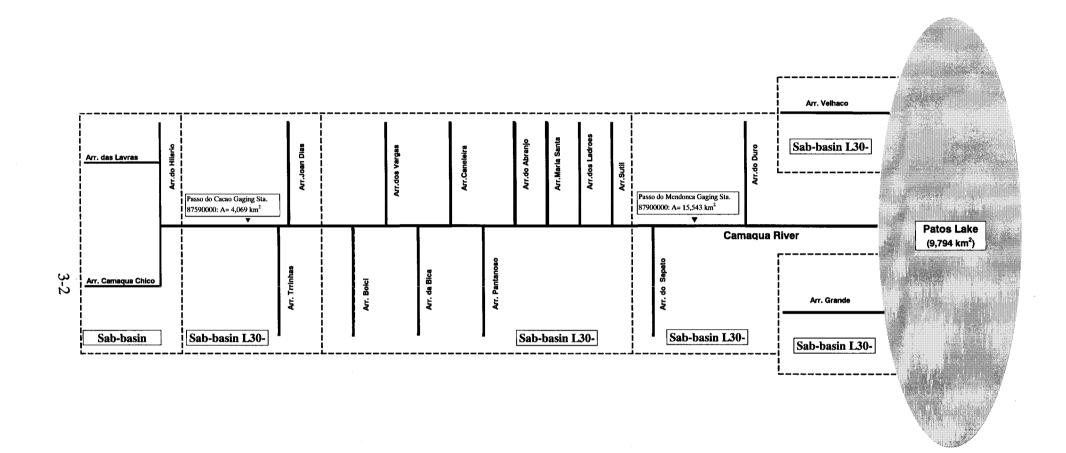
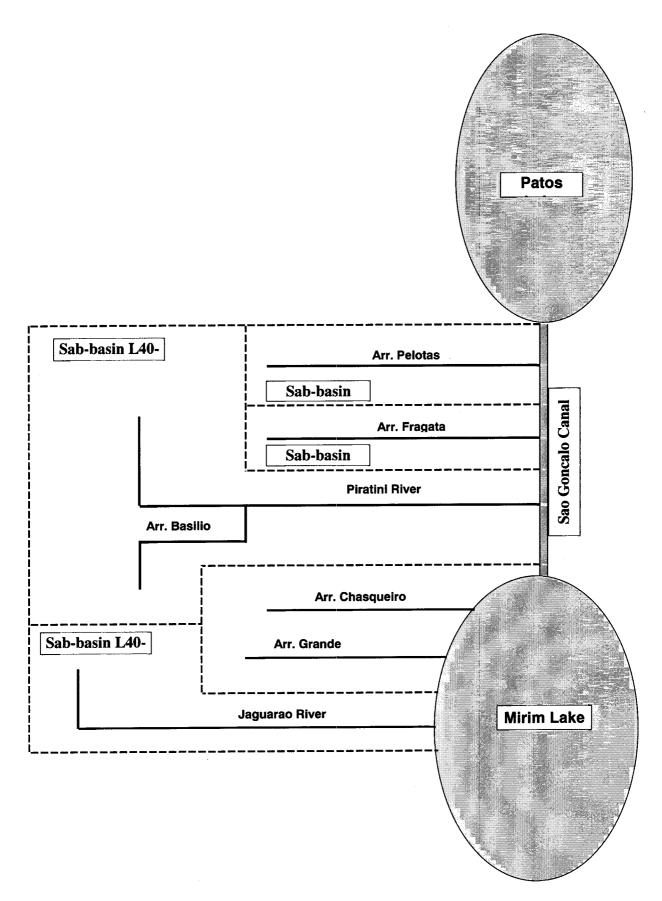
Annex RIV

RIV-F-1 River System

- 1. River System Model in Patos Lake Basin
- 2. River System Model in Mirim Lake Basin
- 3. Longitudinal Profile of Camaqua River
- 4. Cross Section of Camaqua River
- 5. Longitudinal Profile of Piratini River

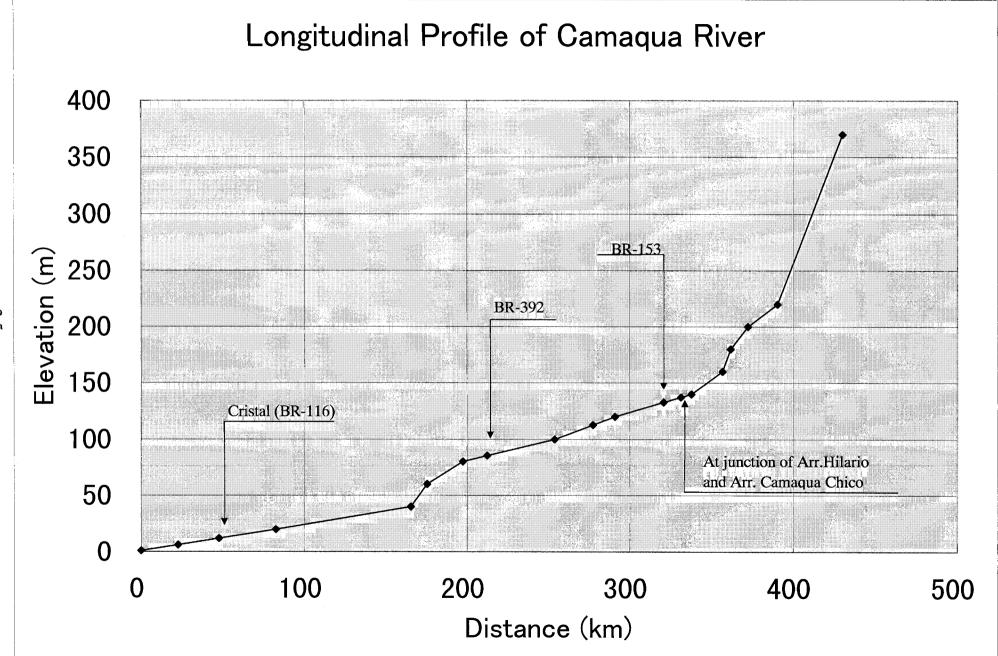


1. River System Model in the Camaqua Basin (L-30)



2. River System Model in the Mirim-Sao Goncalo Basin (L-40)

3. Longitudinal Profile of Camaqua River



3-5