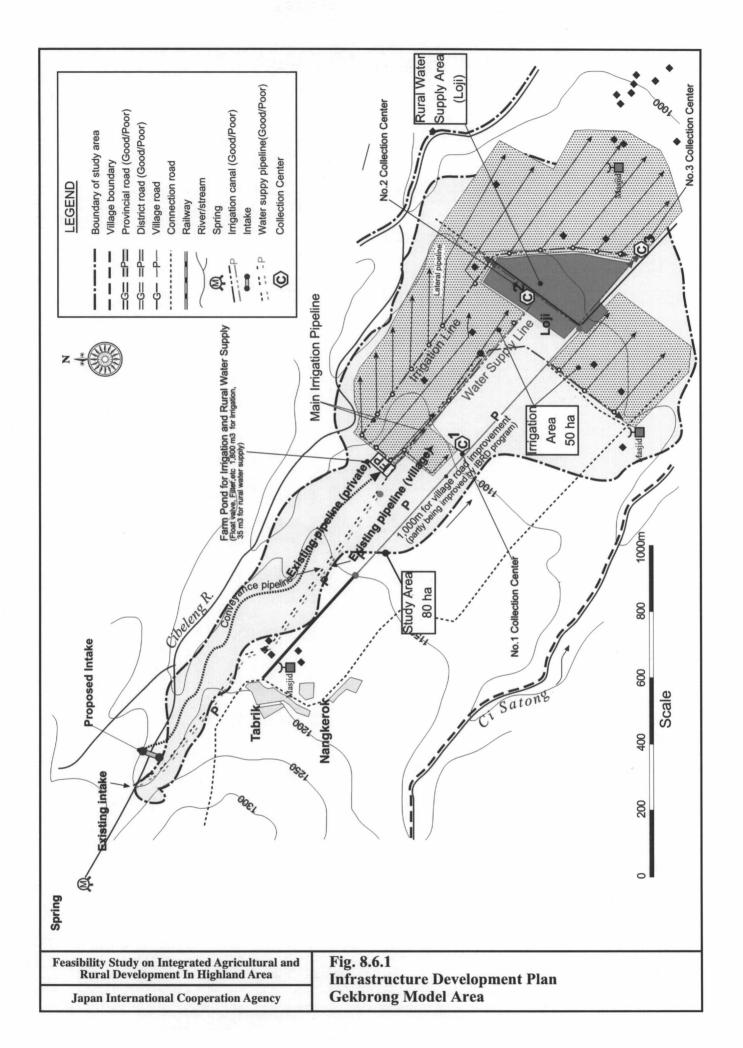


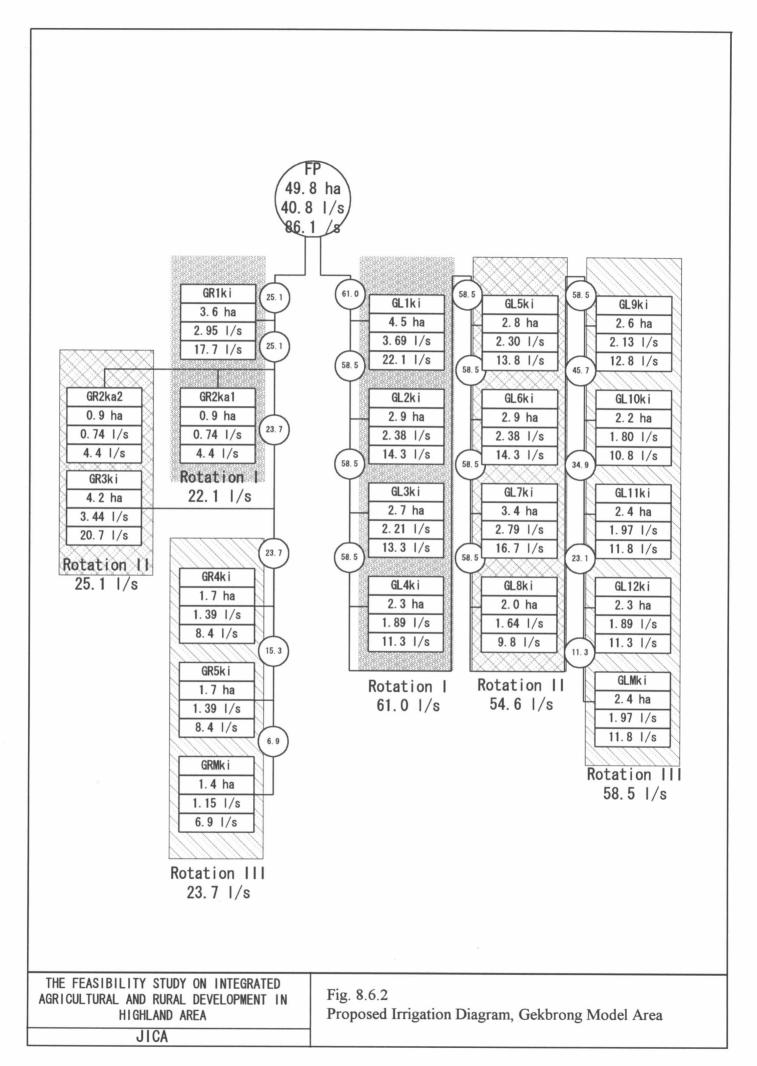
THE FEASIBILITY STUDY ON THE INTEGRATED AGRICULTURAL AND RURAL DEVELOPMENT IN HIGHLAND AREA IN THE REPUBLIC OF INDONESIA

Japan International Cooperation Agency

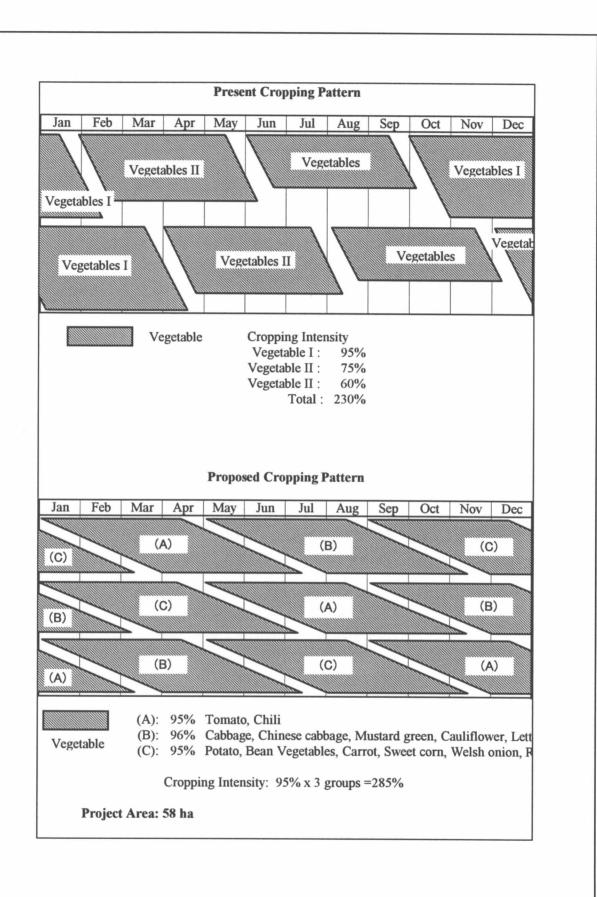
Fig. 8.1.1

Cropping Pattern of Gekbrong Model Area





F-29



THE FEASIBILITY STUDY ON THE INTEGRATED AGRICULTURAL AND RURAL DEVELOPMENT IN HIGHLAND AREA IN THE REPUBLIC OF INDONESIA

Japan International Cooperation Agency

Fig. 9.1.1

Cropping Pattern of Langensari Model Area