No. 52

JAPAN INTERNATIONAL COOPERATION AGENCY (JICA)

MINISTRY OF SUSTAINABLE DEVELOPMENT AND PLANNING DEPARTMENT OF SANTA CRUZ
REPUBLIC OF BOLIVIA

THE FEASIBILITY STUDY ON FLOOD CONTROL IN THE NORTHERN RURAL REGION OF SANTA CRUZ IN THE REPUBLIC OF BOLIVIA

EINAL REPORT

DRAWINGS



PACEFIC CONSULTANTS INTERNATIONAL, TOKYO

SSS

9.0" 1.8 9

JAPAN INTERNATIONAL COOPERATION AGENCY(JICA)

MINISTRY OF SUSTAINABLE DEVELOPMENT AND PLANNING DEPARTMENT OF SANTA CRUZ REPUBLIC OF BOLIVIA

THE FEASIBILITY STUDY ON FLOOD CONTROL IN THE NORTHERN RURAL REGION OF SANTA CRUZ IN THE REPUBLIC OF BOLIVIA

FINAL REPORT

DRAWINGS

JUNE 1999

PACIFIC CONSULTANTS INTERNATIONAL, TOKYO



不可以的一直,自己的一种一种"自己"也是这种的一种。这种**对**是是一种可能是对

TABLE OF CONTENTS

DATA BOOK

DATA BOOK A

SOIL INVESTIGATION

DATA BOOK B

RAINFALL DATA

DATA BOOK C

FICHA AMBIENTAL

DATA BOOK - DRAWING

DATA BOOK – DRAWING A TOPOGRPHIC SURVEY

DATA BOOK – DRAWING B

PRELIMINARY DESIGN


DATA BOOK - DRAWING A
TOPOGRAPHIC SURVEY

			1.2							
			······································							
	· · · · · · · · · · · · · · · · · · ·				<u> </u>					
			······································							
										
										
	· · · · · · · · · · · · · · · · · · ·					·				
•		· · · · · · · · · · · · · · · · · · ·								
								· Production		

							and the same of th			
						manage and a second				
			The second secon							
	The second secon	and the contract of the contra	H-1 - 1 - 1 - 1 - 1 - 1 - 1 - 1 - 1 - 1	San	gradust and					
				-	Zamantan 12		***************************************			
		 								
-									*	
		.		<u> </u>						
	Te .		<u> </u>			<u> </u>	lu .	L		
**						i	§ .		i i	
AMK			E .			1	1		i g	
	<u> </u>		*	•				ř	·	
TRIVER BED						Į.	Į.			
						<u> </u>	18	<u> </u>	•	
MLATED ICE	ŧ					į	i i		į	
OR No.		·	<u> </u>				<u> </u>	3		
	r- !		-	 -	-	4	[4	l- :	· fa	

LEFT BANK	
POCHT SANK	
LOWEST RIVER SED	

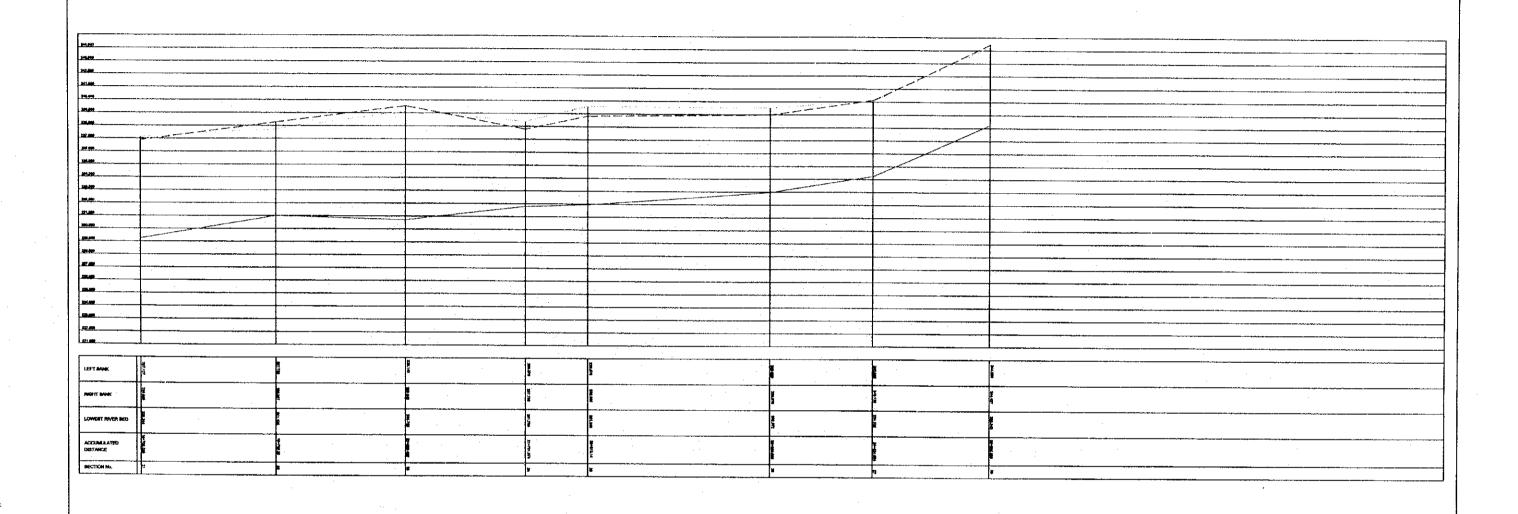
PACIFIC CONSULTANTS INTERNATIONAL (TOKYO))
· ·	



LEFT MANK	
FRIGHT BANK	
LOWEST RIVER NED	

PACIFIC CONSULTANTS INTERNATIONAL (TOKYO)	JAPAN INTERNATIONAL COOPERATION AGENCY (JICA) MINISTRY OF SUSTAINABLE DEVELOPMENT AND PLANNING				
	PREFECTURA OF SANTA CRUZ				
	REPUBLIC OF BOLIVIA				

No. 1



LEFT BANK	
ANOHIT DANK	
LOWEST HAVES SED	

PACIFIC CONSULTANTS INTERNATIONAL (TOKYO)


JAPAN INTERNATIONAL COOPERATION AGENCY (JICA)
MINISTRY OF SUSTAINABLE DEVELOPMENT AND PLANNING
PREFECTURA OF SANTA CRUZ
REPUBLIC OF BOLIVIA

SCALE
HORIZON = 1:10.000
VERTICAL = 1:100

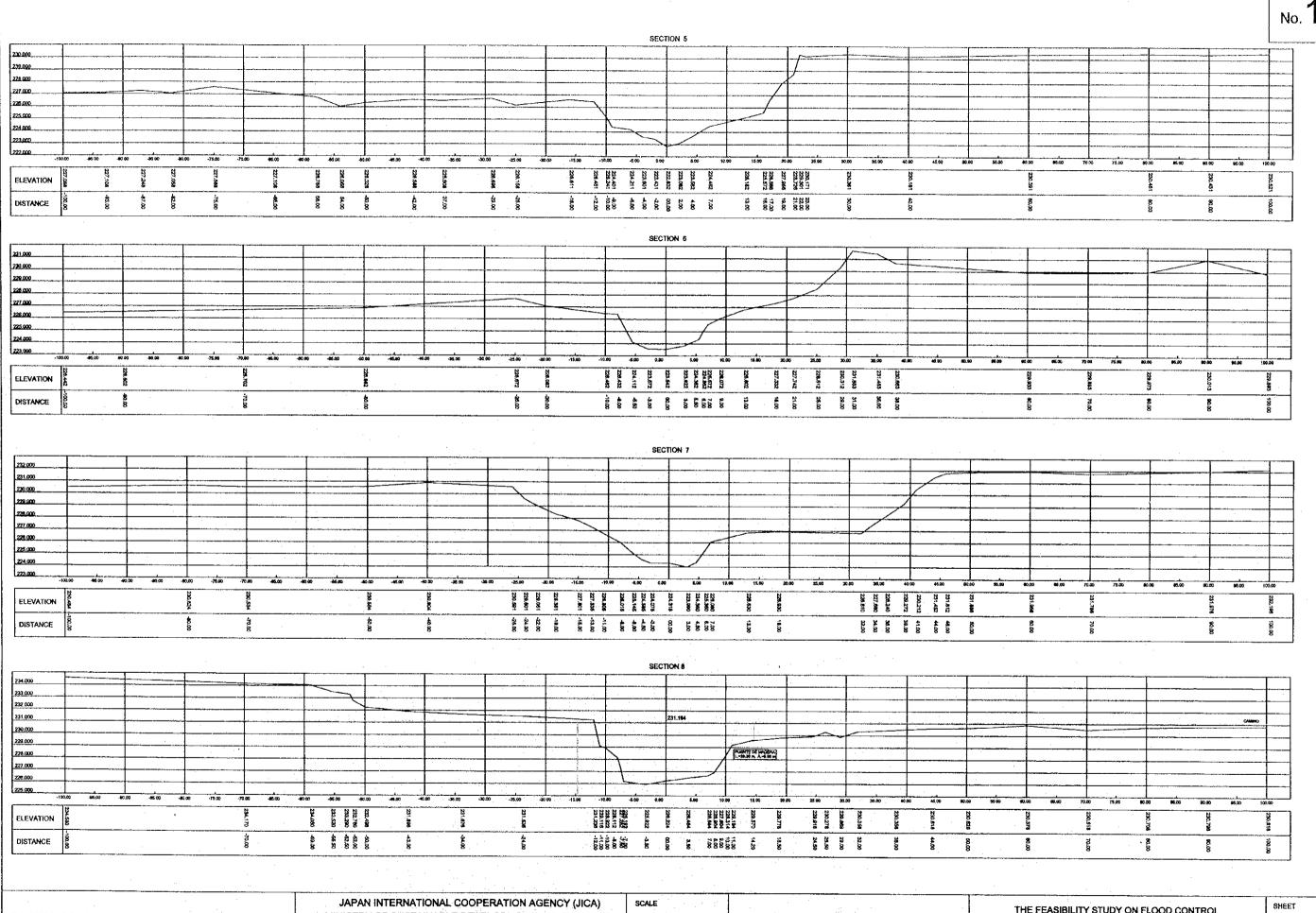
RIO CHANE LONGITUDINAL PROFILE THE FEASIBILITY STUDY ON FLOOD CONTROL IN THE NORTHERN RURAL REGION OF SANTA CRUZ THE REPUBLIC OF BOLIVIA $$A\!-\!3$$

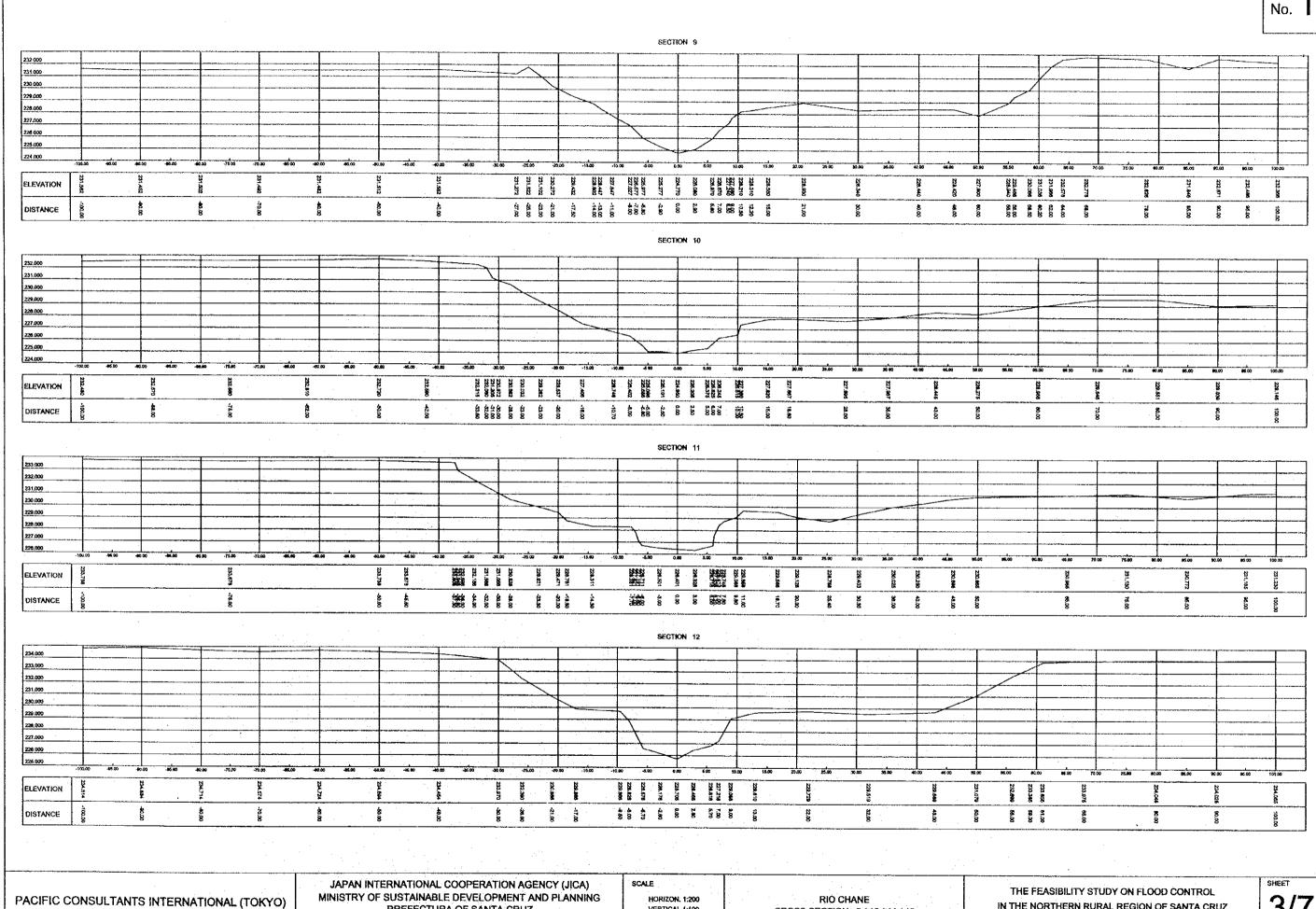
3/3












IN THE NORTHERN RURAL REGION OF SANTA CRUZ

A - 7

THE REPUBLIC OF BOLIVIA

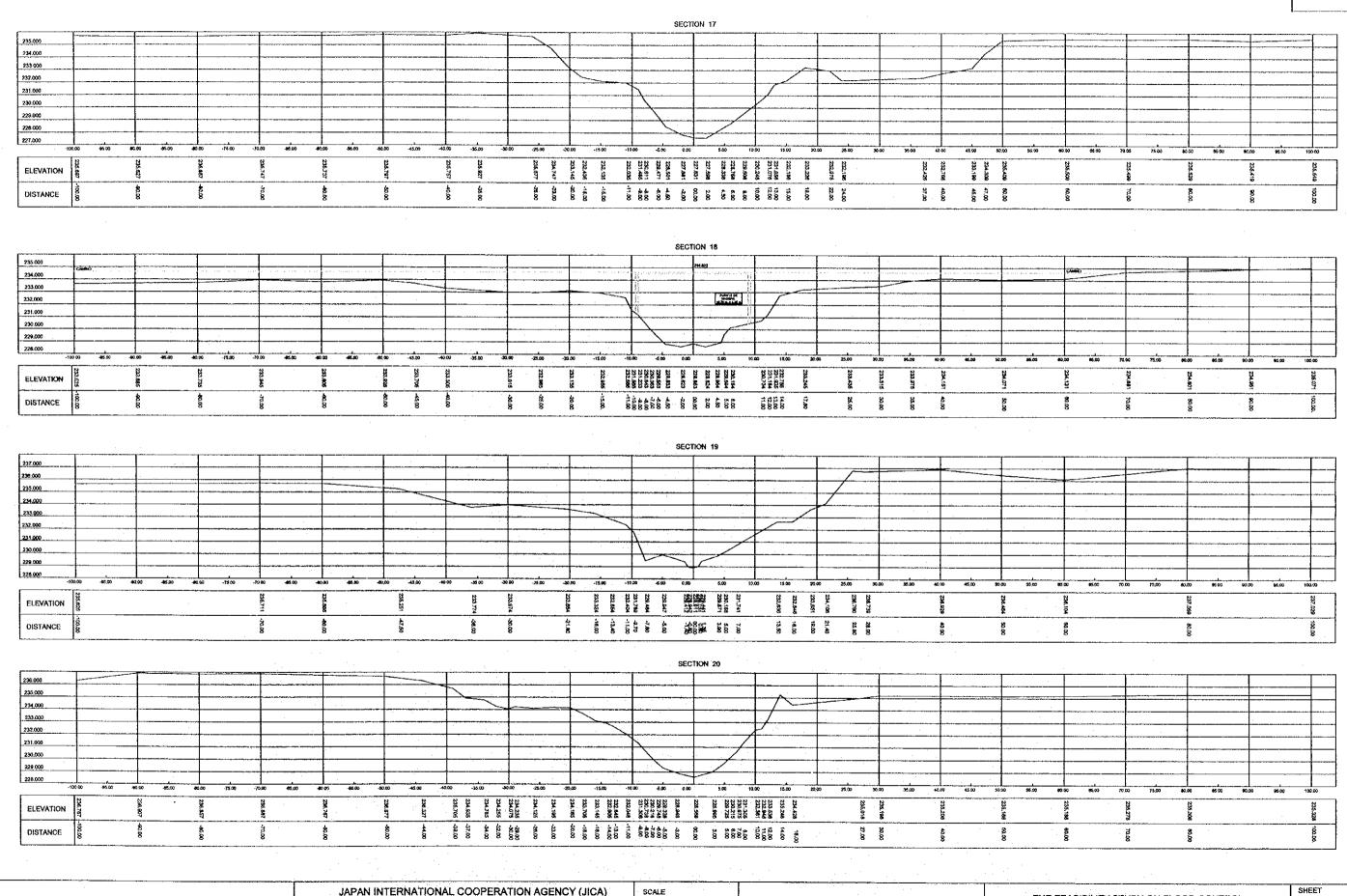
CROSS SECTION 13/14/15/16

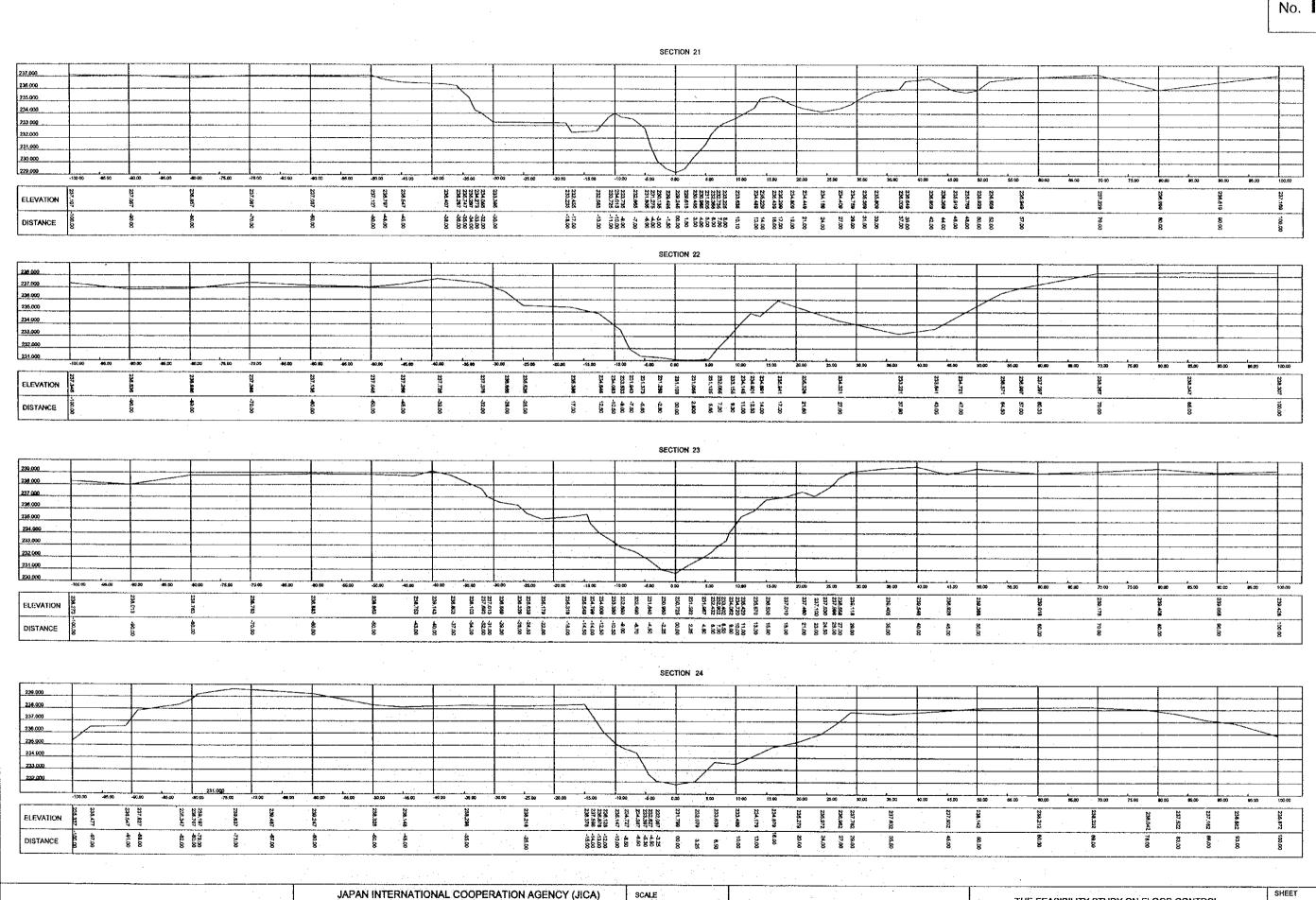


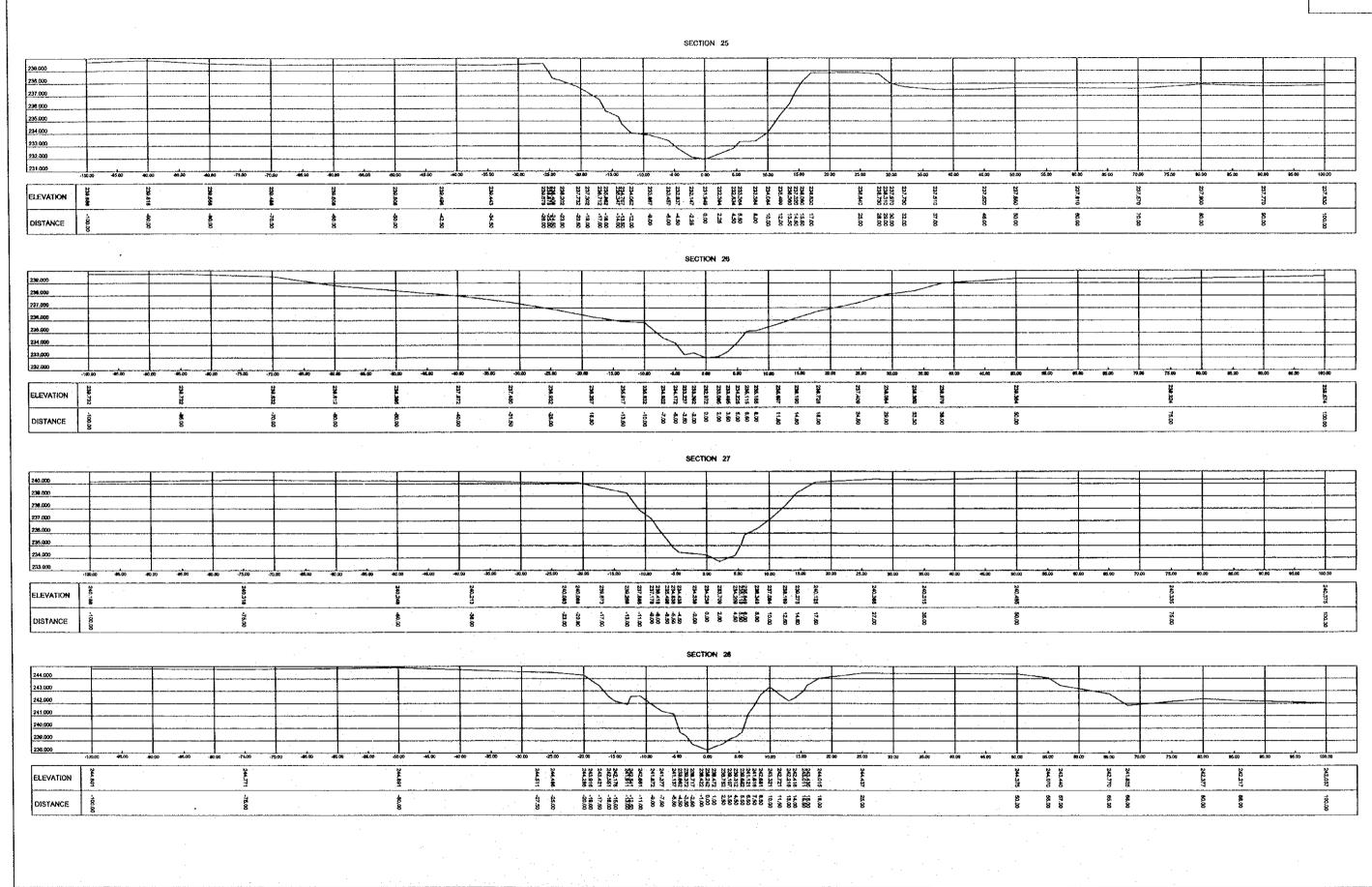
VERTICAL 1:100

PREFECTURA OF SANTA CRUZ

REPUBLIC OF BOLIVIA







PACIFIC CONSULTANTS INTERNATIONAL (TOKYO)

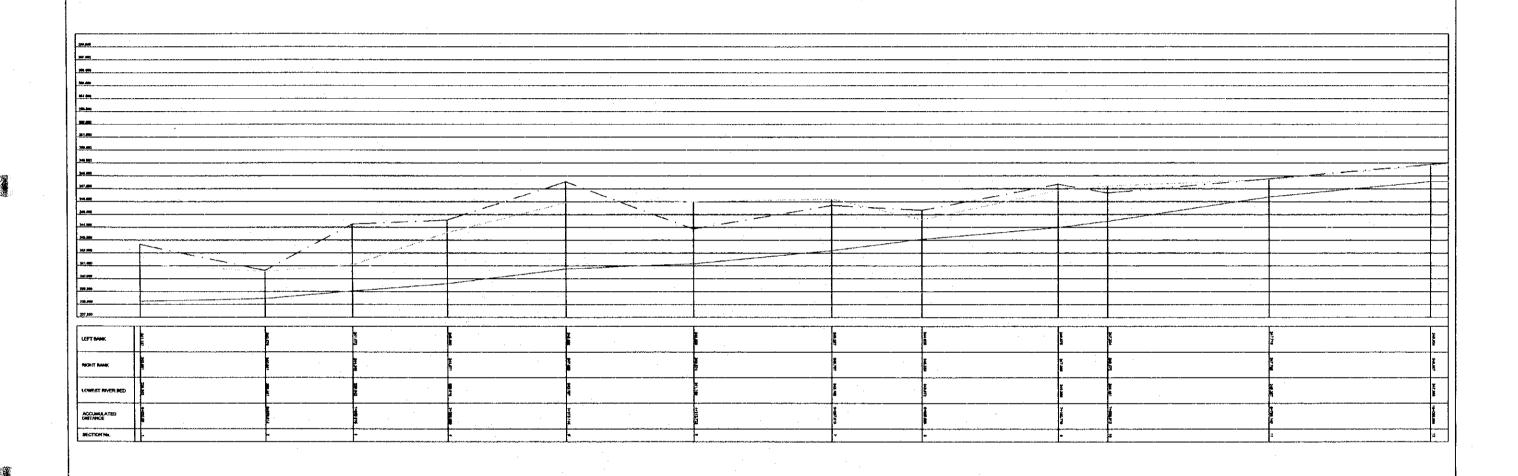
JAPAN INTERNATIONAL COOPERATION AGENCY (JICA)
MINISTRY OF SUSTAINABLE DEVELOPMENT AND PLANNING
PREFECTURA OF SANTA CRUZ
REPUBLIC OF BOLIVIA

SCALE
HORIZON, 1;200
VERTICAL 1;100

RIO CHANE CROSS SECTION 25 / 26 / 27 / 28 THE FEASIBILITY STUDY ON FLOOD CONTROL IN THE NORTHERN RURAL REGION OF SANTA CRUZ THE REPUBLIC OF BOLIVIA $$\rm A - 10$$

3HEET 7/7

No. 2



LEFT SANK	
HOOHET BANK	— ; —
LOWEST RIVER SED	

PACIFIC CONSULTANTS INTERNATIONAL (TOKYO)


MINISTRY C

JAPAN INTERNATIONAL COOPERATION AGENCY (JICA)
MINISTRY OF SUSTAINABLE DEVELOPMENT AND PLANNING
PREFECTURA OF SANTA CRUZ
REPUBLIC OF BOLIVIA

SCALE HORIZON = 10,000 VERTICAL = 1:100

RIO PAILON LONGITUDINAL PROFILE

 1/4



LEFT BANK	
PROHIT BANK	
LOWELET RIVER DED	

PACIFIC CONSULTANTS INTERNATIONAL (TOKYO

JAPAN INTERNATIONAL COOPERATION AGENCY (JICA)
MINISTRY OF SUSTAINABLE DEVELOPMENT AND PLANNING PREFECTURA OF SANTA CRUZ REPUBLIC OF BOLIVIA


SCALE HORIZON = 10.000 VERTICAL = 1:100

RIO PAILON LONGITUDINAL PROFILE

THE FEASIBILITY STUDY ON FLOOD CONTROL IN THE NORTHERN RURAL REGION OF SANTA CRUZ

THE REPUBLIC OF BOLIVIA A 12 THE REPUBLIC OF BOLIVIA A - 12

No. 2



LEFT BANK	
RICHT RANK	
LOWEST INVER BED	

PACIFIC CONSULTANTS INTERNATIONAL (TOKYO)

JAPAN INTERNATIONAL COOPERATION AGENCY (JICA)


MINISTRY OF SUSTAINABLE DEVELOPMENT AND PLANNING

PREFECTURA OF SANTA CRUZ


REPUBLIC OF BOLIVIA

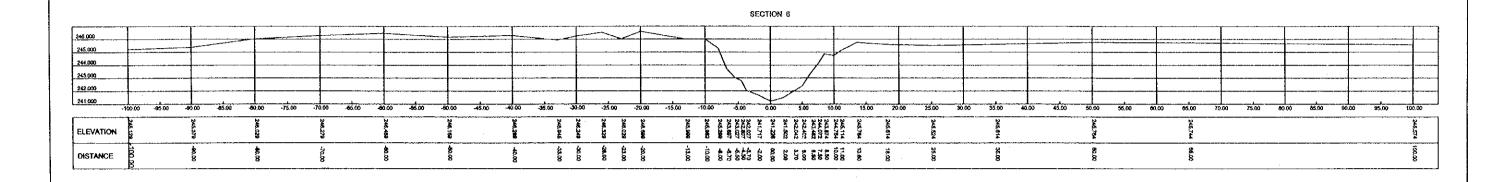
SCALE HORIZON = 10.000 VERTICAL = 1:100

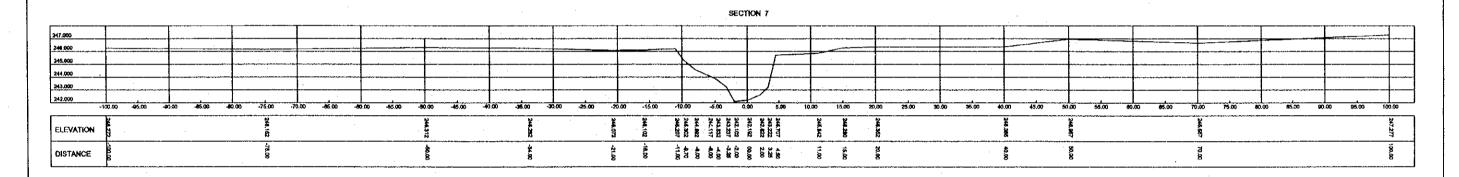
RIO PAILON LONGITUDINAL PROFILE THE FEASIBILITY STUDY ON FLOOD CONTROL IN THE NORTHERN RURAL REGION OF SANTA CRUZ THE REPUBLIC OF BOLIVIA A=13 3/4

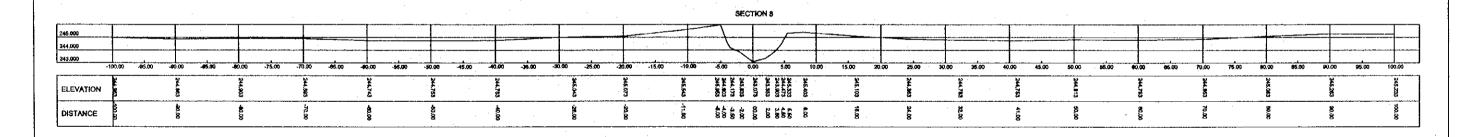


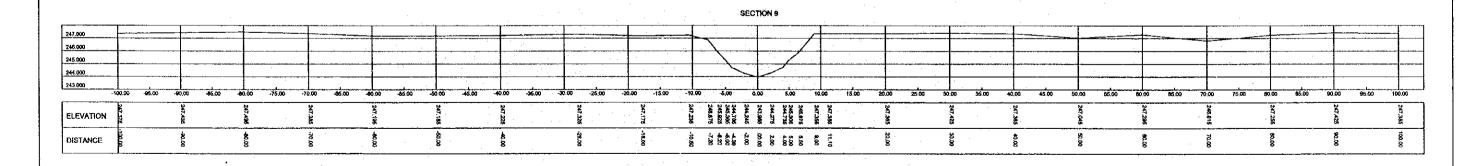
PACIFIC CONSULTANTS	INTERNATIONAL (TOKYO)



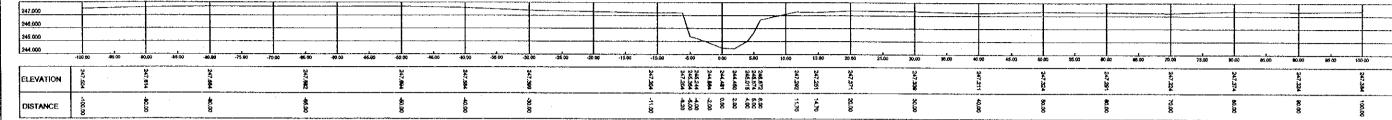




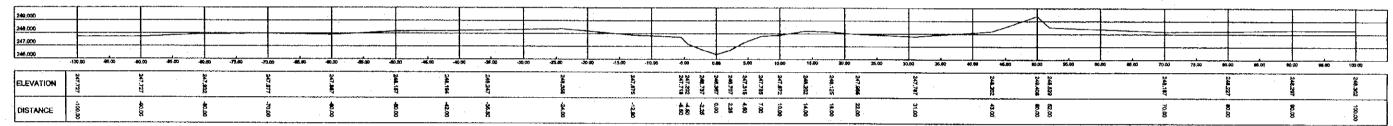




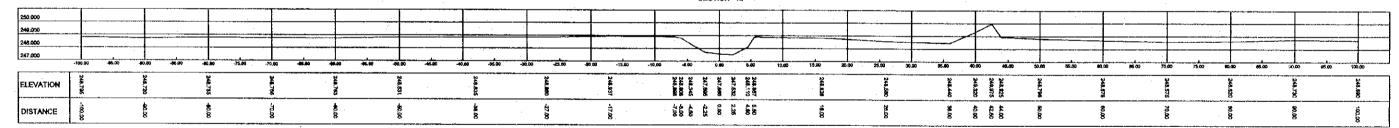




SECTION 11



SECTION 12



SECTION 13

