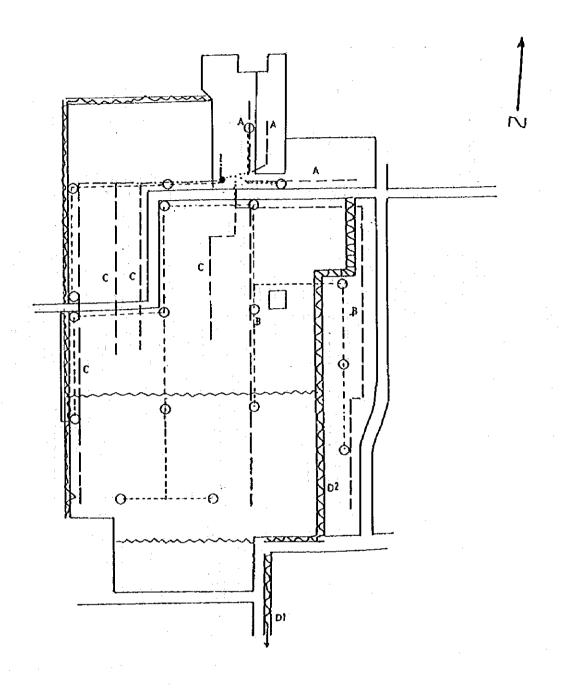
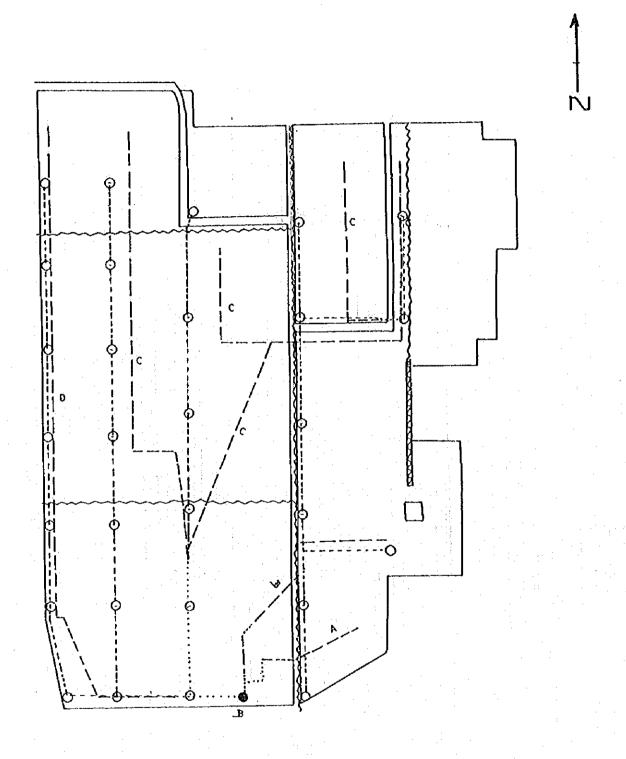
(3) IMPROVEMENT PLAN OF IRRIGATION AND DRAINAGE FACILITIES IN KEBILI GOVERNORATE



LEGEND	
•	Hydrand
0	Turn-out
	Concrete Canal
	Pipe Line
Earth Canal	
~~~~	Drainage Canal

Gross area	4.448 ha
Inig canal	0.216 ha
Drain canal	0.076 ha
Road	0.247 ha
Others	0.010 ha
Net area	3.899 ha
Ratio	0.880

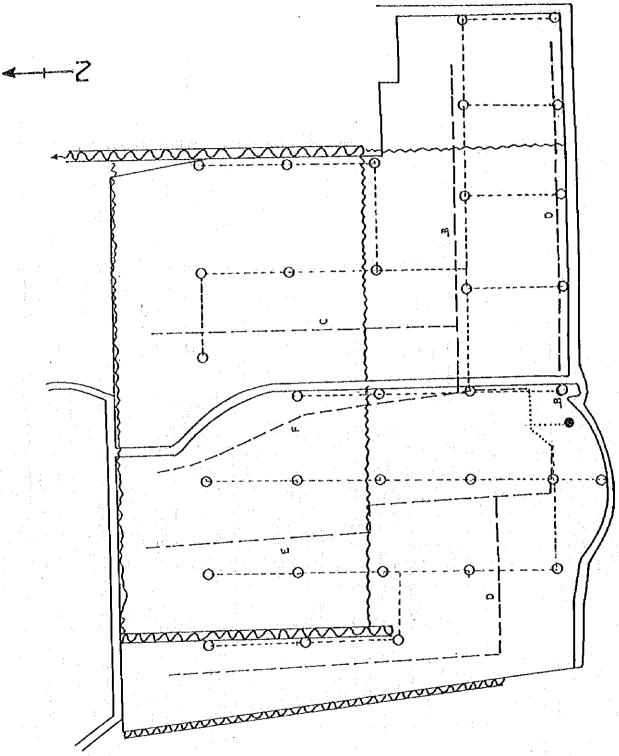
## BOUABDALLAH (1)



LEGEND	
● Hydrand	
0	Turn-out
	Concrete Canal
	Pipe Line
	Earth Canal
	Drainage Canal

7.580 ha
0.230 ha
0.025 ha
0.238 ha
0.010 ha
7.078 ha
0.930

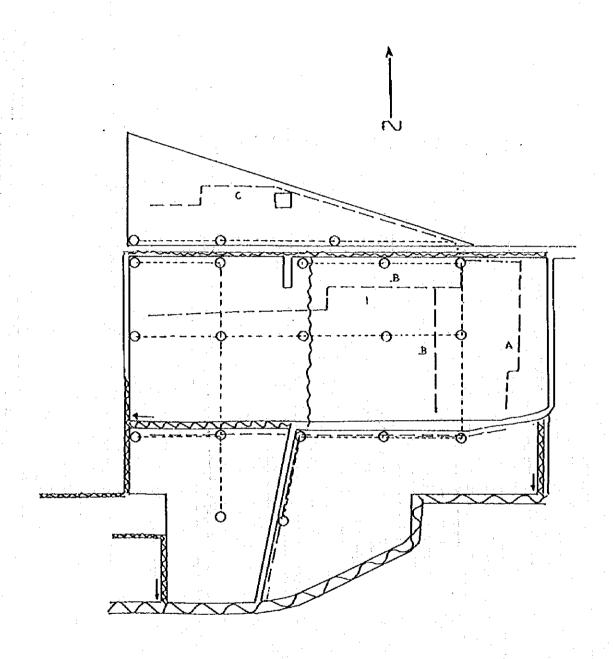
## BOUABDALLAH (2)



LEGEND	
•	Hydrand
0.57	Turn-out
	Concrete Canal
	Pipe Line
بتر ت	Earth Canal
	Drainage Canal

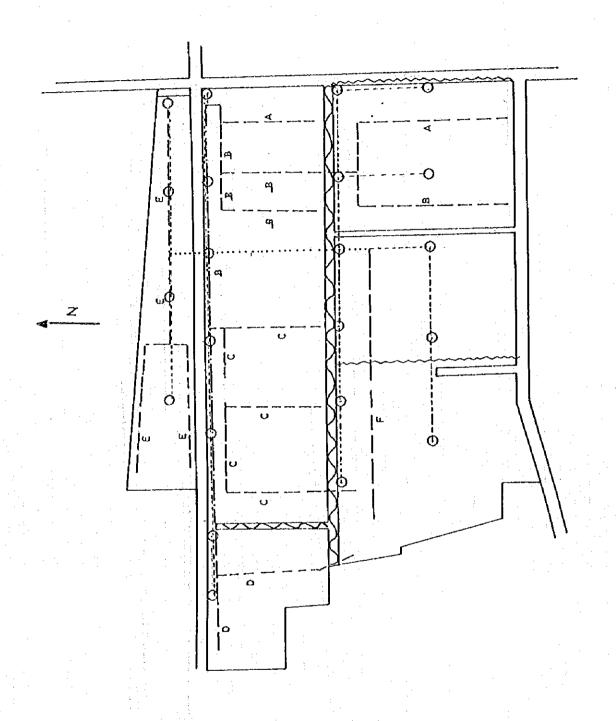
and the second second	
Gross area	0.930 ha
Imig canal	0.247 ha
Drain canal	0.164 ha
Road	0.327 ha
Others	0.000 ha
Net area	8.192 ha
Ratio	0.920

## FATNASSA (1)



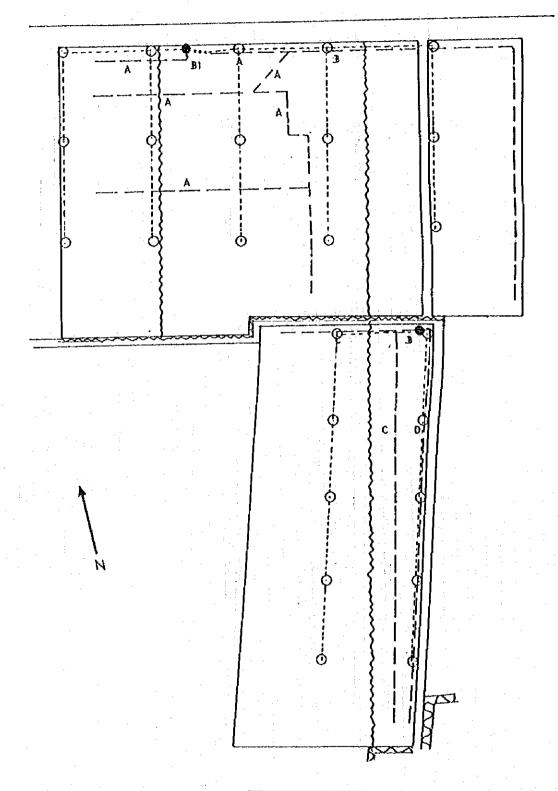
LEGEND	
•	Hydrand
0	Turn-out
	Concrete Canal
	Pipe Line
	Earth Canal
······i	Drainage Canal

Gross area	5.380 ha
Imig canal	0.170 ha
Drain canal	0.100 ha
Road	0.238 ha
Others	0.010 ha
Net area	4.863 ha
Ratio	0.900



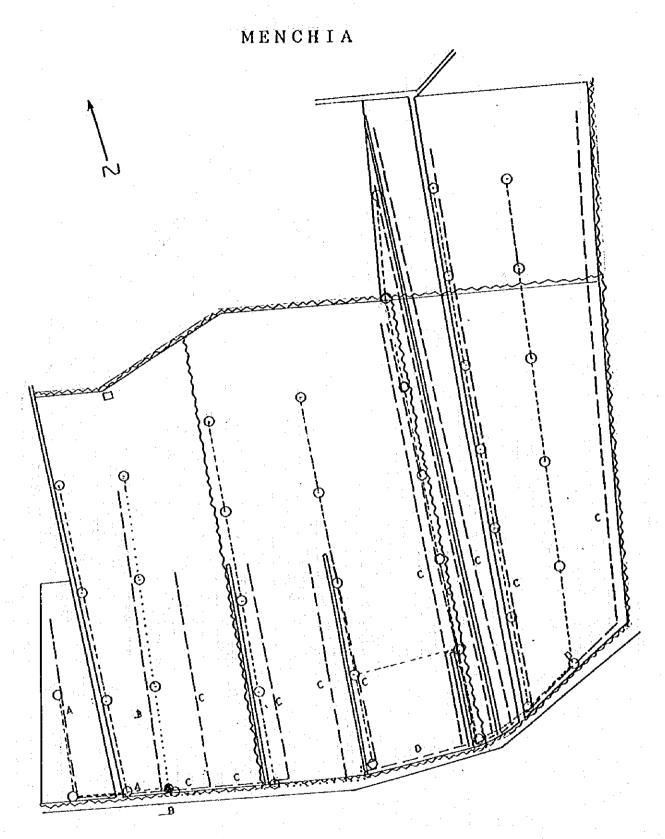
LEGEND	
Hydrand	
0	Turn-out
	Concrete Canal
	Pipe Line
	Earth Canal
•••••	Drainage Canal

Gross area	5.688 ha
Irrig canal	0.267 ha
Drain canal	0.207 ha
Road	0.285 ha
Others	0.005 ha
Net area	4.925 ha
Ratio	0.870



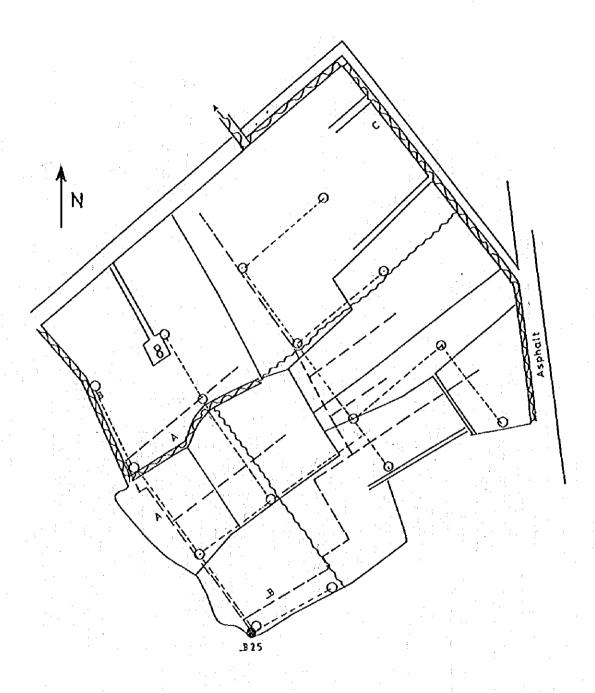
LEGEND	
● Hydrand	
0	Tum-out
Concrete Canal	
Pipe Line	
	Earth Canal
	Drainage Canal

Gross area	6.558 ha
Inig canal	0.339 ha
Drain canal	0.008 ha
Road	0.403 ha
Others	0.000 ha
Net area	5.807 ha
Ratio	0.890



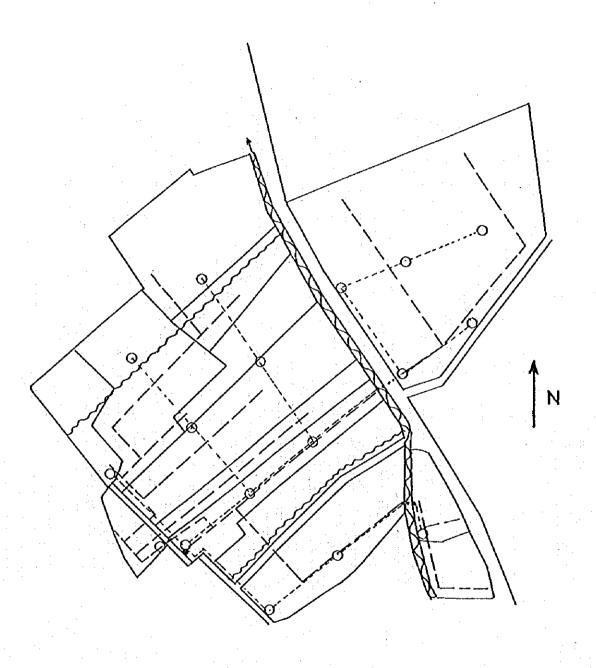
LEGEND	
•	Hydrand
0	Turn-out
	Concrete Canal
	Pipe Line
	Earth Canal
******	Drainage Canal

<del></del>	
Gross area	9.240 ha
Inig canal	0.713 ha
Drain canal	0.000 ha
Road	0.660 ha
Others	0.003 ha
Net area	7.864 ha
Ratio	0.850



LEGEND	
. 🔮 🖫	Hydrand
0	Turn-out
	Concrete Canal
	Pipe Line
	Earth Canal
	Drainage Canal

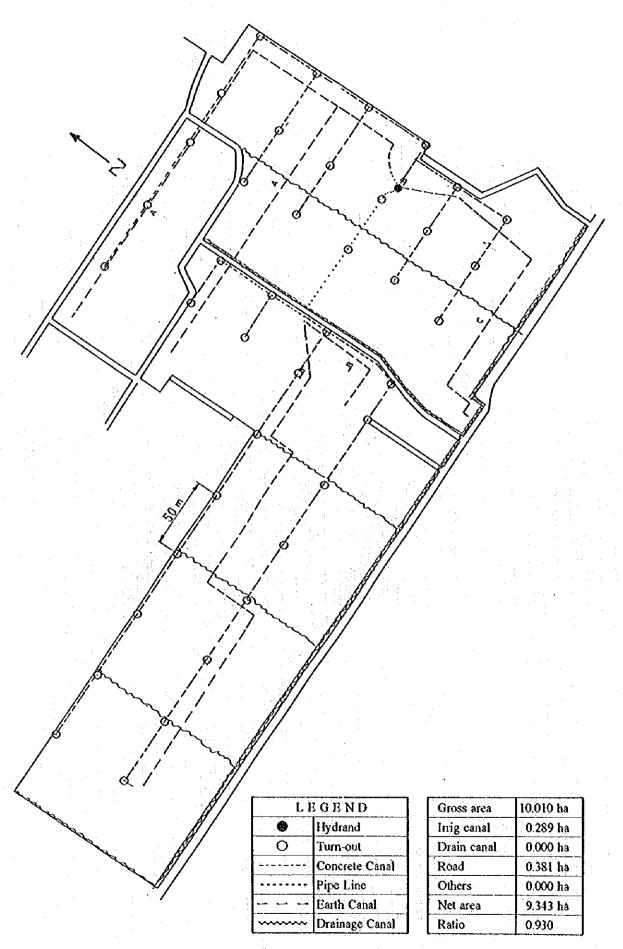
Gross area	5.024 ha
Img canal	0.096 ha
Drain canal	0.200 ha
Road	0.160 ha
Others	0.112 ha
Net area	4.112 ha
Ratio	0.890



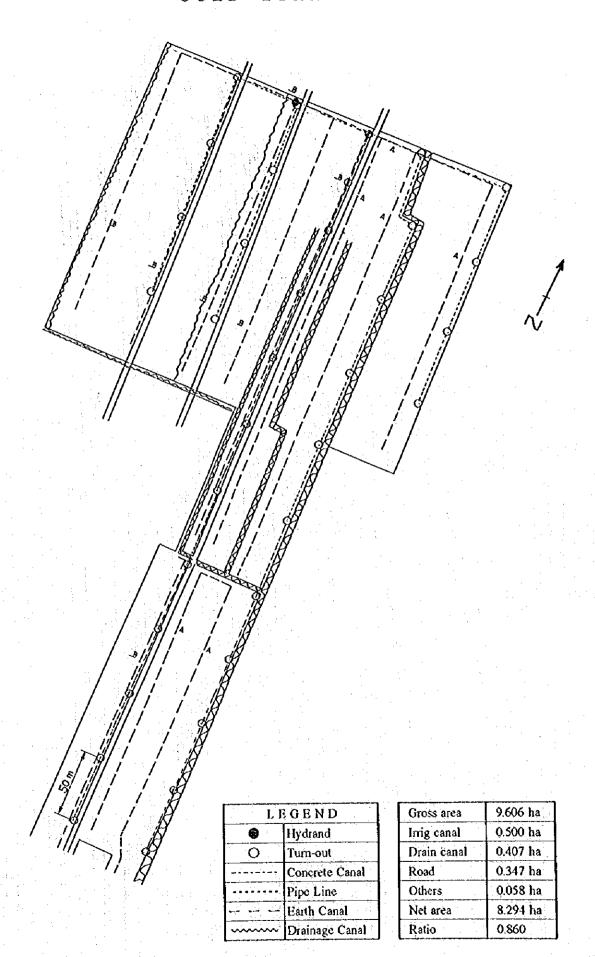
LEGEND	
Hydrand	
0	Turn-out
4	Concrete Canal
	Pipe Line
	Earth Canal
	Drainage Canal

the state of the s
4.916 ha
0.170 ha
0.116 ha
0.248 ha
0.000 ha
4.382 ha
0.890

#### OUM SOMAA

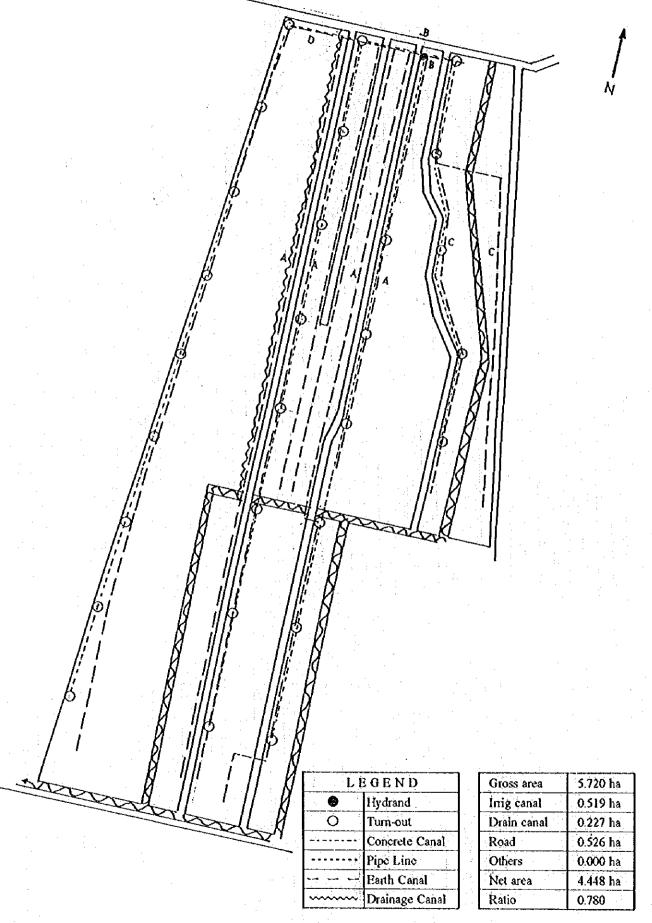


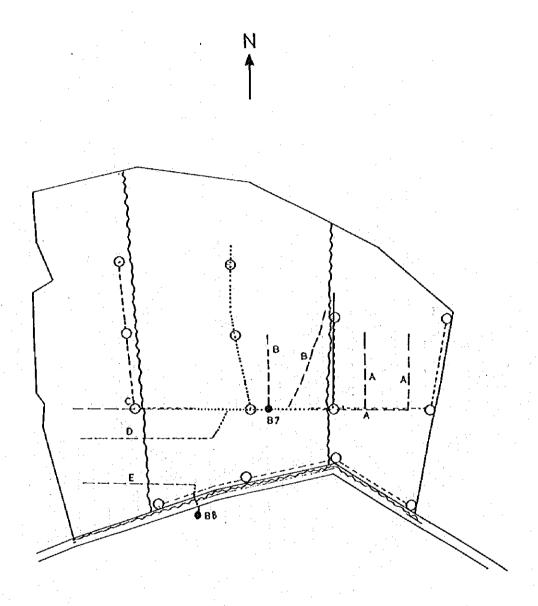
## OUED ZIRA



KB - 11

## OULED TOUATI

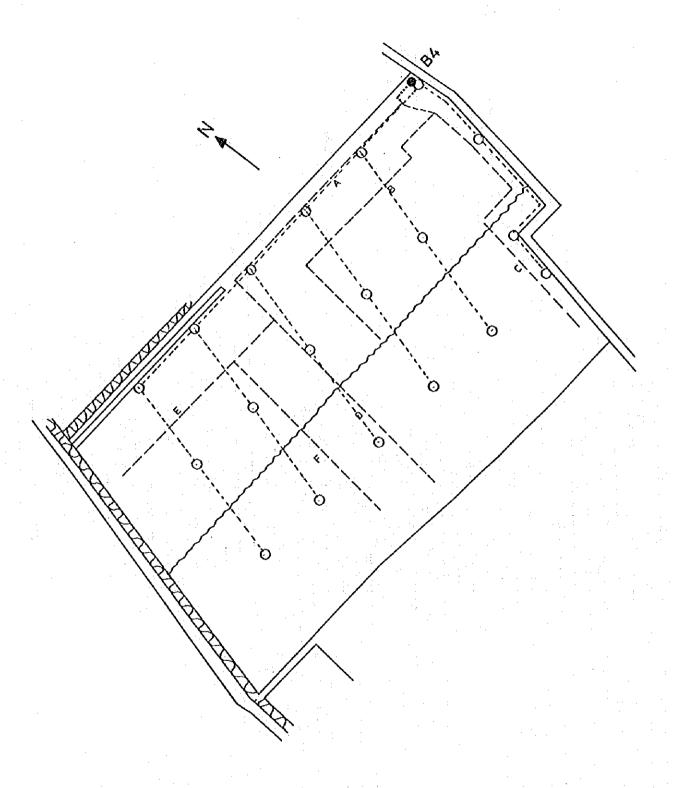




LEGEND	
•	Hydrand
0	Turn-out
	Concrete Canal
	Pipe Line
	Earth Canal
نسسن	Drainage Canal

Gross area	3.523 ha
Irrig canal	0.088 ha
Drain canal	0.000 ha
Road	0.045 ha
Others	0.000 ha
Net area	3.387 ha
Ratio	0.960

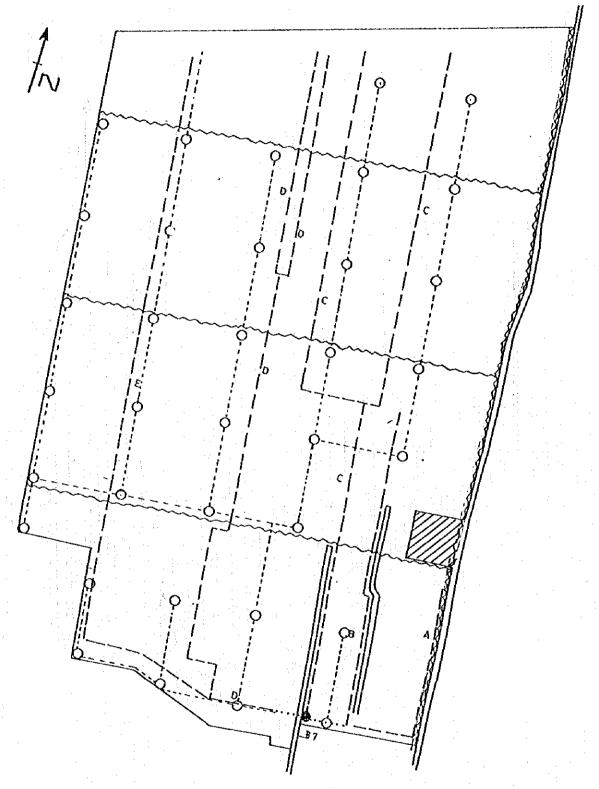
## ZAOUIET EL ANES



LEGEND	
•	Hydrand
0	Turn-out
	Concrete Canal
	Pipe Line
	Earth Canal
تنسئنه	Drainage Canal

Gross area	5.063 ha
Irrig canal	0.191 ha
Drain canal	0.052 ha
Road	0.069 ha
Others	0.000 ha
Net area	4.751 ha
Ratio	0.940

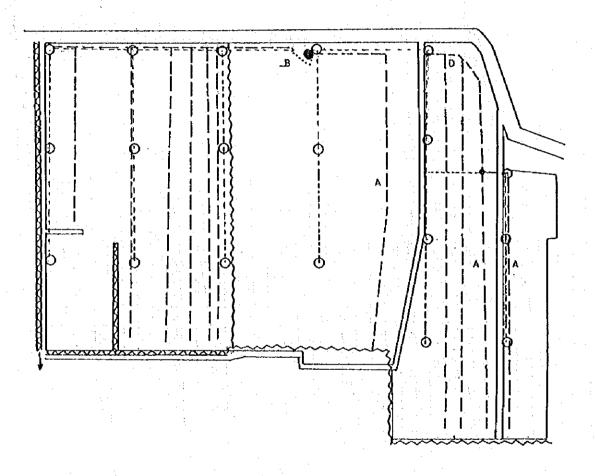
## ZAUIET EL HARTH



LEGEND	
•	Hydrand
0	Turn-out
	Concrete Canal
	Pipe Line
شه سا سه	Earth Canal
·····	Drainage Canal

8.873 ha
0.370 ha
0.031 ha
0.113 ha
0.000 ha
8.359 ha
0.940



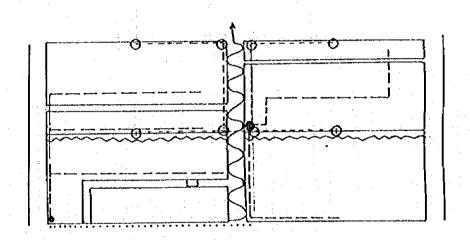


LEGEND	
•	Hydrand
0	Turn-out
	Concrete Canal
	Pipe Line
	Earth Canal
	Drainage Canal

Gross area	5.100 ha
Inig canal	0.393 ha
Drain canal	0.079 ha
Road	0.248 ha
Others	0.000 ha
Net area	4.380 ha
Ratio	0.860

## CHOUCHET NAGGA)

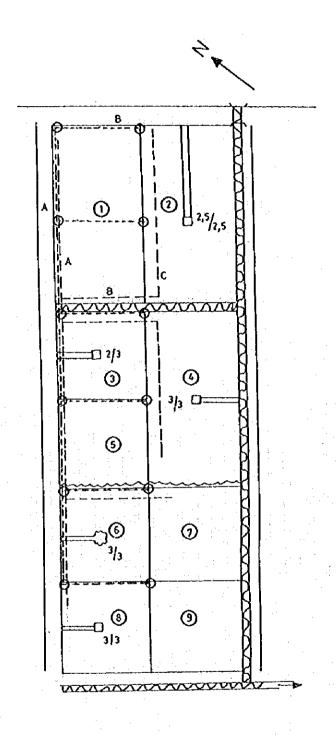




LEGEND	
<ul><li>Hydrand</li></ul>	
0	Turn-out
	Concrete Canal
	Pipe Line
	Earth Canal
سبنب	Drainage Canal

Gross area	2.000 ha
Imig canal	0.115 ha
Drain canal	0.050 ha
Road	0.100 ha
Others	0.000 ha
Net area	1.735 ha
Ratio	0.870

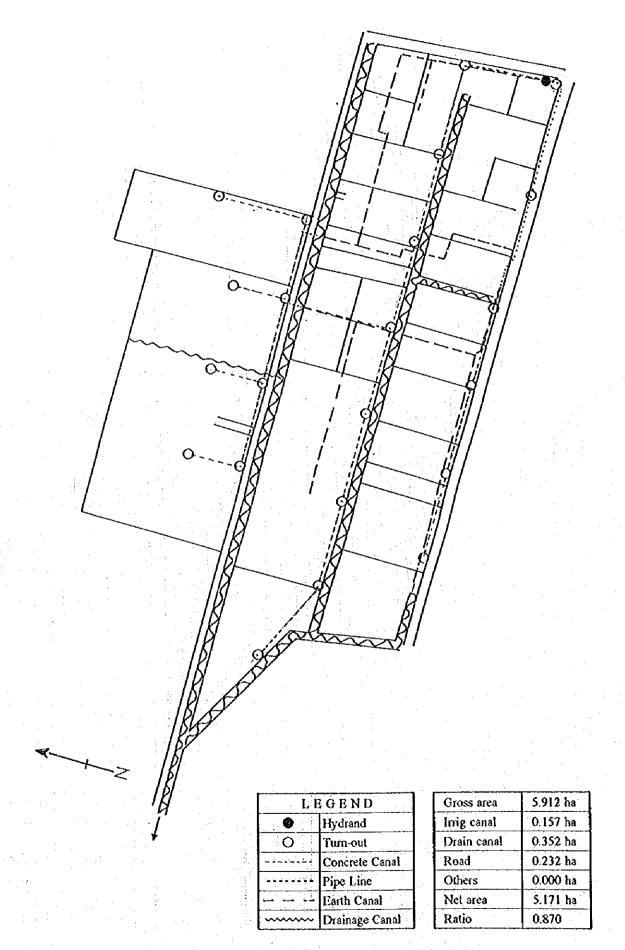
# GUATAYA (1)

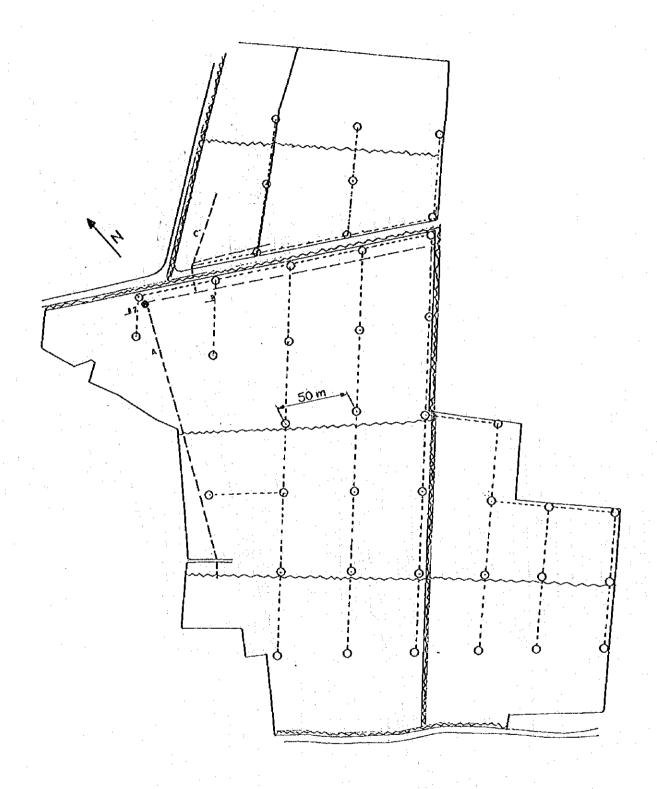


LEGEND	
•	Hydrand
0	Turn-out
	Concrete Canal
******	Pipe Line
	Earth Canal
······	Drainage Canal

Gross area	3.540 ha
Irrig canal	0.093 ha
Drain canal	0.081 ha
Road	0.333 ha
Others	0.025 ha
Net area	3.008 ha
Ratio	0.850

## GUATAYA (2)

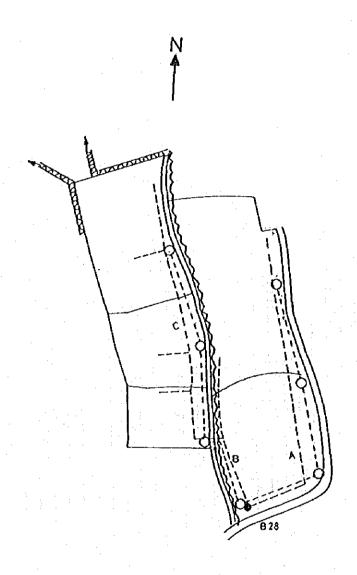




LEGEND	
•	Hydrand
0	Turn-out
	Concrete Canal
•••••	Pipe Line
	Earth Canal
•••••	Drainage Canal

10.500 ha
0.108 ha
0.000 ha
0.285 ha
0.000 ha
10.110 ha
0.960

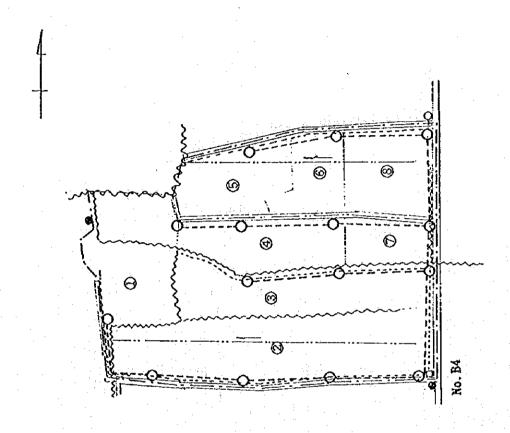
# MANSOURA (1)



LEGEND	
•	Hydrand
0	Turn-out
	Concrete Canal
	Pipe Line
	Earth Canal
********	Drainage Canal

Gross area	1.708 ha
Irrig canal	0.094 ha
Drain canal	0.007 ha
Road	0.168 ha
Others	0.000 ha
Net area	1.439 ha
Ratio	0.840

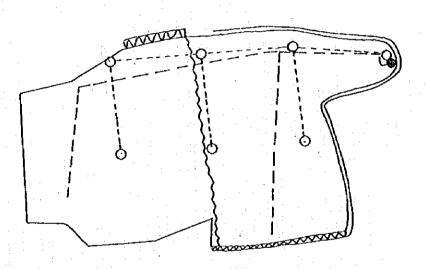
## MANSOURA (2)



LEGEND	
•	Hydrand
0	Turn-out
	Concrete Canal
	Pipe Line
	Earth Canal
	Drainage Canal

Gross area	2.390 ha
Inig canal	0.080 ha
Drain canal	0.090 ha
Road	0.120 ha
Others	0.000 ha
Net area	2.100 ha
Ratio	0.880

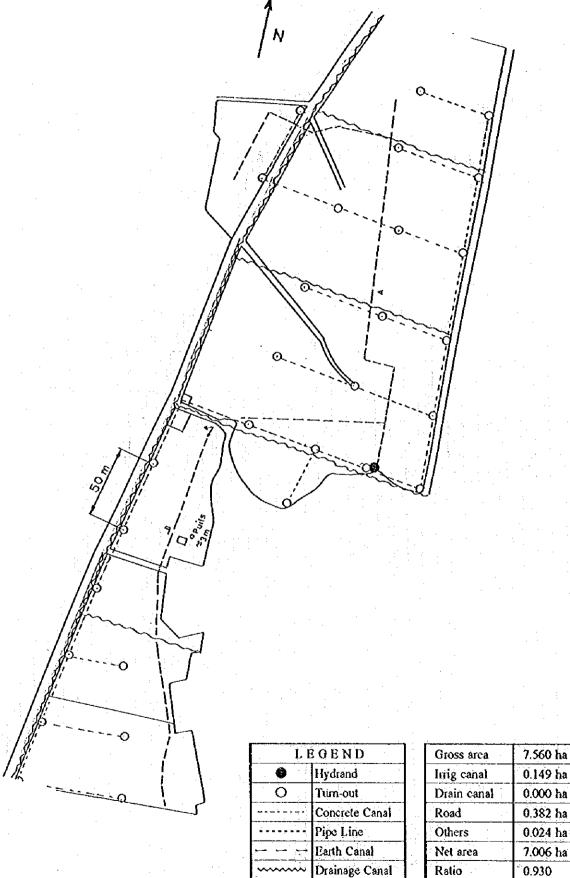
N



LEGEND	
•	Hydrand
0	Tum-out
الم الم الم الم الم	Concrete Canal
	Pipe Line
	Earth Canal
ننسس	Drainage Canal

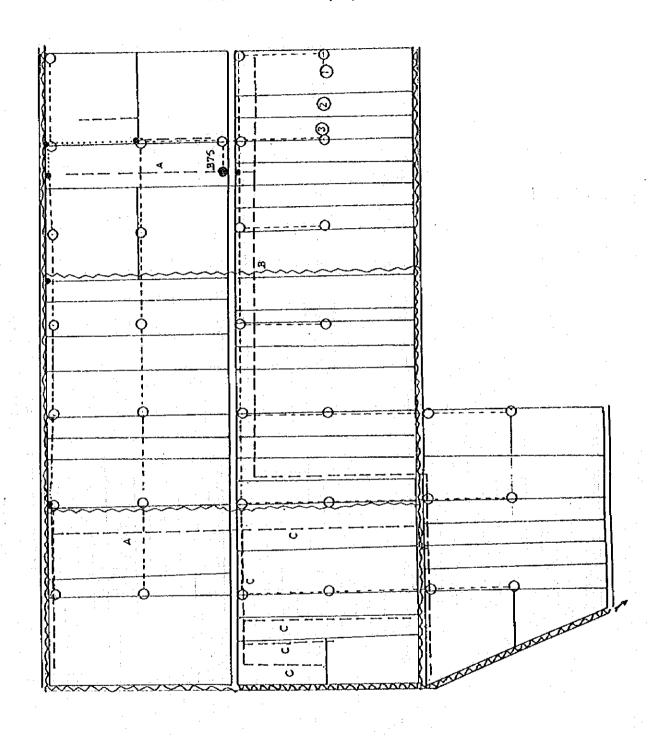
1.912 ha
0.066 ha
0.007 ha
0.022 ha
0.000 ha
1.817 ha
0.950

# RABTA (2)



Imig canal	0.149 ha
Drain canal	0.000 ha
Road	0.382 ha
Others	0.024 ha
Net area	7.006 ha
Ratio	0.930

## TELMINE (1)

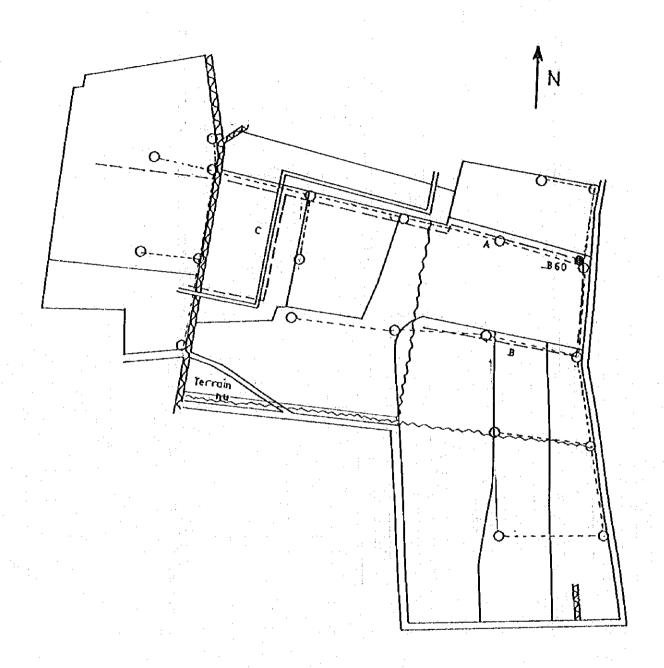




LEGEND	
<b>9</b>	Hydrand
0	Turn-out
	Concrete Canal
	Pipe Line
	Earth Canal
	Drainage Canal

8.620 ha
0.210 ha
0.063 ha
0.327 ha
0.000 ha
8.020 ha
0.930

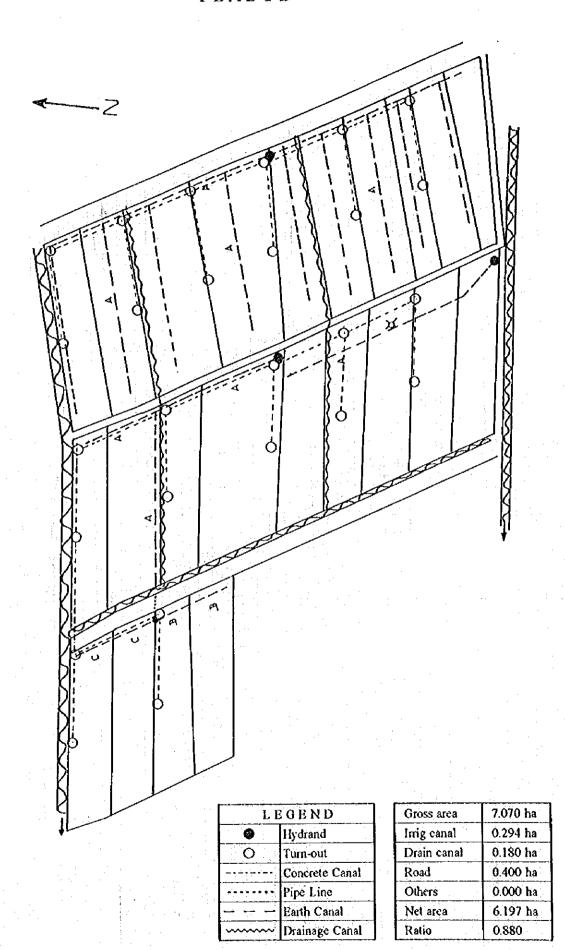
## TELMINE (2)



LEGEND	
	Hydrand
0	Turn-out
	Concrete Canal
	Pipe Line
	Earth Canal
	Drainage Canal

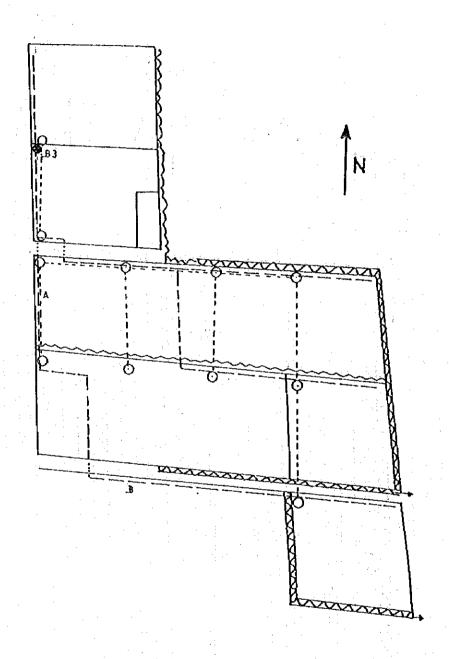
Gross area	5.520 ha
Irrig canal	0.095 ha
Drain canal	0.063 ha
Road	0.201 ha
Others	0.000 ha
Net area	5.161 ha
Ratio	0.930

#### TEMBIB



KB - 27

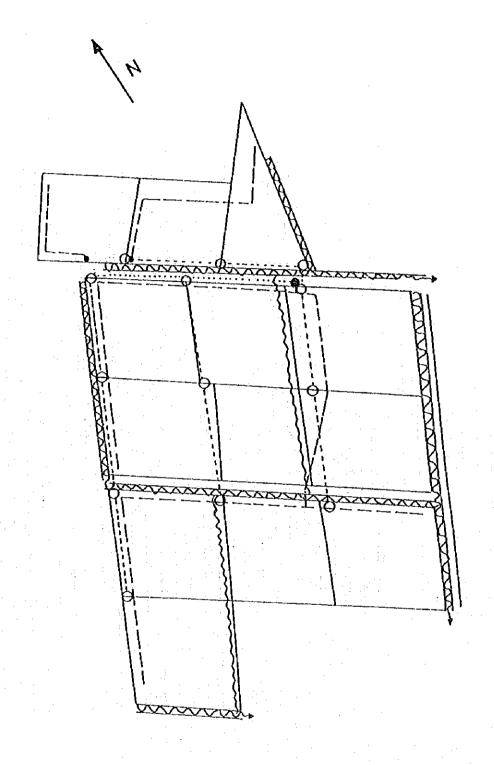
# TOMBAR (1)



LEGEND	
•	Hydrand
0	Turn-out
	Concrete Canal
11.1.1.1	Pipe Line
	Earth Canal
······	Drainage Canal

Gross area	3.630 ha
Inig canal	0.142 ha
Drain canal	0.053 ha
Road	0.121 ha
Others	0.036 ha
Net area	3.278 ha
Ratio	0.900

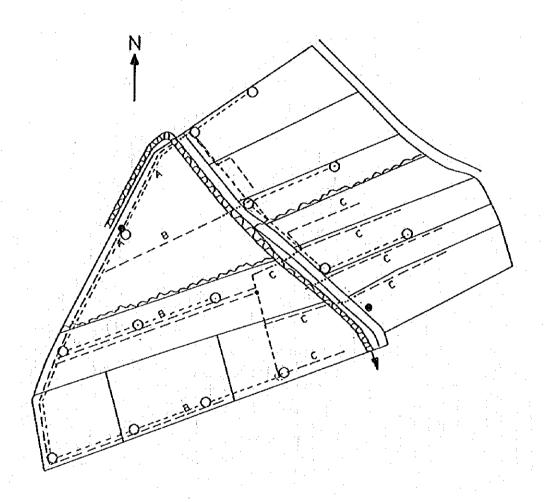
# TOMBAR (2)



LEGEND	
•	Hydrand
Ю	Turn-out
	Concrete Canal
	Pipe Line
	Earth Canal
	Drainage Canal

Gross area	4.400 ha
Inig canal	0.120 ha
Drain canal	0.243 ha
Road	0.188 ha
Others	0.000 ha
Net area	3.850 ha
Ratio	0.870

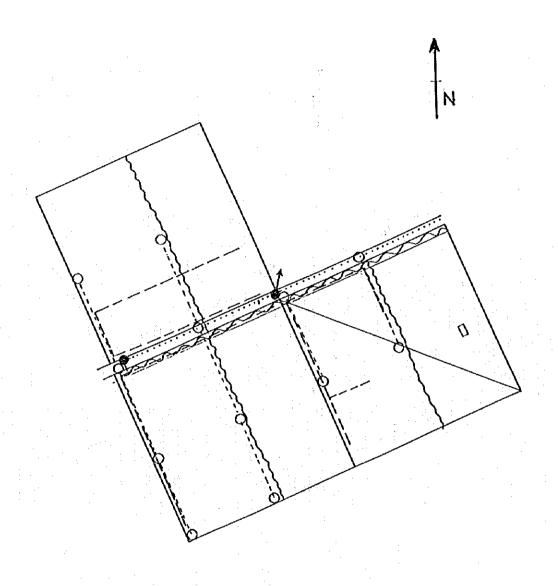
## LIMAGUES



LEGEND	
•	Hydrand
0	Turn-out
	Concrete Canal
	Pipe Line
	Earth Canal
	Drainage Canal

Gross area	3.276 ha
Irrig canal	0.192 ha
Drain canal	0.121 ha
Road	0.097 ha
Others	0.000 ha
Net area	2.866 ha
Ratio	0.870

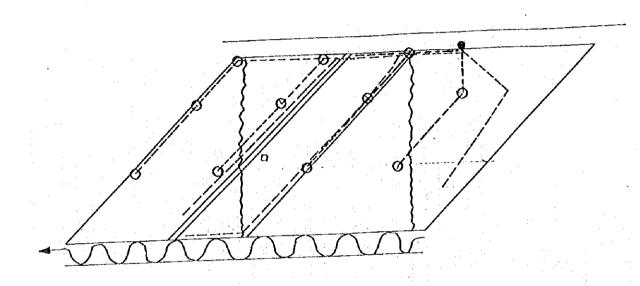
## MAZRAA NEJI



LEGEND	
8	Hydrand
0	Turn-out
	Concrete Canal
******	Pipe Line
	Earth Canal
·······	Drainage Canal

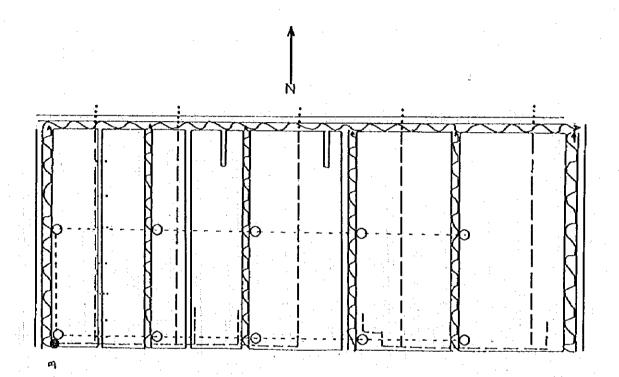
3.000 ha
0.075 ha
0.000 ha
0.060 ha
613-04 ha
2.865 ha
0.950





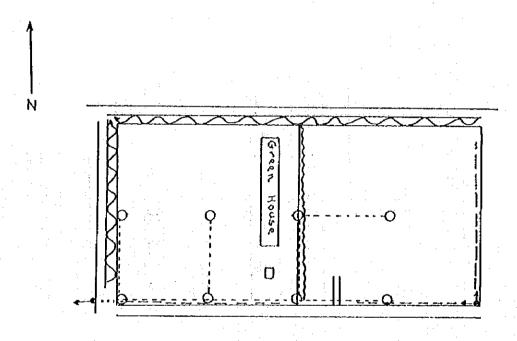
LEGEND	
<b>*</b>	Hydrand
0	Turn-out
	Concrete Canal
	Pipe Line
	Earth Canal
	Drainage Canal

Gross area	6.848 ha
Inig canal	0.074 ha
Drain canal	0.120 ha
Road	0.120 há
Others	6E-04 ha
Net area	6.534 ha
Ratio	0.950



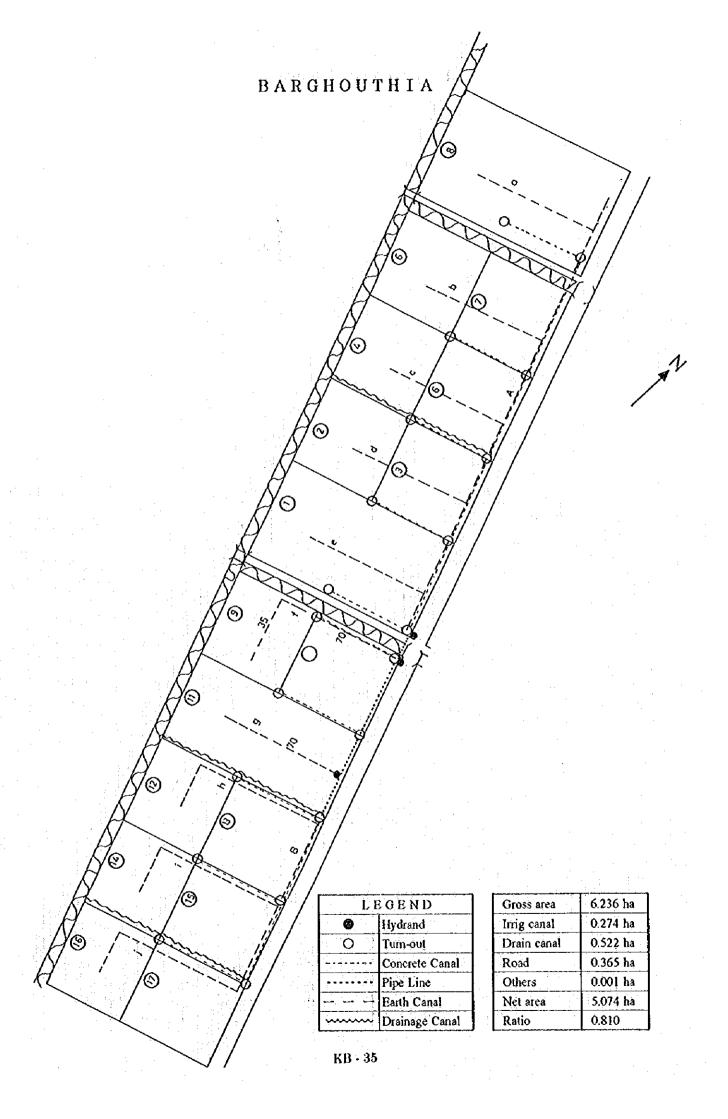
LEGEND	
	Hydrand
0	Turn-out
	Concrete Canal
	Pipe Line
	Earth Canal
	Drainage Canal

Gross area	3.600 ha
Imig canal	0.151 ha
Drain canal	0.588 ha
Road	0.109 ha
Others	0.000 ha
Net area	2.752 ha
Ratio	0.760

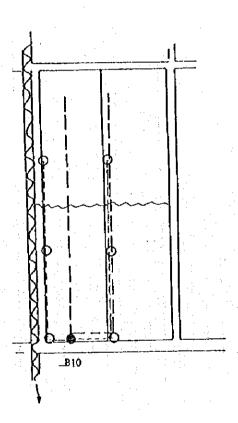


LEGEND	
•	Hydrand
0	Turn out
	Concrete Canal
	Pipe Line
	Earth Canal
	Drainage Canal

Gross area	2.000 ha
Imig canal	0.031 ha
Drain canal	0.162 ha
Road	0.144 ha
Others	0.051 ha
Net area	1.611 ha
Ratio	0.810

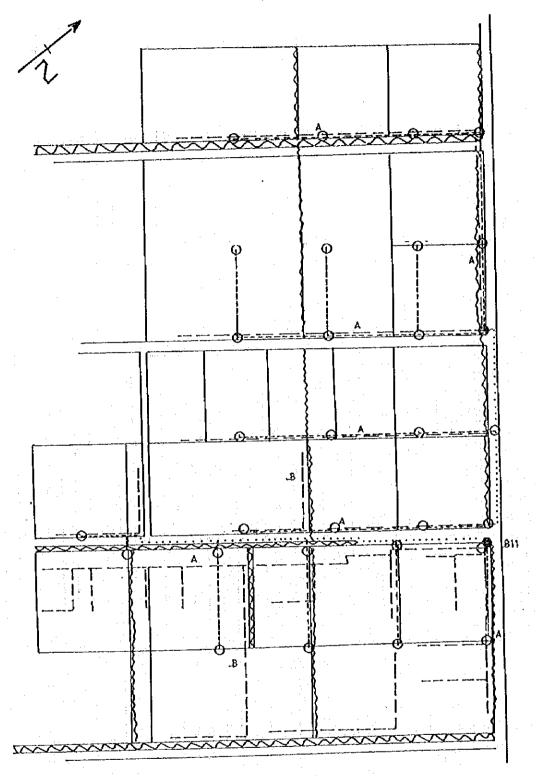






LEGEND	
	Hydrand
0	Turn-out
	Concrete Canal
	Pipe Line
	Earth Canal
·····	Drainage Canal

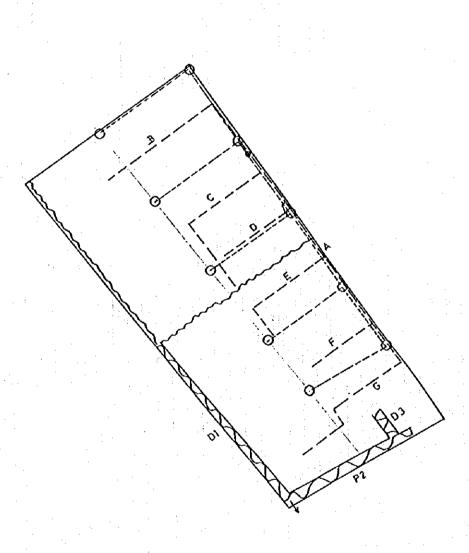
Gross area	1.240 ha
Irrig canal	0.048 ha
Drain canal	0.000 ha
Road	0.125 ha
Others	0.000 ha
Net area	1.067 ha
Ratio	0.860



LEGEND	
•	Hydrand
0	Turn-out
	Concrete Canal
	Pipe Line
	Earth Canal
	Drainage Canal

Gross area	0.240 ha
Inig canal	0.249 ha
Drain canal	0.208 ha
Road	0.540 ha
Others	0.000 ha
Net area	7.243 ha
Ratio	0.880

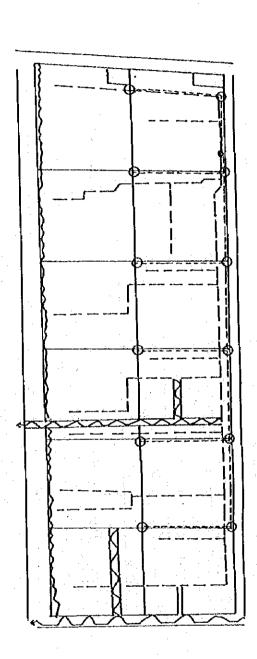
# B' CHELLI (1)



LEGEND	
0	Hydrand
0	Turn-out
	Concrete Canal
	Pipe Line
	Earth Canal
·····	Drainage Canal

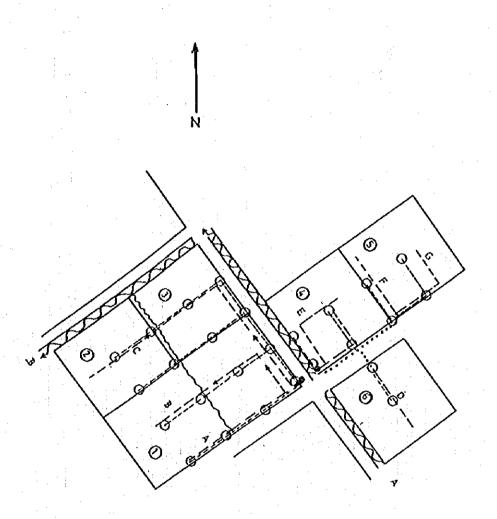
Gross area	2.590 ha
Inig canal	0.105 ha
Drain canal	0.044 ha
Road	0.000 ha
Others	0.000 ha
Net area	2.441 há
Ratio	0.940





LEGEND	
•	Hydrand
0	Turn-out
	Concrete Canal
	Pipe Line
	Earth Canal
~~~~~	Drainage Canal

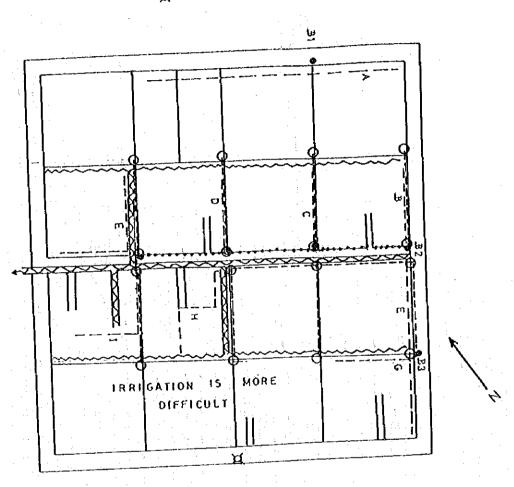
Gross area	3.720 ha
Inig canal	0.250 ha
Drain canal	0.071 ha
Road	0.588 ha
Others	0.023 ha
Net area	2.789 ha
Ratio	0.750



LEGEND	
•	Hydrand
0	Turn-out
	Concrete Canal
	Pipe Line
	Earth Canal
*******	Drainage Canal

Gross area	1.750 ha
Irrig canal	0.089 ha
Drain canal	0.121 ha
Road	0.766 ha
Others	0.000 ha
Net area	1.661 ha
Ratio	0.950

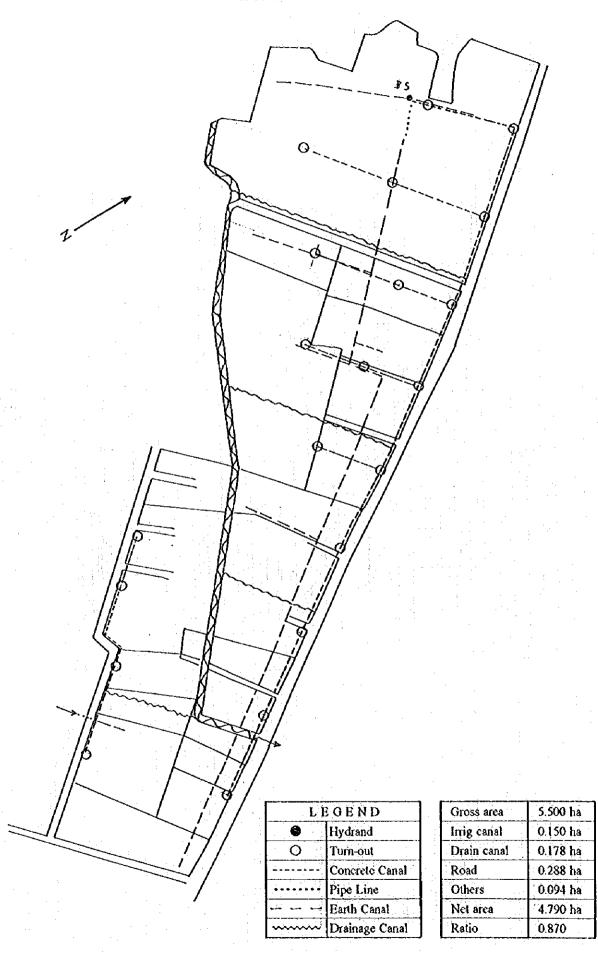
x

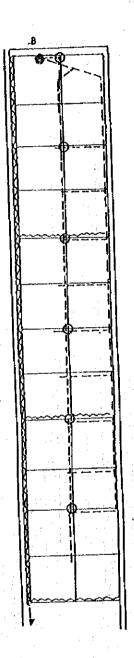


LEGEND	
•	Hydrand
0	Turn-out
	Concrete Canal
	Pipe Line
	Earth Canal
	Drainage Canal

4.536 ha
0.105 ha
0.108 ha
0.269 ha
0.052 ha
4.002 ha
0.880

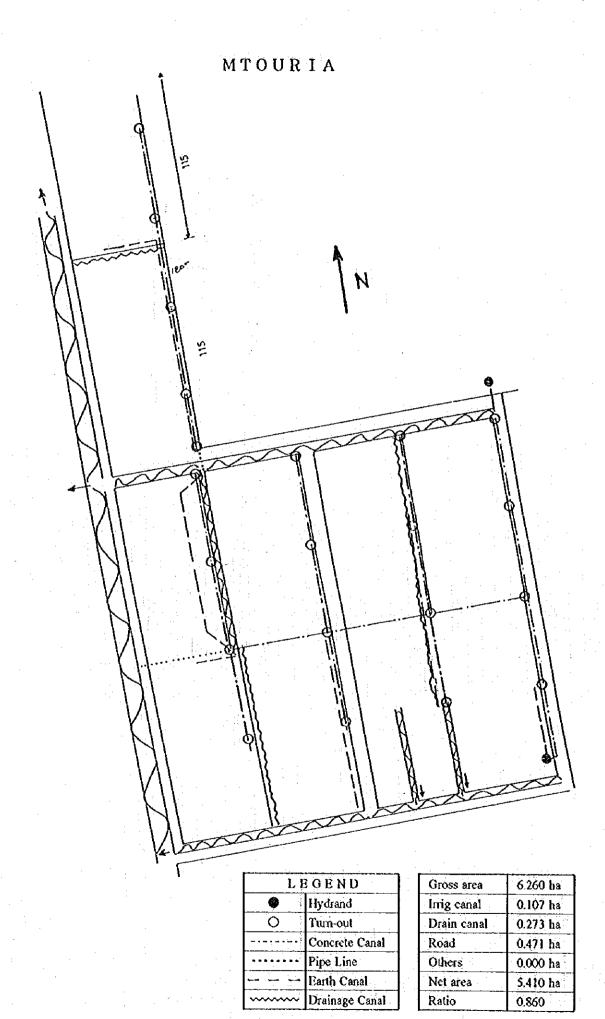
ZARCINE

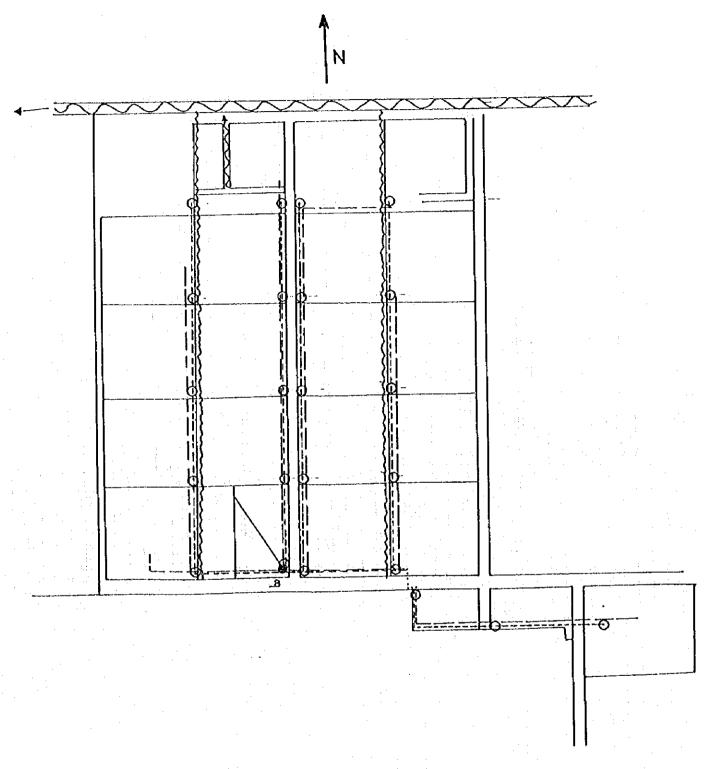




LEGEND	
Hydrand	
0	Turn-out
<u> </u>	Concrete Canal
******	Pipe Line
	Earth Canal
••••••	Drainage Canal

Gross area	6.644 ha
Irrig canal	0.154 ha
Drain canal	0.300 ha
Road	0.358 ha
Others	0.000 ha
Net area	5.832 ha
Ratio	0.880

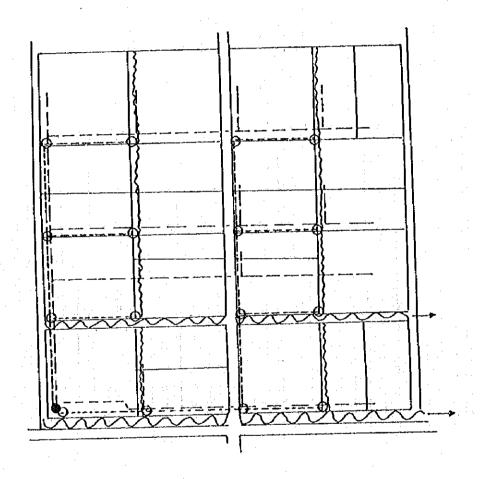




LEGEND	
llydrand	
0	Turn-out
	Concrete Canal
	Pipe Line
	Earth Canal
	Drainage Canal

6.106 ha
0.214 ha
0.074 ha
0.440 ha
0.000 ha
5.377 ha
0.880

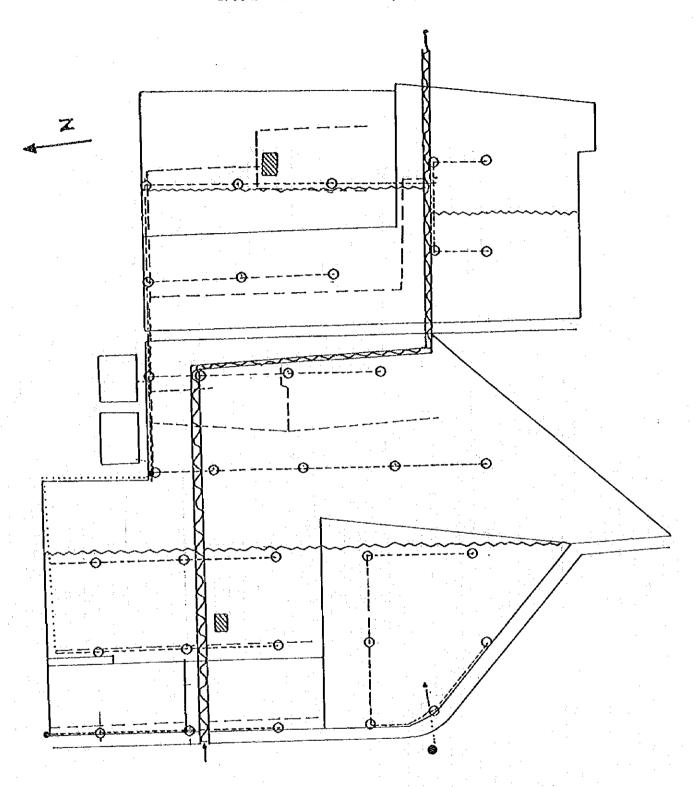




LEGEND	
•	Hydrand
0	Turn-out
Concrete Canal	
	Pipe Line
	Earth Canal
	Drainage Canal

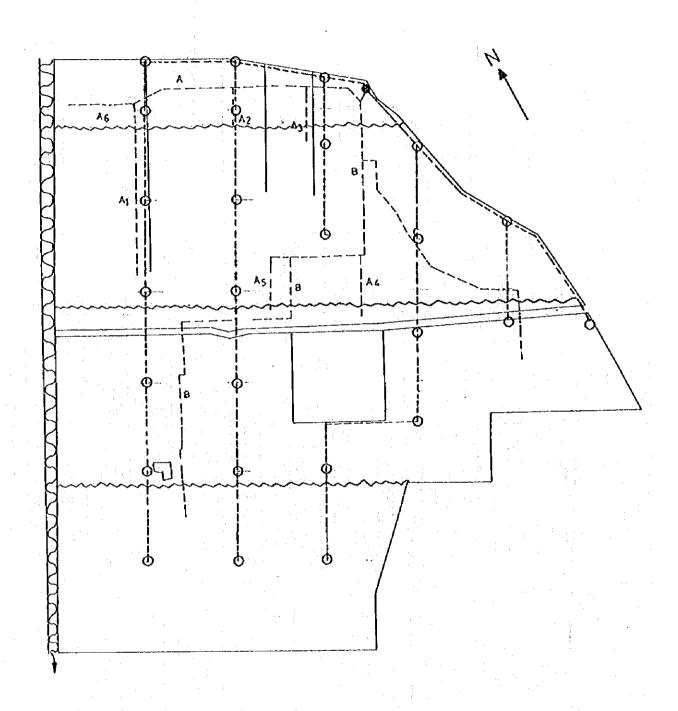
Gross area	4.305 ha
Imig canal	0.189 ha
Drain canal	0.186 ha
Road	0.277 ha
Others	0.000 ha
Net area	3.653 ha
Ratio	0.850

RAS EL AIN (1)



LEGEND	
•	Hydrand
0	Turn-out
	Concrete Canal
	Pipe Line
	Earth Canal
	Drainage Canal

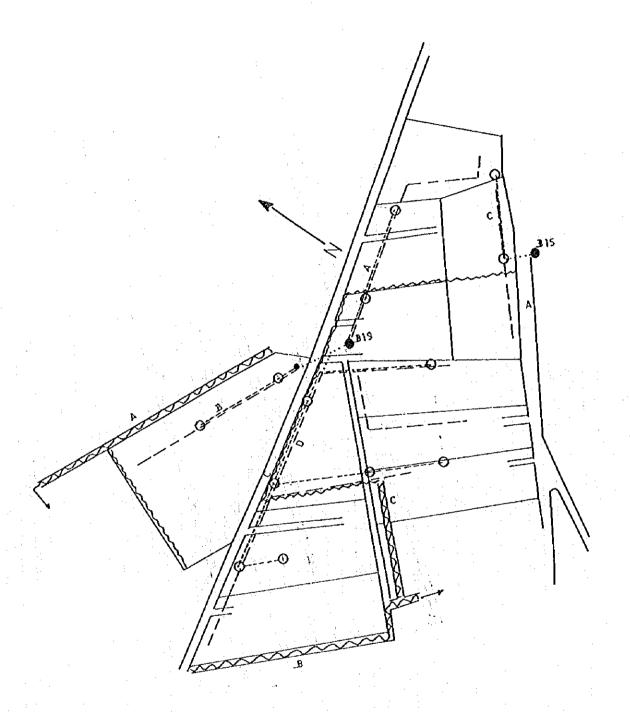
Gross area	7.330 ha
Irrig canal	0.244 ha
Drain canal	0.206 ha
Road	0.216 ha
Others	0.020 ha
Net area	6.644 ha
Ratio	0.910



LEGEND	
•	Hydrand
0	Turn-out
	Concrete Canal
	Pipe Line
	Earth Canal
ننسنن	Drainage Canal

the second second
8.680 ha
0.160 ha
0.231 ha
0.087 ha
0.260 ha
7.942 ha
0.910

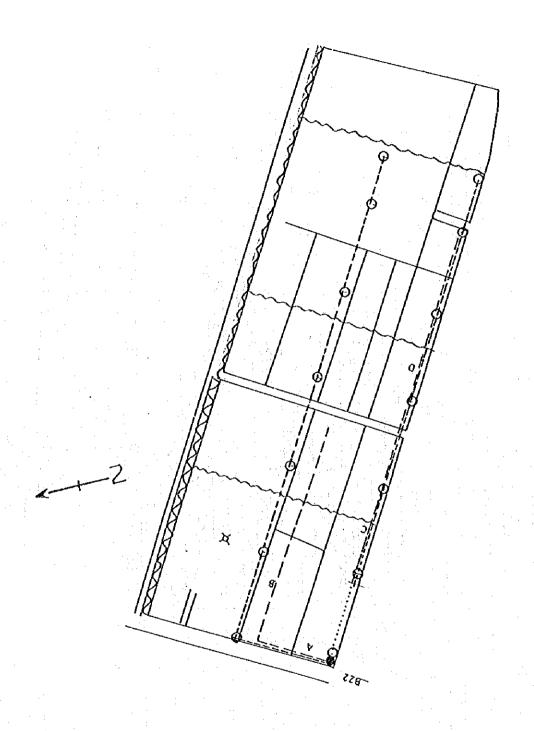
SOUK EL BAIEZ



LEGEND	
•	Hydrand
0	Turn-out
2-1-1	Concrete Canal
******	Pipe Line
	Earth Canal
إنسيسنا	Drainage Canal

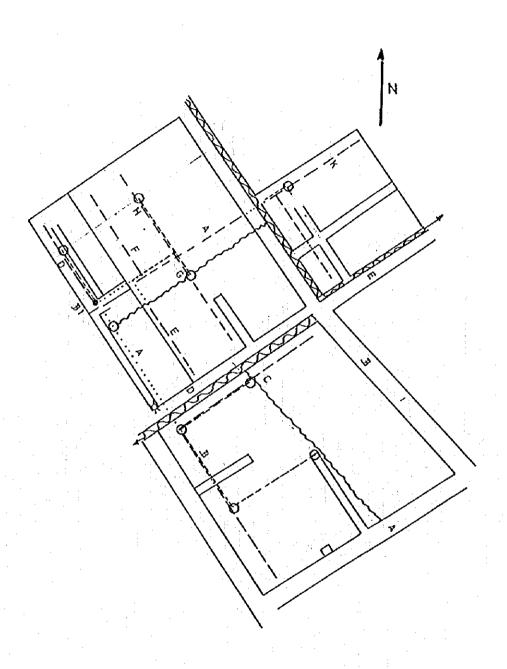
3.896 ha
0.117 ha
0.083 ha
0.282 ha
0.057 ha
3.357 ha
0.860

BEN ZITOUN 1ET2 (1)



LEGEND	
•	Hydrand
0	Turn-out
	Concrete Canal
,	Pipe Line
	Earth Canal
	Drainage Canal

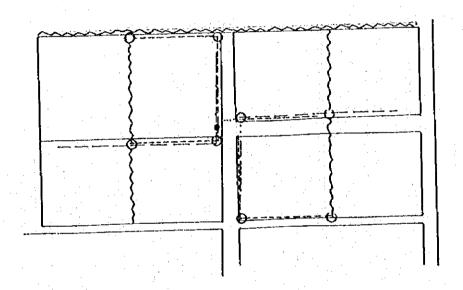
Gross area	3.748 ha
Inig canal	0.059 ha
Drain canal	0.048 ha
Road	0.216 ha
Others	0.008 ha
Net area	3.417 ha
Ratio	0.910



LEGEND	
•	Hydrand
0	Turn-out
	Concrete Canal
	Pine Line
	Earth Canal
	Drainage Canal

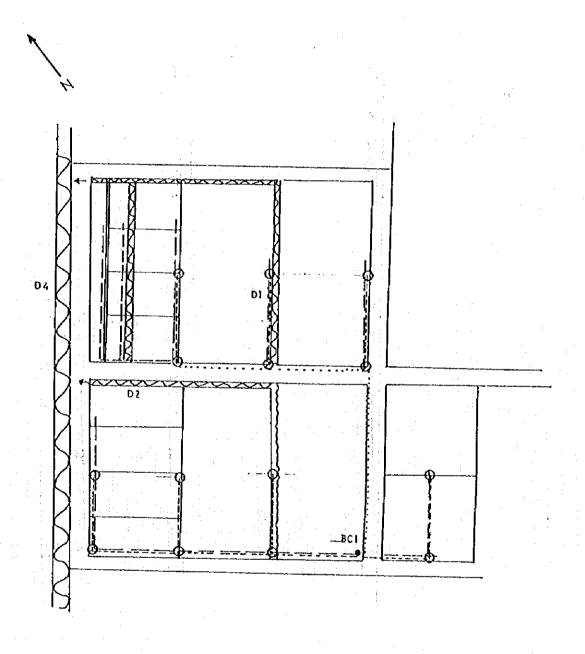
* *	
Gross area	3.650 ha
Inig canal	0.121 ha
Drain canal	0.119 ha
Road	0.358 ha
Others	0.135 ha
Net area	2.917 ha
Ratio	0.800
	·





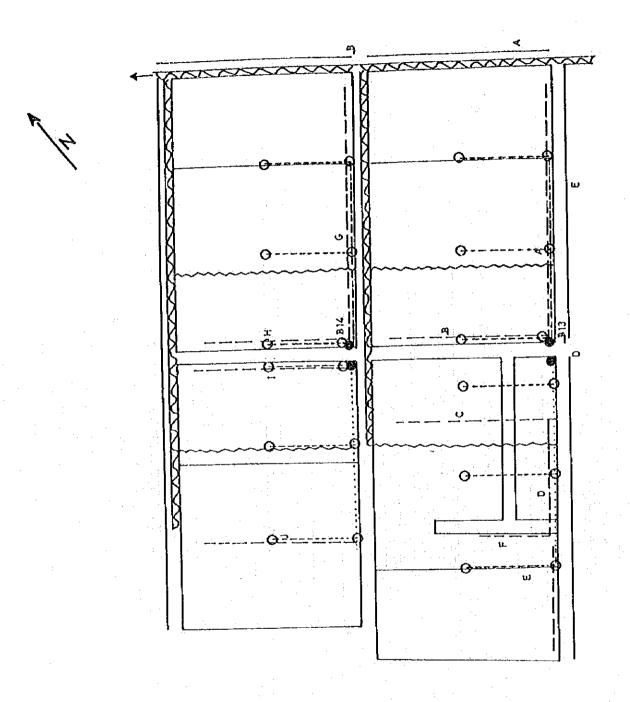
LEGEND	
•	Hydrand
0	Turn-out
	Concrete Canal
	Pipe Line
1	Earth Canal
•••••	Drainage Canal

2 258 ha
0.090 ha
0.000 ha
0.286 ha
0.000 ha
1.882 ha
0.830



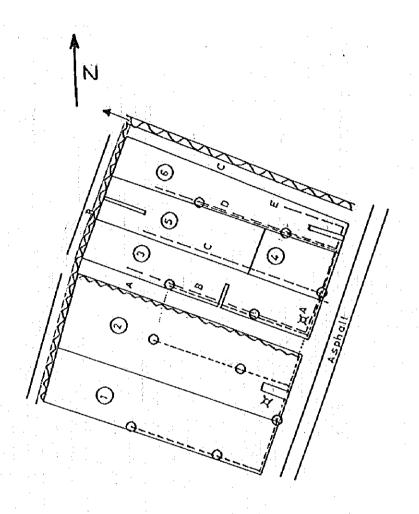
LEGEND	
•	Hydrand
0	Tum-out
	Concrete Canal
	Pipe Line
	Earth Canal
	Drainage Canal

Gross area	4.188 ha
Inig canal	0.090 ha
Drain canal	0.170 ha
Road	0.297 ha
Others	0.000 ha
Net area	3.631 ha
Ratio	0.870



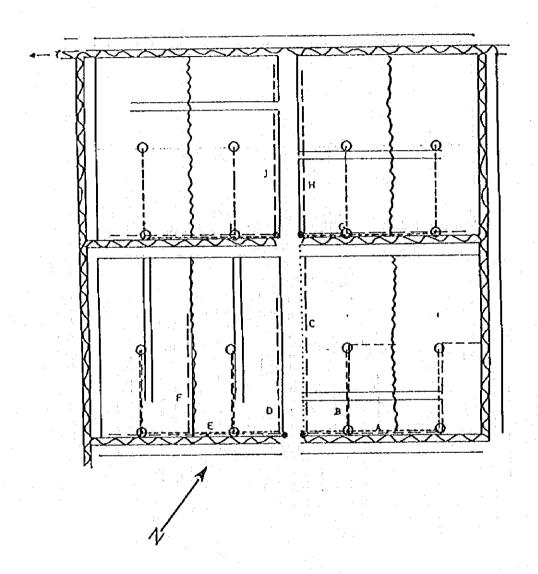
LEGEND	
•	Hydrand
0	Turn-out
	Concrete Canal
	Pipe Line
	Earth Canal
سسس	Drainage Canal

6.960 ha
0.187 ha
0.242 ha
0.553 ha
0.090 ha
5.888 ha
0.850



LEGEND	
•	Hydrand
0	Turn-out
	Concrete Canal
	Pipe Line
	Earth Canal
	Drainage Canal

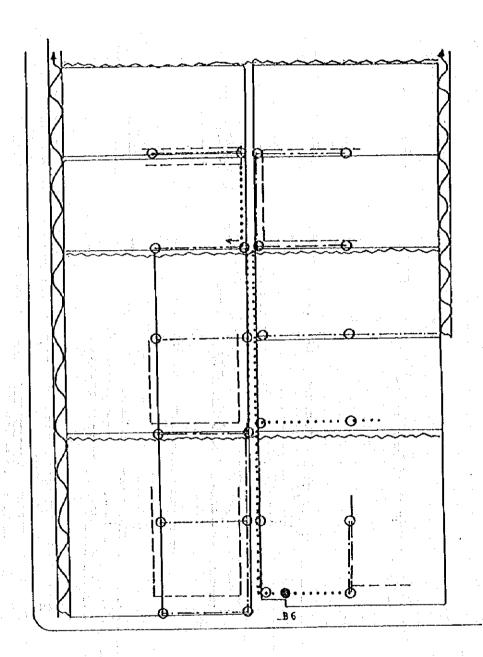
Gross area	2.060 ha
Irrig canal	0.054 ha
Drain canal	0.000 ha
Road	0.168 ha
Others	0.016 ha
Net area	1.822 ha
Ratio	0.880



LEGEND	
Hydrand	
0	Turn-out
	Concrete Canal
	Pipe Line
	Earth Canal
·····	Drainage Canal

5.056 ha
0.329 ha
0.460 ha
0.403 ha
0.156 ha
3.709 ha
0.730

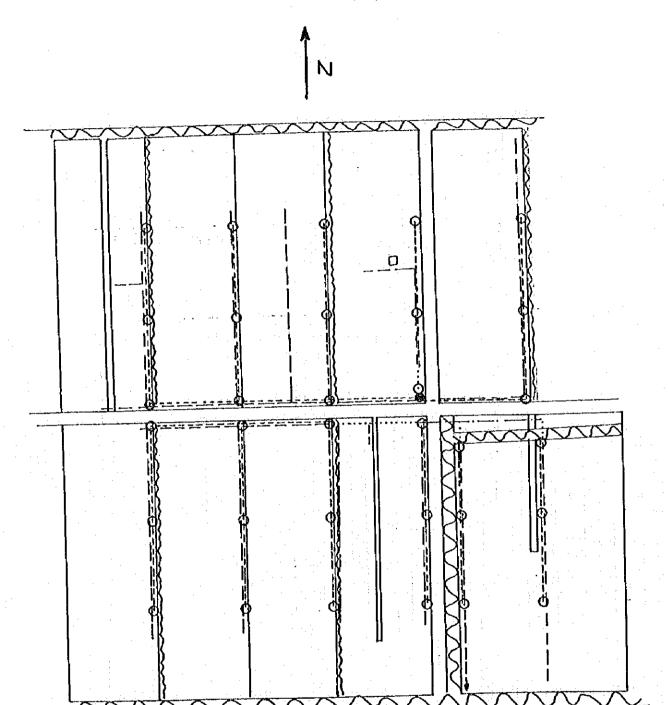




LEGEND	
•	Hydrand
0	Tum-out
	Concrete Canal
	Pipe Line
جت جہ جب	Earth Canal
	Drainage Canal

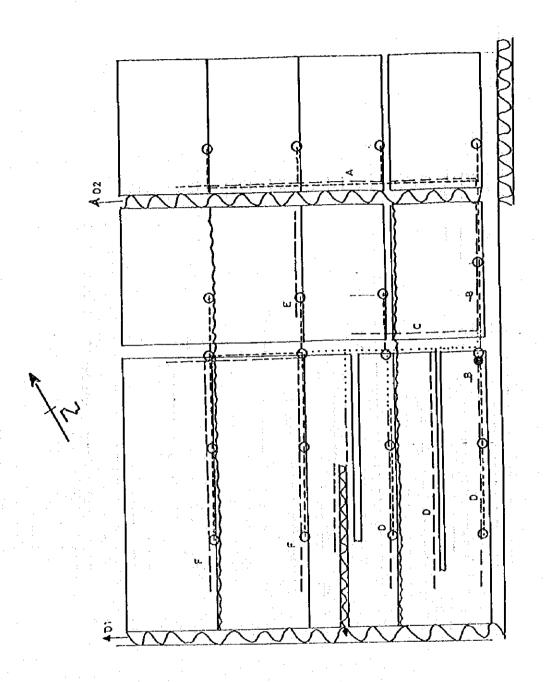
Gross area	7.890 ha
Imig canal	0.089 ha
Drain canal	0.255 ha
Road	0.511 ha
Others	0.000 ha
Net area	7.035 ha
Ratio	0.890

ATILET (1)



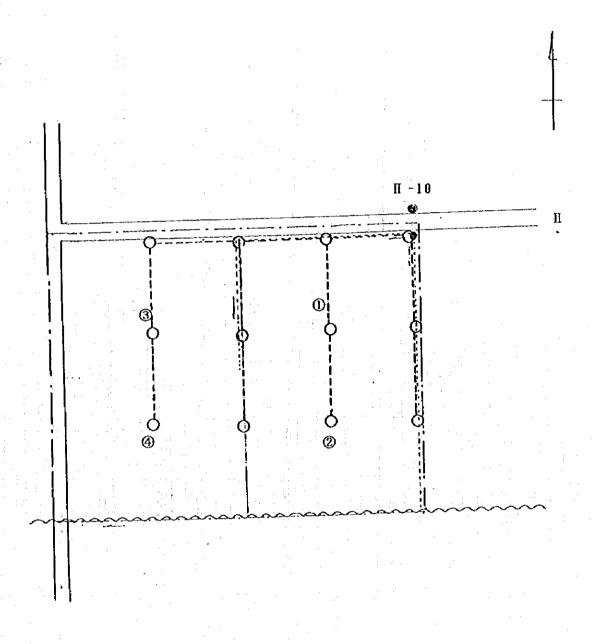
LEGEND	
♦ Hydrand	
0	Turn-out
	Concrete Canal
	Pipe Line
	Earth Canal
	Drainage Canal

Gross area	6.260 ha
Imig canal	0.279 ha
Drain canal	0.275 ha
Road	0.542 ha
Others	0.002 ha
Net area	5.163 ha
Ratio	0.820



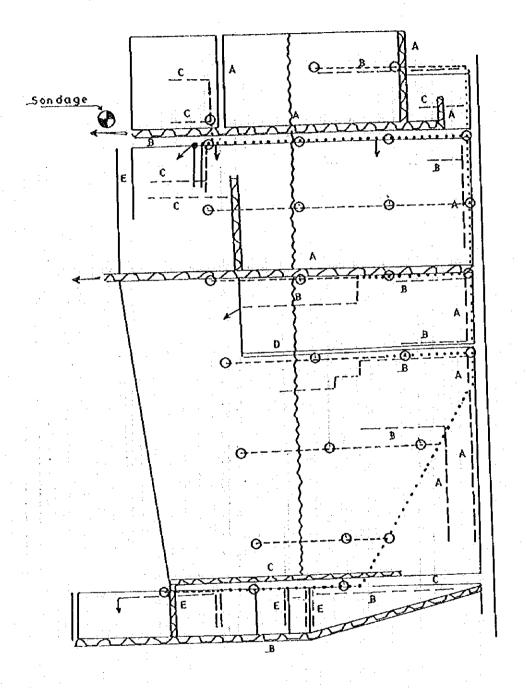
LEGEND	
•	Hydrand
0	Turn-out
	Concrete Canal
	Pipe Line
	Earth Canal
***************************************	Drainage Canal

Gross area	6.590 ha
Inig canal	0.167 ha
Drain canal	0.308 ha
Road	0.399 ha
Others	0.000 ha
Net area	5.716 ha
Ratio	0.870



LEGEND	
• Hydrand	
0	Turn-out
	Concrete Canal
	Pipe Line
	Earth Canal
	Drainage Canal

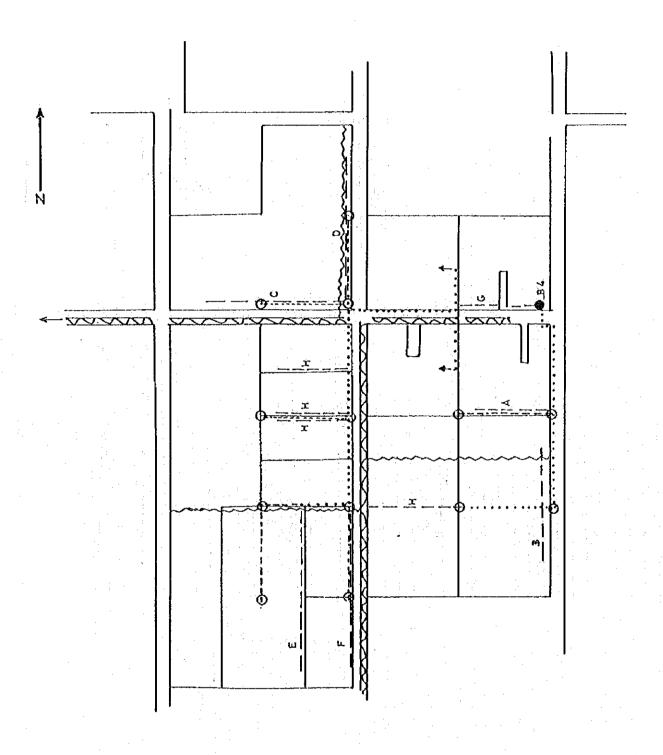
Gross area	3.250 ha
Imig canal	0.050 ha
Drain canal	0.050 ha
Road	0.210 ha
Others	0.000 ha
Net area	2.940 ha
Ratio	0.900



-	
	_
	~
•	
	1
•	4
	N.
	1.7

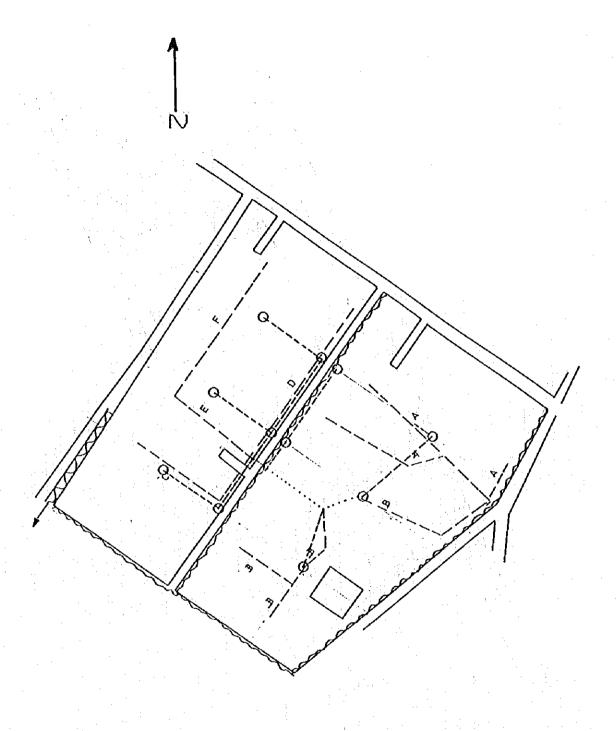
LEGEND	
•	Hydrand
0	Turn-out
	Concrete Canal
	Pipe Line
	Earth Canal
نبسبن	Drainage Canal

Gross area	6.300 ha
Img canal	0.179 ha
Drain canal	0.353 ha
Road	0.442 ha
Others	0.000 ha
Net area	5.326 ha
Ratio	0.850



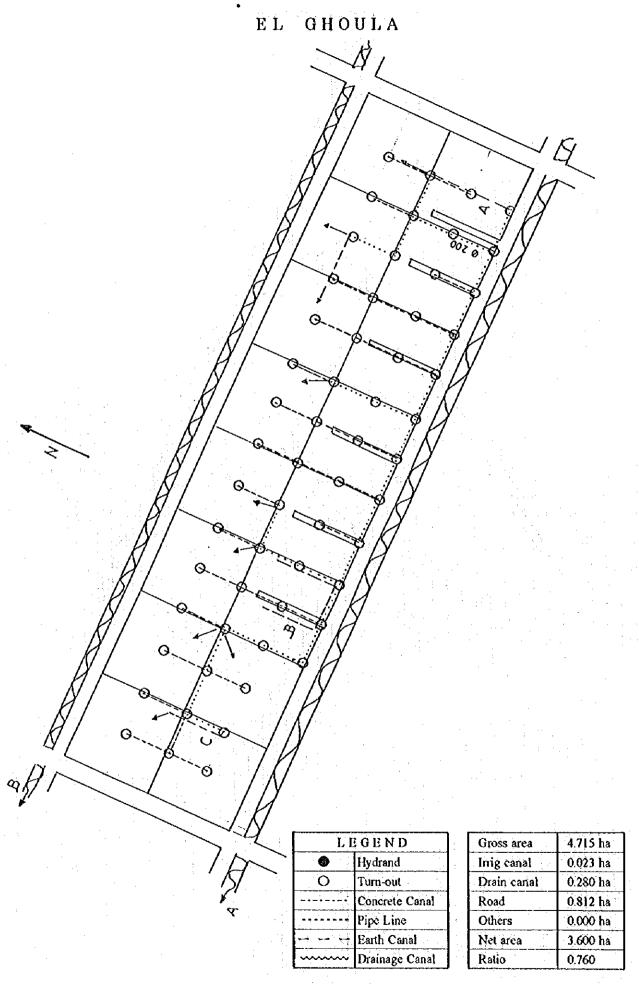
LEGEND	
9	Hydrand
0	Turn-out
	Concrete Canal
	Pipe Line
	Earth Canal
	Drainage Canal

Gross area	4.460 ha
Imig canal	0.083 ha
Drain canal	0.096 ha
Road	0.460 ha
Others	0.000 ha
Net area	3.821 ha
Ratio	0.860

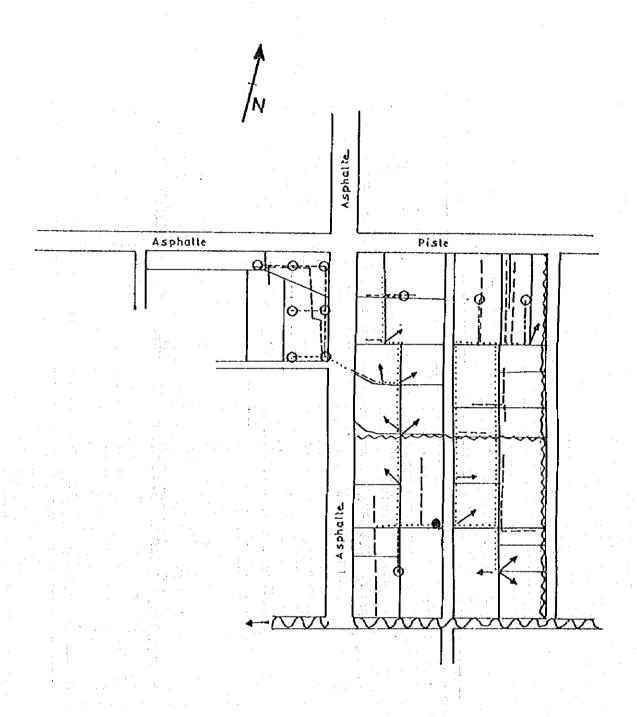


LEGEND	
0	Hydrand
0	Turn-out
4.2.2.4	Concrete Canal
******	Pipe Line
	Earth Canal
~~~~	Drainage Canal

4.076 ha
0.130 ha
0.023 ha
0.192 ha
0.040 ha
3.691 ha
0.910

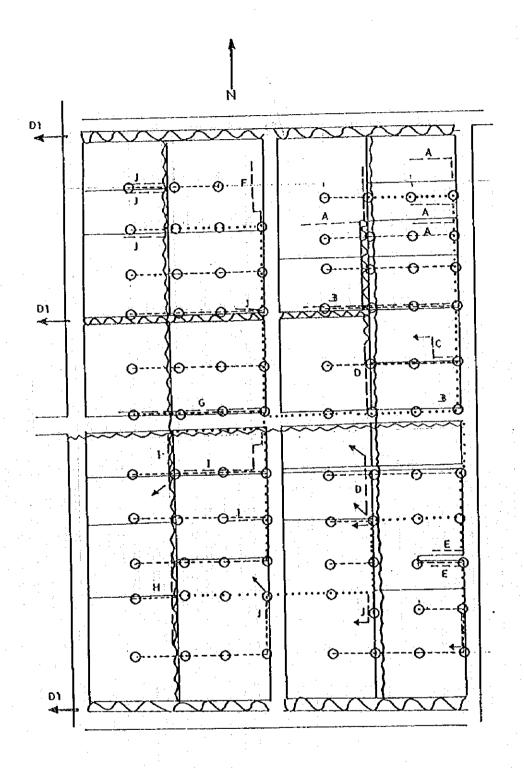


KB - 64



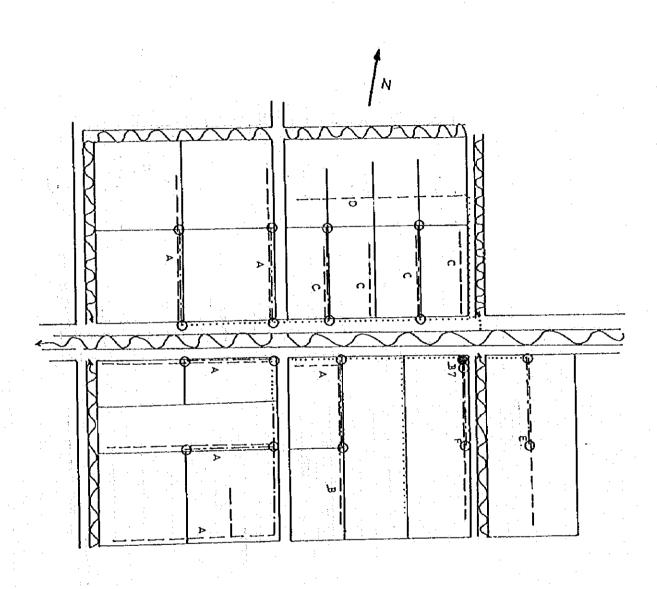
LEGEND	
•	Hydrand
0	Turn-out
Concrete Canal	
	Pipe Line
	Earth Canal
	Drainage Canal

	T
Gross area	2.352 ha
Inig canal	0.091 ha
Drain canal	0.050 ha
Road	0.235 ha
Others	0.000 ha
Net area	1.976 ha
Ratio	0.840



LEGEND	
•	Hydrand
0	Turn-out
	Concrete Canal
	Pipe Line
	Earth Canal
	Drainage Canal

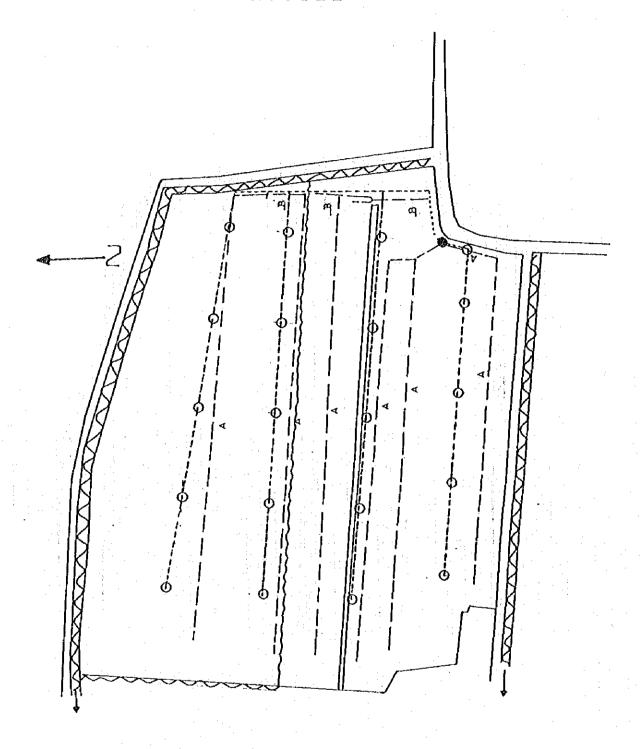
Gross area	6.988 ha
Irrig canal	0.138 ha
Drain canal	0.390 ha
Road	0.848 ha
Others	0.000 ha
Net area	5.613 ha
Ratio	0.800



LEGEND	
•	Hydrand
0	Turn-out
	Concrete Canal
•••••	Pipe Line
	Earth Canal
······	Drainage Canal

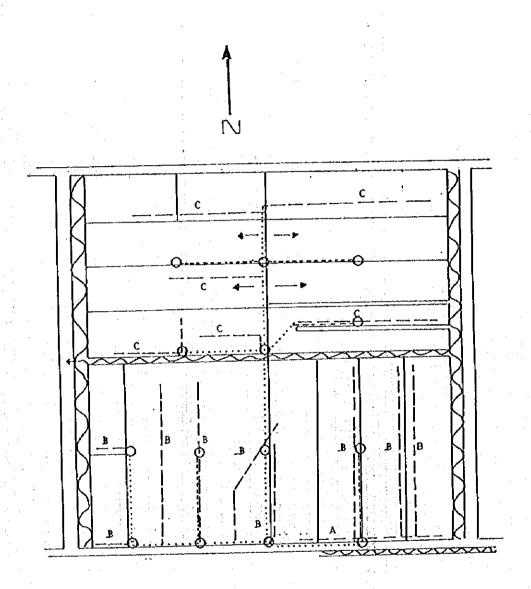
Gross area	5.723 ha
Irrig canal	0.175 ha
Drain canal	0.486 ha
Road	0.585 ha
Others	0.000 ha
Net area	4.477 ha
Ratio	0.780

## NOUIEL



LEGEND	
•	Hydrand
0	Turn-out
	Concrete Canal
	Pipe Line
	Earth Canal
	Drainage Canal

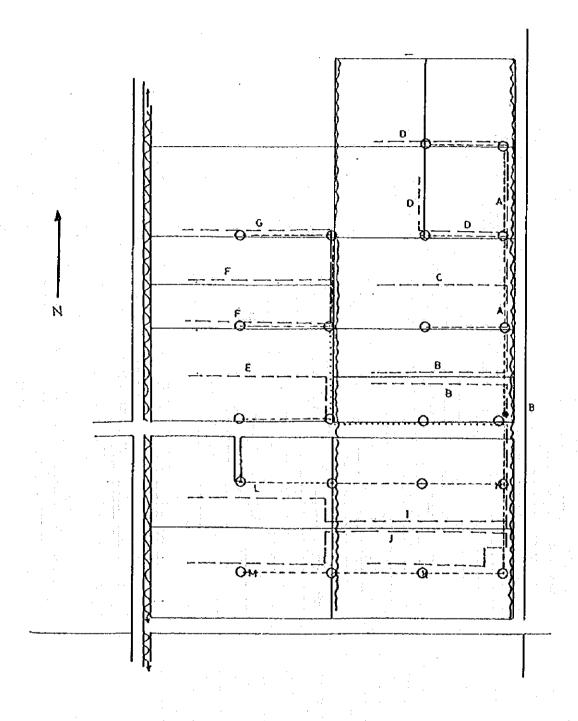
Gross area	6.725 ha
Inig canal	0.279 ha
Drain canal	0.279 ha
Road	0.362 ha
Others	0.000 ha
Net area	5.806 ha
Ratio	0.860



LEGEND	
•	Hydrand
0	Turn-out
	Concrete Canal
	Pipe Line
	Earth Canal
******	Drainage Canal

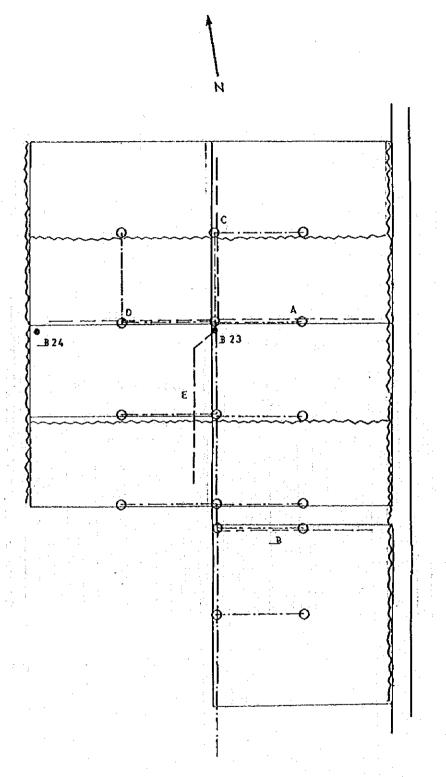
Gross area	4.620 ha
Inig canal	0.146 ha
Drain canal	0.348 ha
Road	0.284 ha
Others	0.000 ha
Net area	3.842 ha
Ratio	0.830

## BOUHAMZA



LEGEND	
•	Hydrand
0	Turn-out
	Concrete Canal
	Pipe Line
	Earth Canal
·····	Drainage Canal

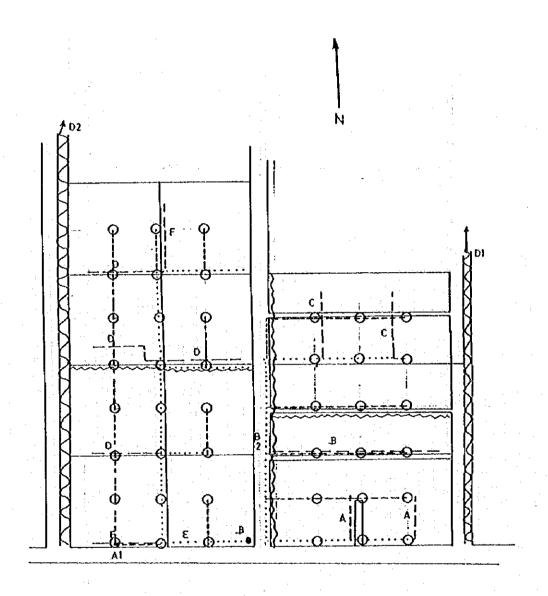
Gross area	6.200 ha
Irrig canal	0.283 ha
Drain canal	0.080 ha
Road	0.395 ha
Others	0.000 ha
Net area	5.442 ha
Ratio	0.880



LEGEND	
0	Hydrand
0	Turn-out
	Concrete Canal
	Pipe Line
	Earth Canal
	Drainage Canal

·	<u> </u>
Gross area	5.255 ha
Irrig canal	0.135 ha
Drain canal	0.000 ha
Road	0.255 ha
Others	0.000 ha
Net area	4.847 ha
Ratio	0.920

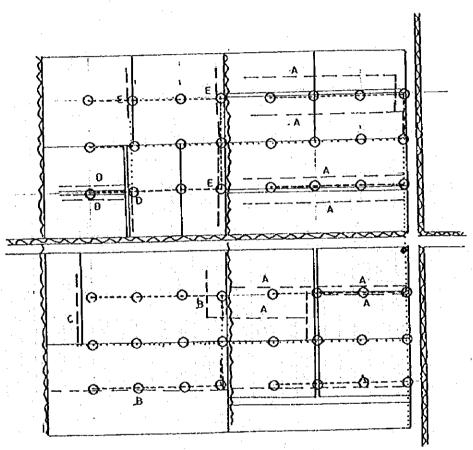
## SAKKOUMA



LEGEND		
<b>3</b>	Hydrand	
0	Turn-out	
	· Concrete Canal	
*****	Pipe Line	
	Earth Canal	
·····	Drainage Canal	

Gross area	4.110 ha
Irrig canal	0.065 ha
Drain canal	0.110 ha
Road	0.605 ha
Others	0.000 ha
Net area	3.330 ha
Ratio	0.810



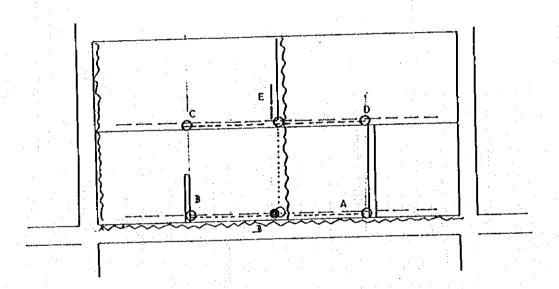


LEGEND	
•	Hydrand
0	Turn-out
	Concrete Canal
	Pipe Line
	Earth Canal
	Drainage Canal

Gross area	4.620 ha
Irrig canal	0.174 ha
Drain canal	0.108 ha
Road	0.353 ha
Others	0.000 ha
Net area	3.986 ha
Ratio	0.860

## DHOMRANA

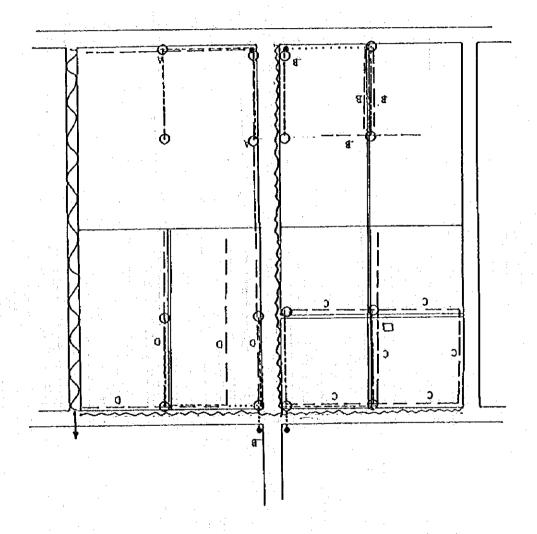




LEGEND	
•	Hydrand
0	Turn-out
	Concrete Canal
	Pipe Line
	Earth Canal
······	Drainage Canal

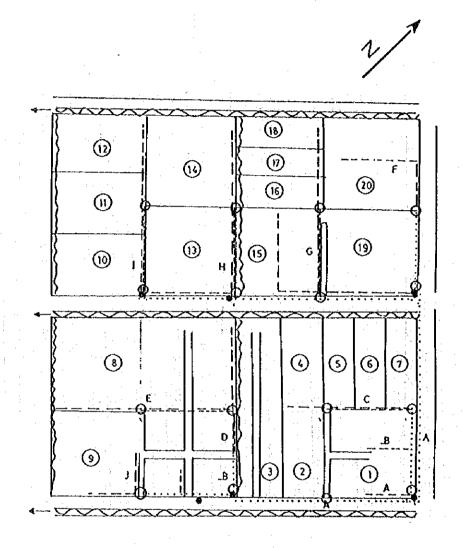
Gross area	2 205 ha
Inig canal	0,075 ha
Drain canal	0.000 ha
Road	0.233 ha
Others	0.000 ha
Net area	1.898 ha
Ratio	0.860

N



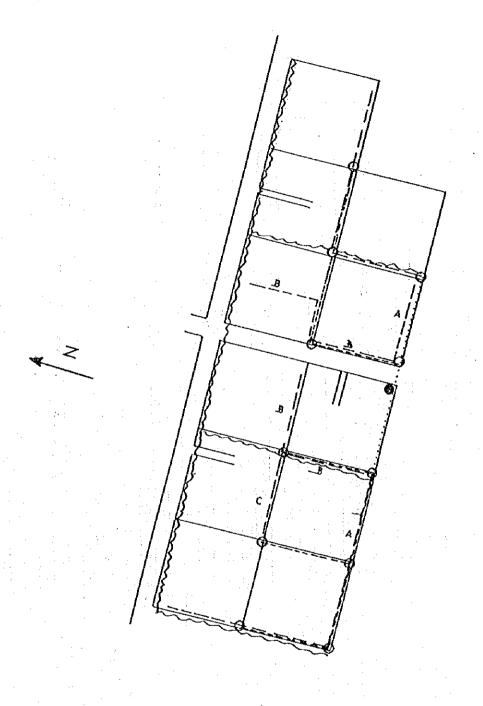
LEGEND	
Hydrand	
0	Turn-out
	Concrete Canal
	Pipe Line
	Earth Canal
	Drainage Canal

Gross area	4.725 ha
Irrig canal	0.165 ha
Drain canal	0.060 ha
Road	0.676 ha
Others	0.003 ha
Net area	3.821 ha
Ratio	0.810



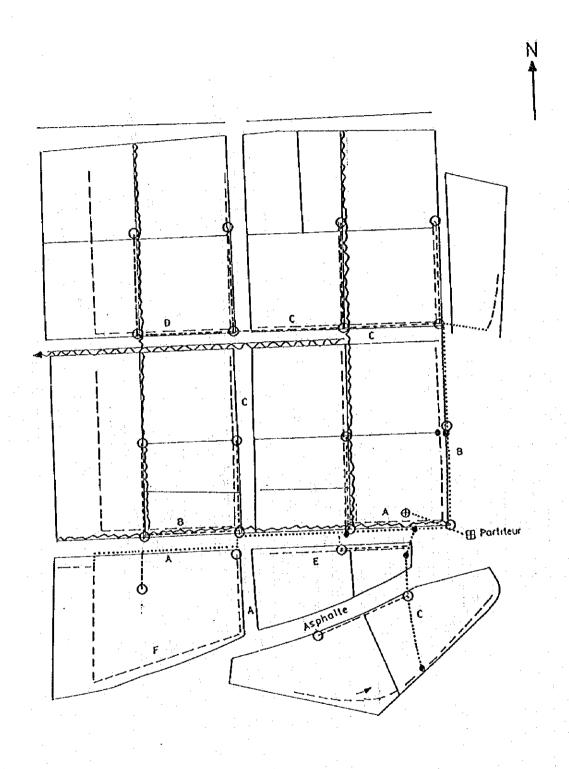
LEGEND	
Hydrand	
0	Turn-out
Concrete Canal	
Pipe Line	
Earth Canal	
Drainage Canal	

Gross area	4.580 ha
Irrig canal	0.205 ha
Drain canal	0.150 ha
Road	0.355 ha
Others	0.156 ha
Net area	3.714 ha
Ratio	0.810



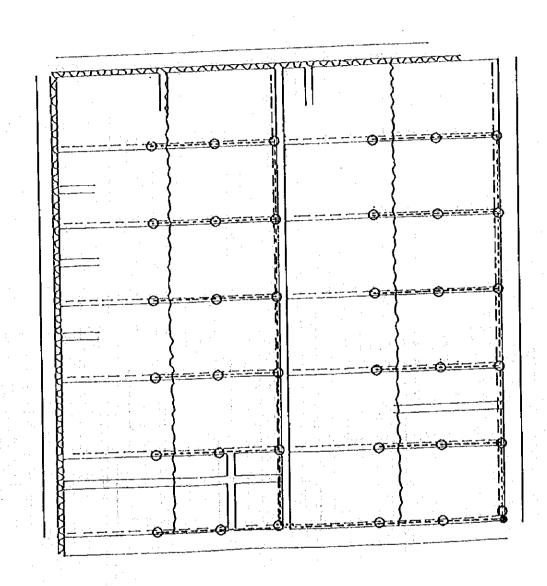
LEGEND	
● Hydrand	
O Turn-out	
Concrete Canal	
Pipe Line	
Earth Canal	
	Drainage Canal

3.005 ha
0.079 ha
0.000 ha
0.255 ha
0.000 ha
2.671 ha
0.890



LEGEND	
Hydrand	
0	Tum-out
	Concrete Canal
	Pipe Line
مَنِهُ مِن مِن	Earth Canal
mmin	Drainage Canal

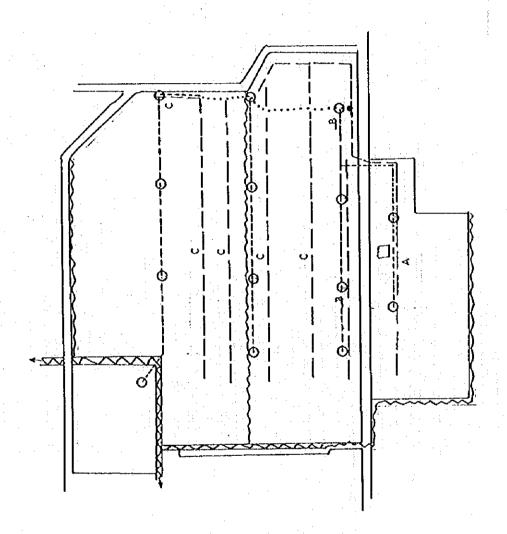
848 ha
.281 ha
080 ha
.913 ha
000 ha
.573 ha
810



LEGEND	
•	Hydrand
0	Turn-out
	Concrete Canal
	Pipe Line
	Earth Canal
······	Drainage Canal

Gross area	6.650 ha
Inig canal	0.396 ha
Drain canal	0.194 ha
Road	0.500 ha
Others	0.064 ha
Net area	5.496 ha
Ratio	0.830

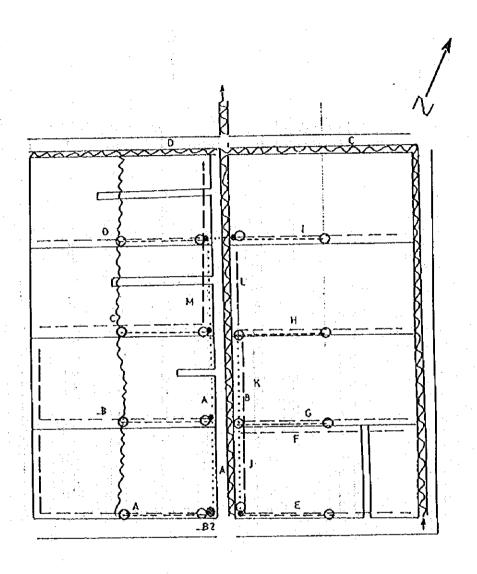




LEGEND	
•	Hydrand
0	Turn-out
	Concrete Canal
	Pipe Line
4	Barth Canal
	Drainage Canal

Gross area	4.168 ha
Inig canal	0.193 ha
Drain canal	0.043 ha
Road	0.151 ha
Others	0.005 ha
Net area	3.777 ha
Ratio	0.910

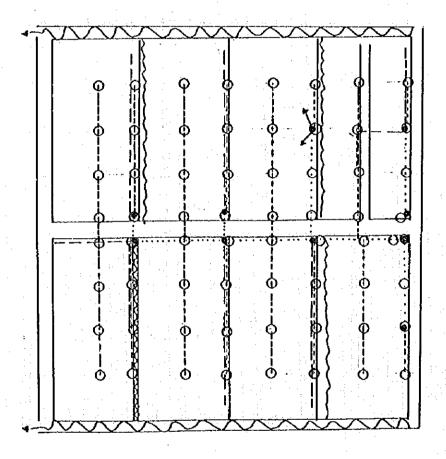
## BECHNI (2)



LEGEND	
•	Hydrand
0	Turn-out
	Concrete Canal
	Pipe Line
	Earth Canal
بسبسن	Drainage Canal

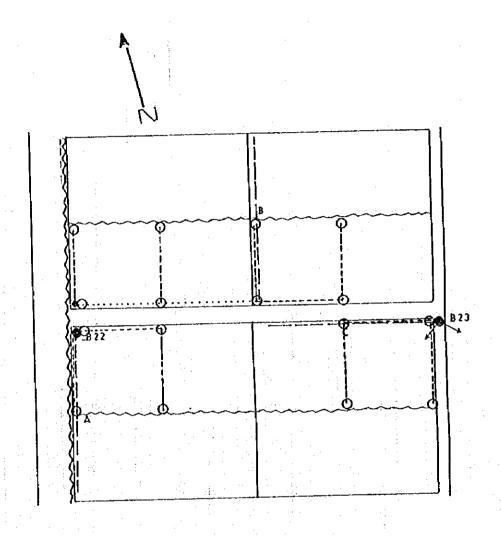
Gross area	4.464 ha
lnig canal	0.278 ha
Drain canal	0.167 ha
Road	0.350 ha
Others	0.060 ha
Net area	3.608 ha
Ratio	0.810





LEGEND	
. \varTheta	Hydrand
0	Turn-out
	Concrete Canal
	Pipe Line
	Earth Canal
······	Drainage Canal

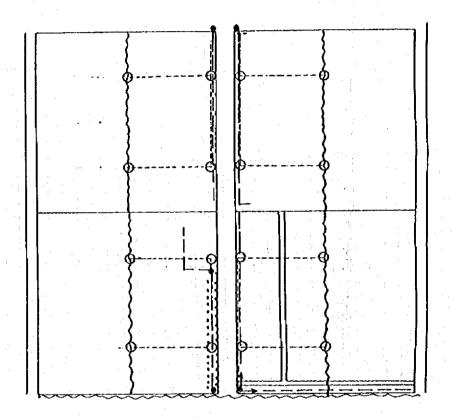
Gross area	4.730 ha
Irrig canal	0.117 ha
Drain canal	0.250 ha
Road	0.468 ha
Others	0.000 ha
Net area	3.894 ha
Ratio	0.820



LEGEND	
•	Hydrand
0	Turn-out
4.4.4.4	Concrete Canal
	Pipe Line
	Earth Canal
· · · · · · · · · · · · · · · · · · ·	Drainage Canal

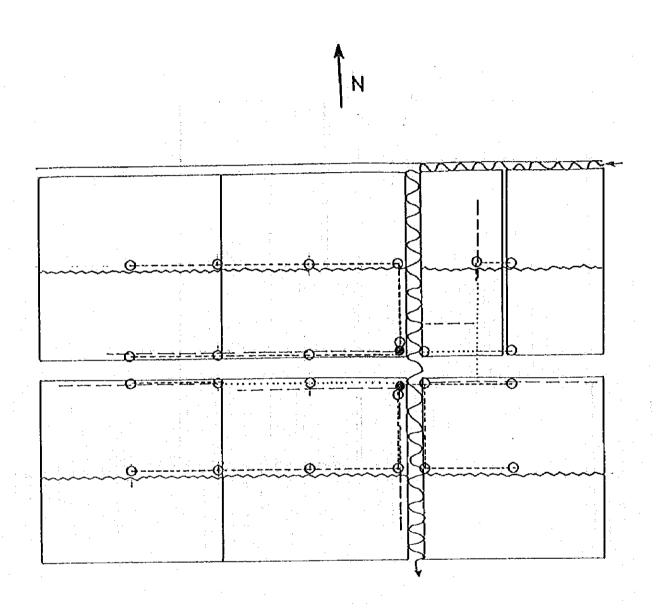
Gross area	4.000 ha
Inig canal	0.063 ha
Drain canal	0.000 ha
Road	0.460 ha
Others	0.000 ha
Net area	3.477 ha
Ratio	0.870

N



LEGEND	
•	Hydrand
0	Turn-out
	Concrete Canal
•••••	Pipe Line
	Earth Canal
	Drainage Canal

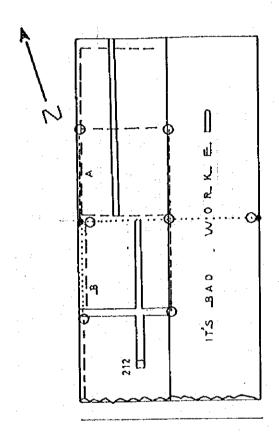
Gross area	4.000 ha
Irnig canal	0.092 ha
Drain canal	0.000 ha
Road	0.500 ha
Others	0.000 ha
Net area	3.408 ha
Ratio	0.850



LEGEND	
•	Hydrand
0	Turn-out
	Concrete Canal
	Pipe Line
	Earth Canal
أفسست	Drainage Canal

Gross area	6.000 ha
Irrig canal	0.190 ha
Drain canal	0.184 ha
Road	0.300 ha
Others	0.000 ha
Net area	5.326 ha
Ratio	0.890

## TARFAYET ELMA



LEGEND		
•	Hydrand	
0	Turn-out	
	Concrete Canal	
	Pipe Line	
	Earth Canal	
······	Drainage Canal	

	and the second second	
Gross area	2.050 ha	
Irrig canal	0.076 ha	
Drain canal	0.000 ha	
Road	0.050 ha	
Others	0.054 ha	
Net area	1.870 ha	
Ratio	0.910	