

Appendix 18

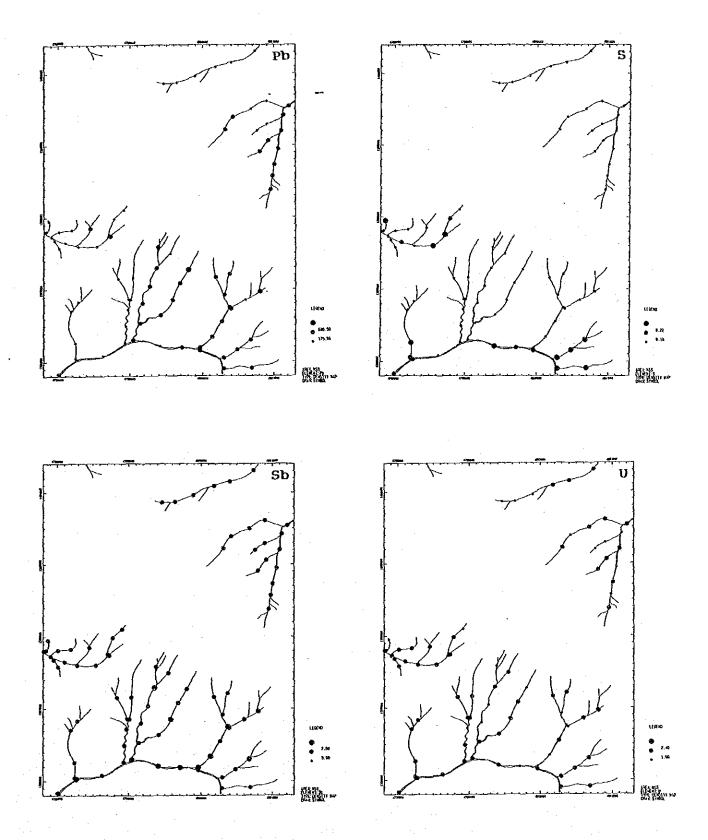
Mantri area: distribution map of element for stream sediments




Mantri stream sediments (B)



Mantri stream sediments (B)



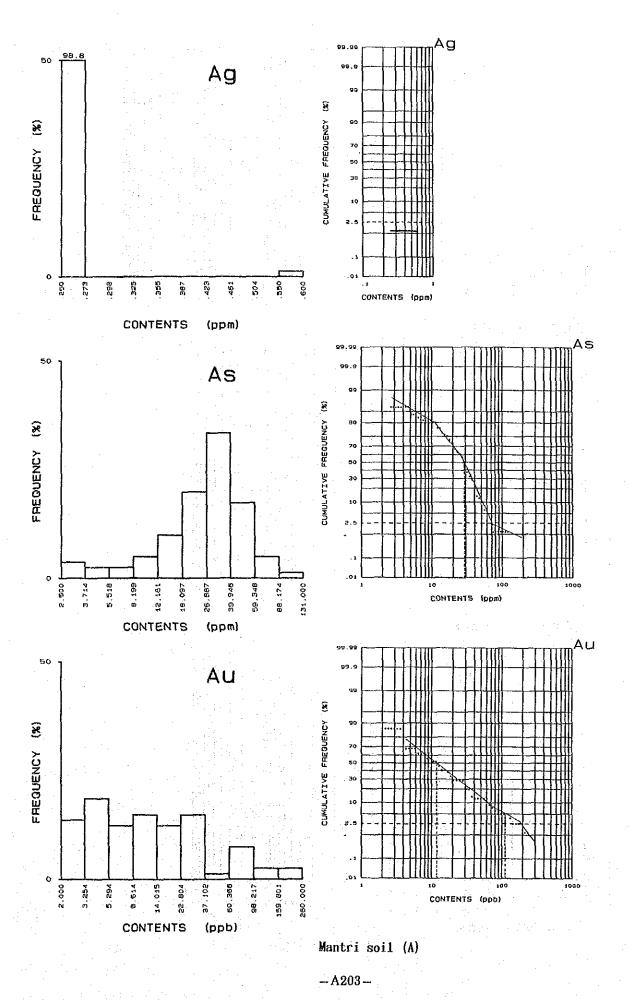
Mantri stream sediments (B)

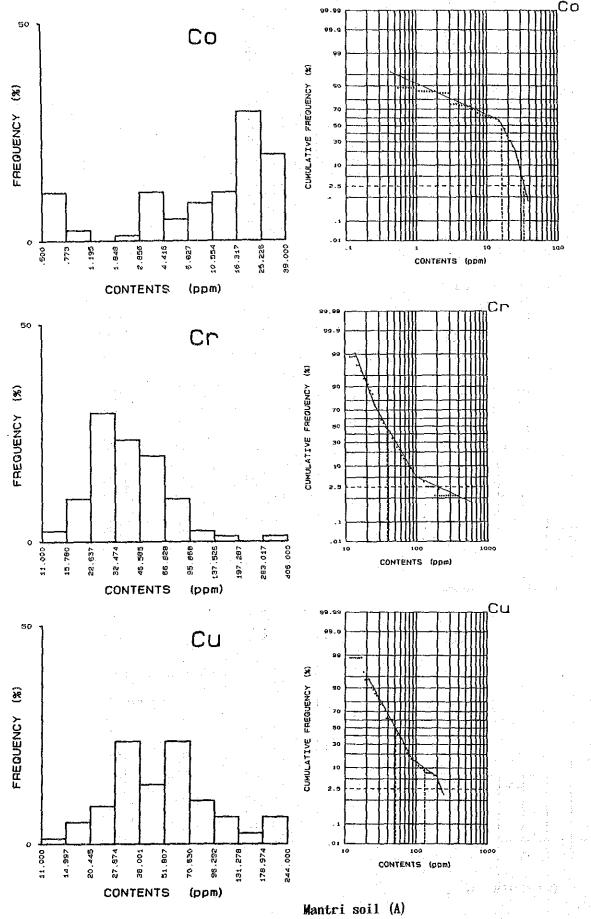


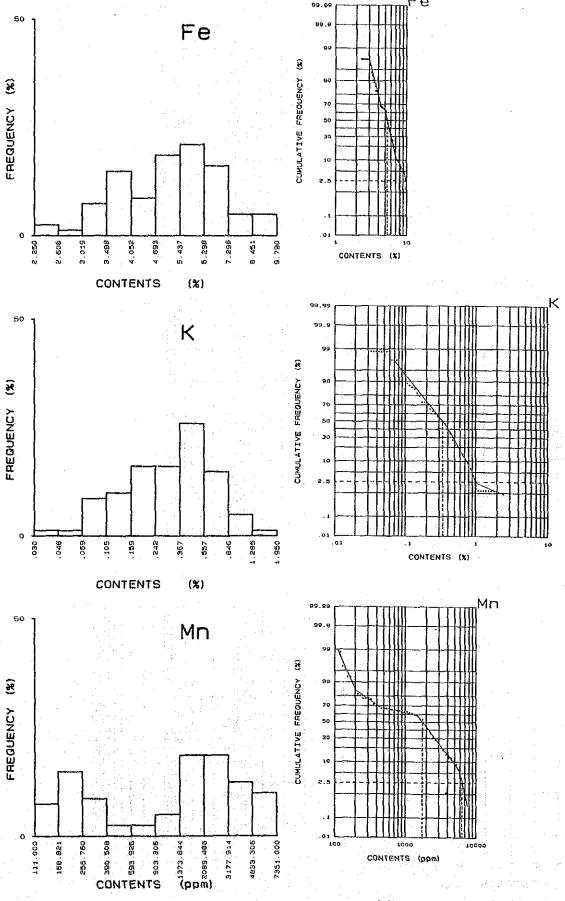
Mantri stream sediments (B)

Appendix 19

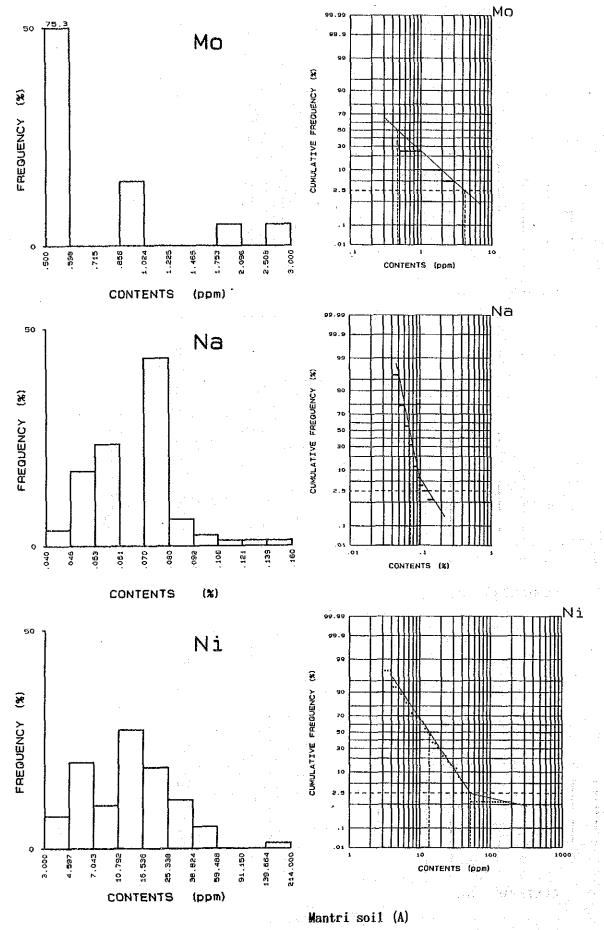
Mantri area: histograms of element for soil



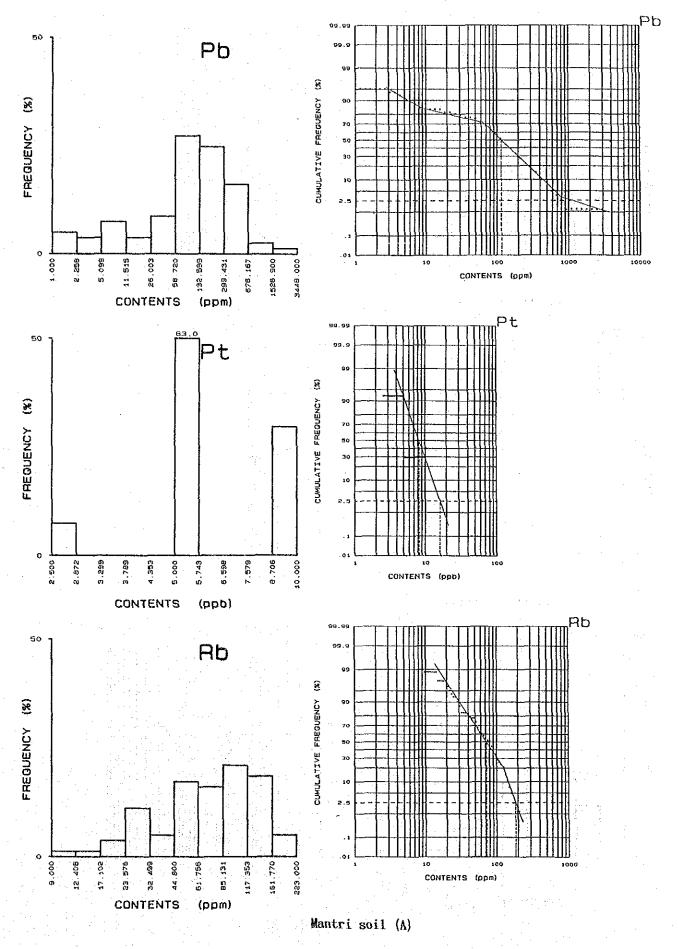




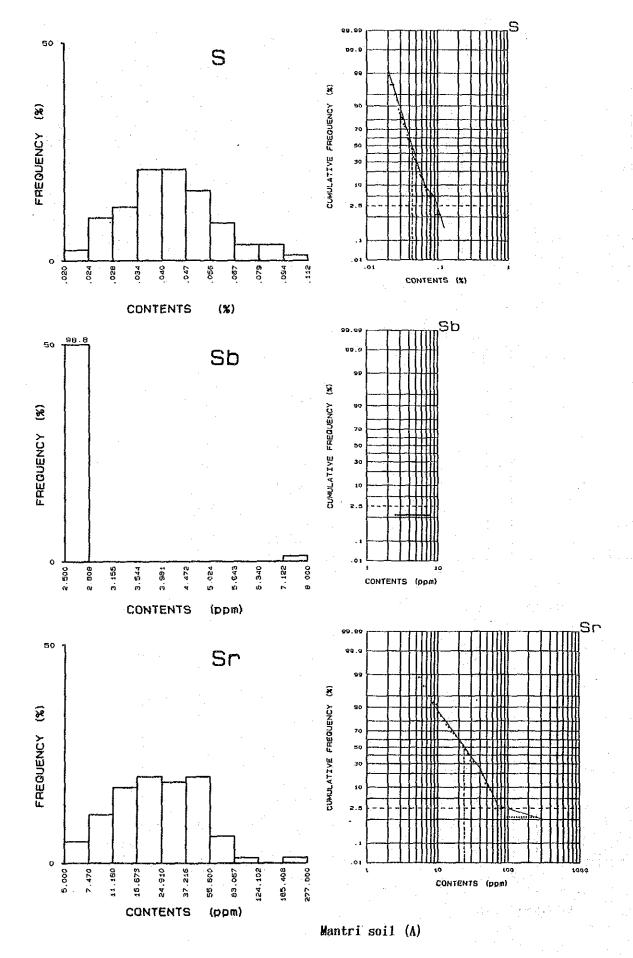
Mantri soil (A)



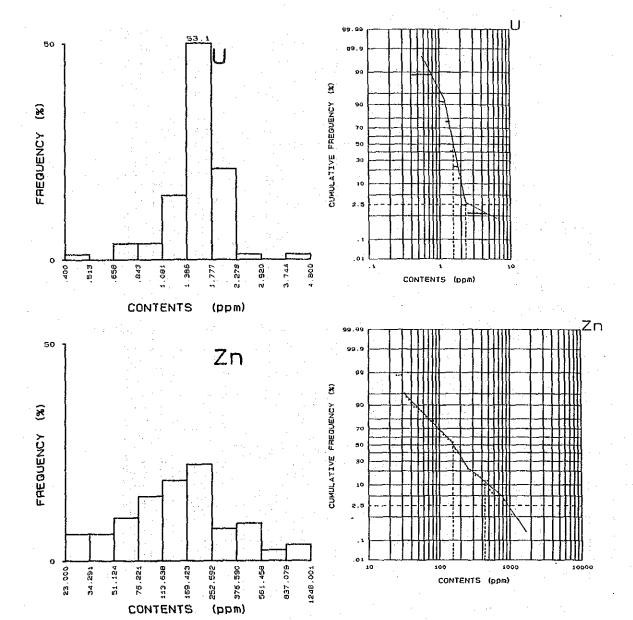
-A206-

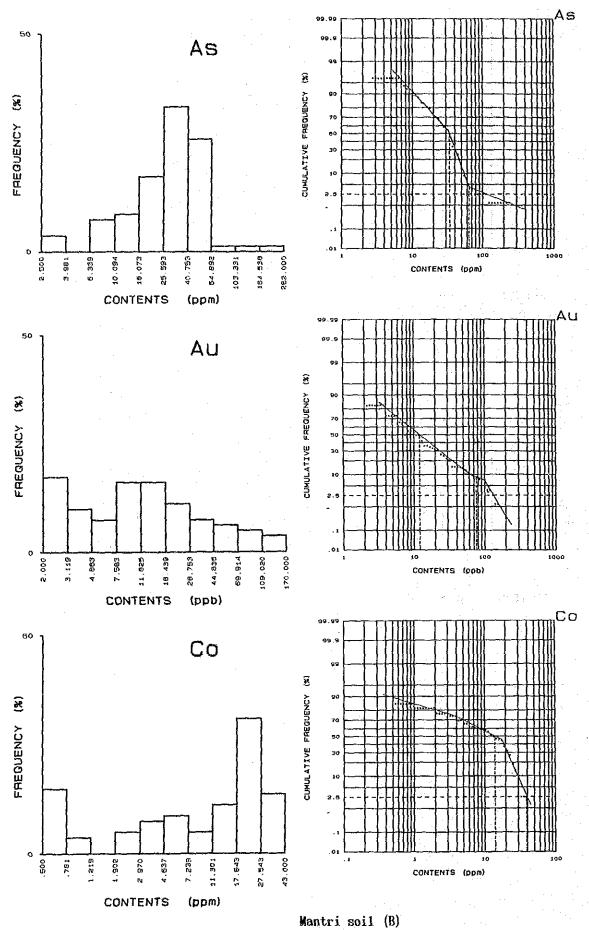


-A207-

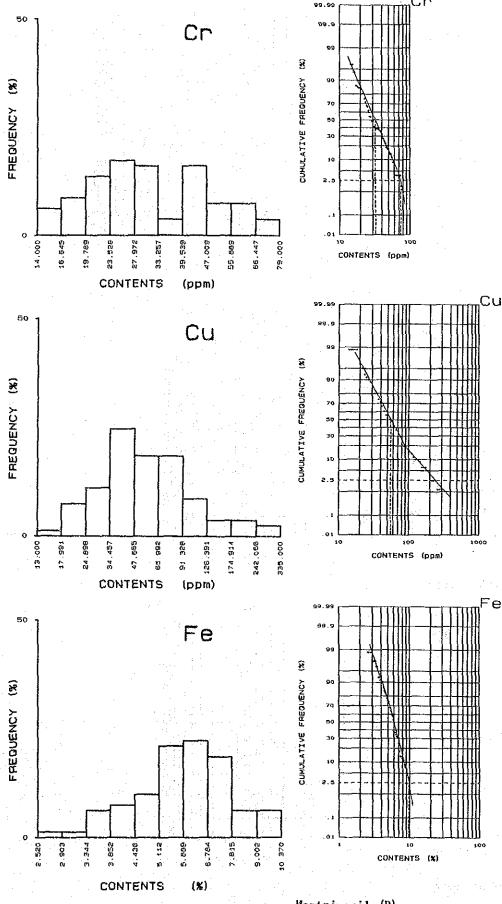


-A208-



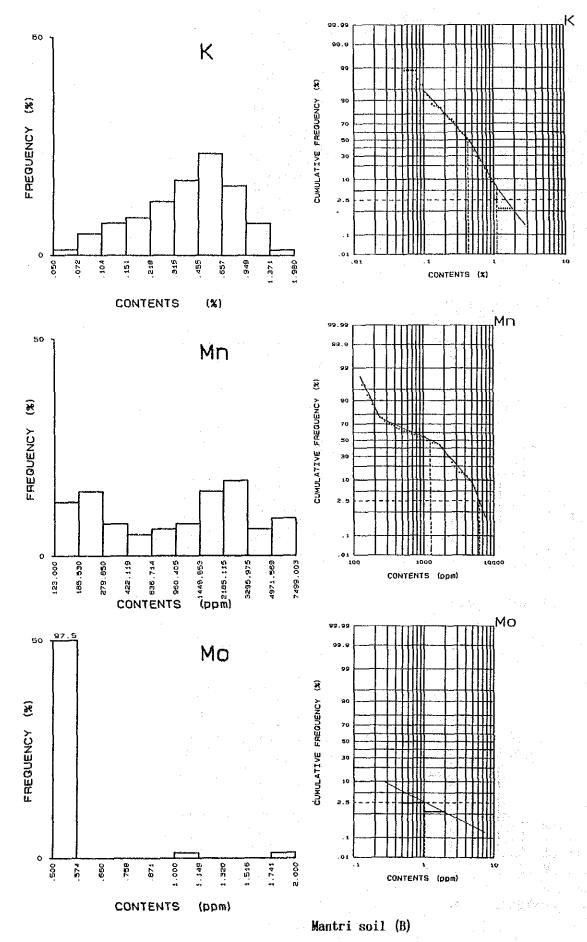


MGIIOII BUII

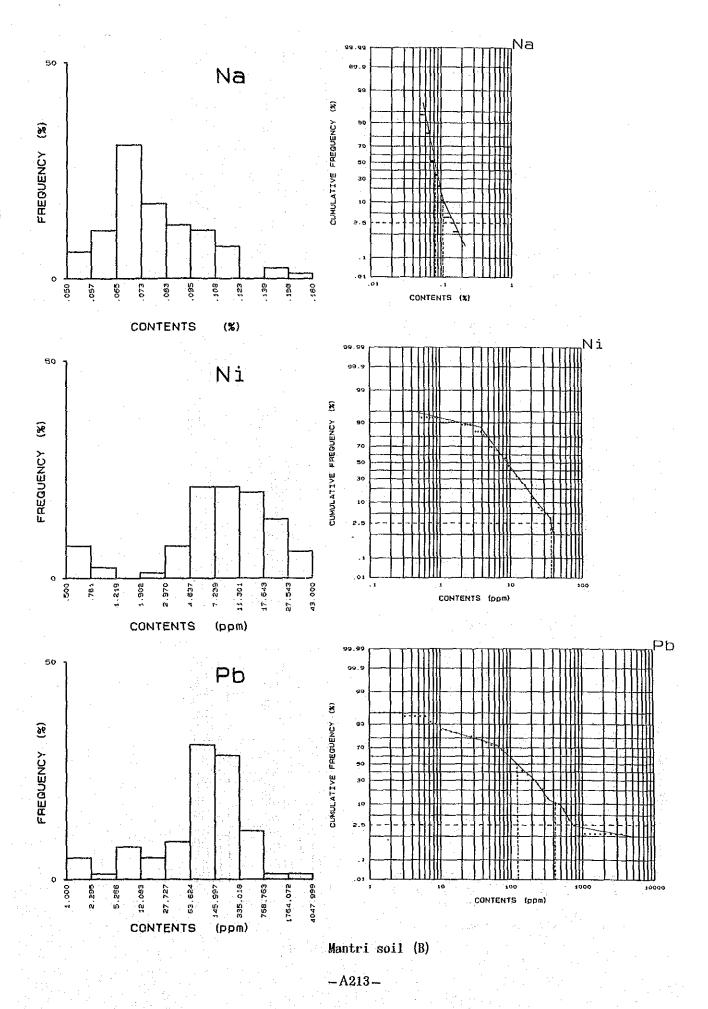


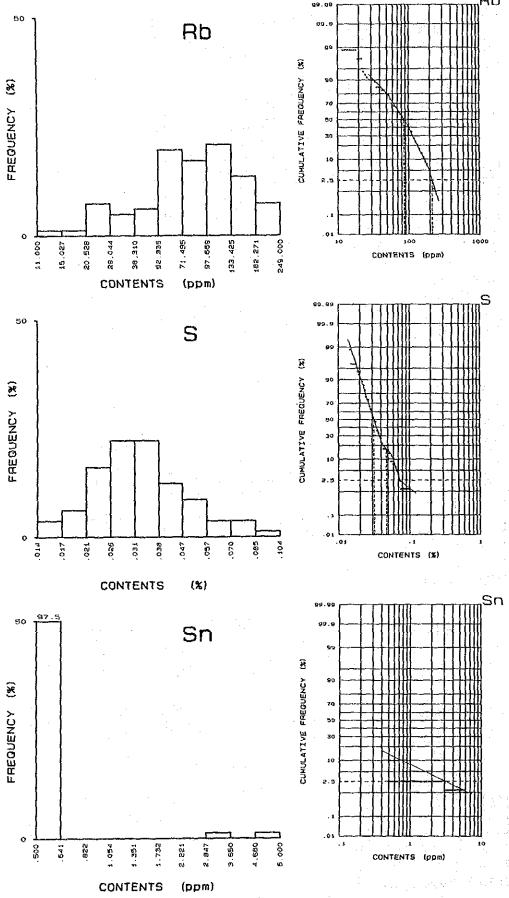
Mantri soil (B)

-A211-

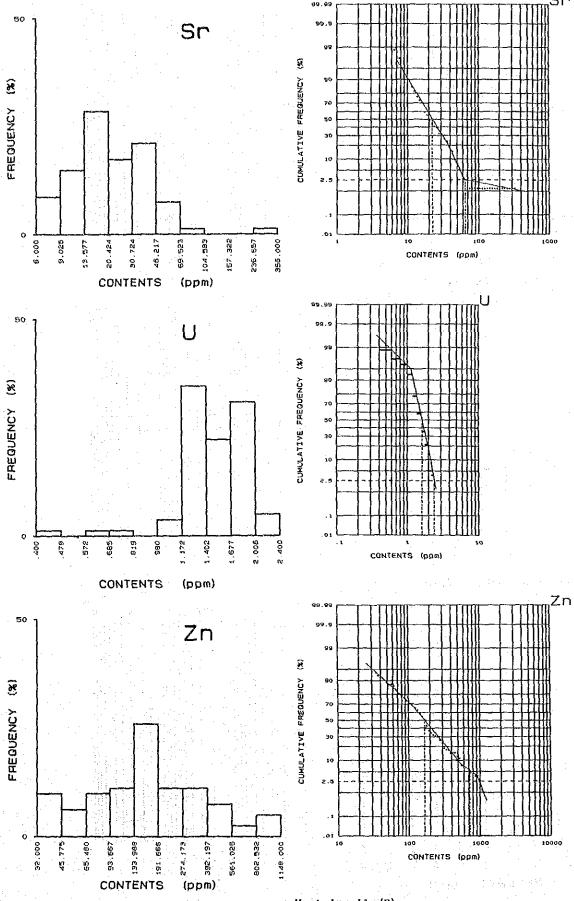


-- A212-

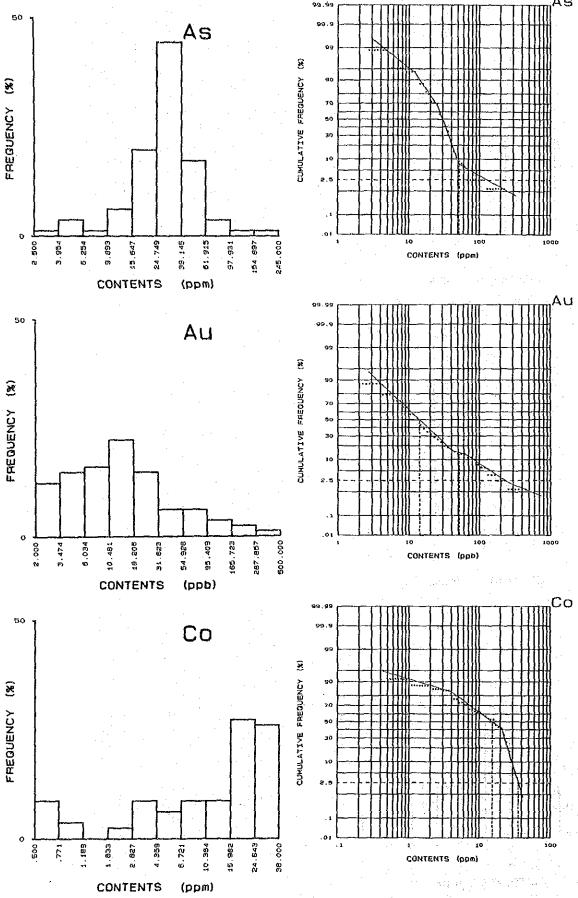




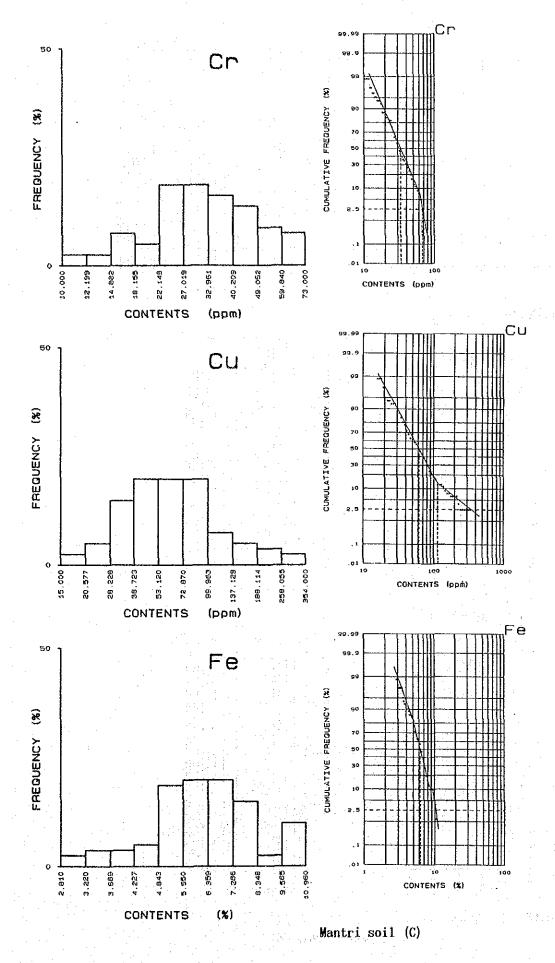
Mantri soil (B)



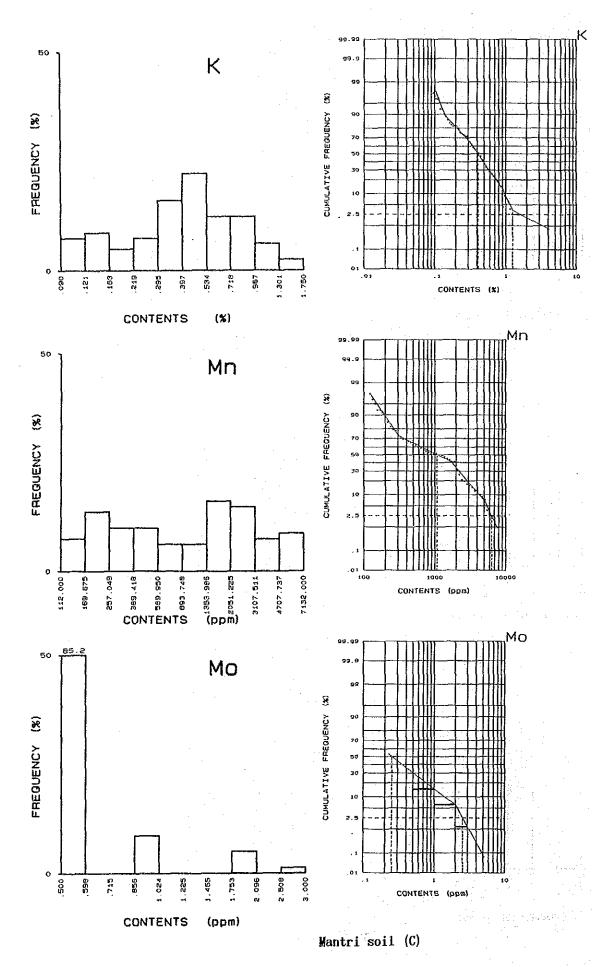
- Mantri soil (B)



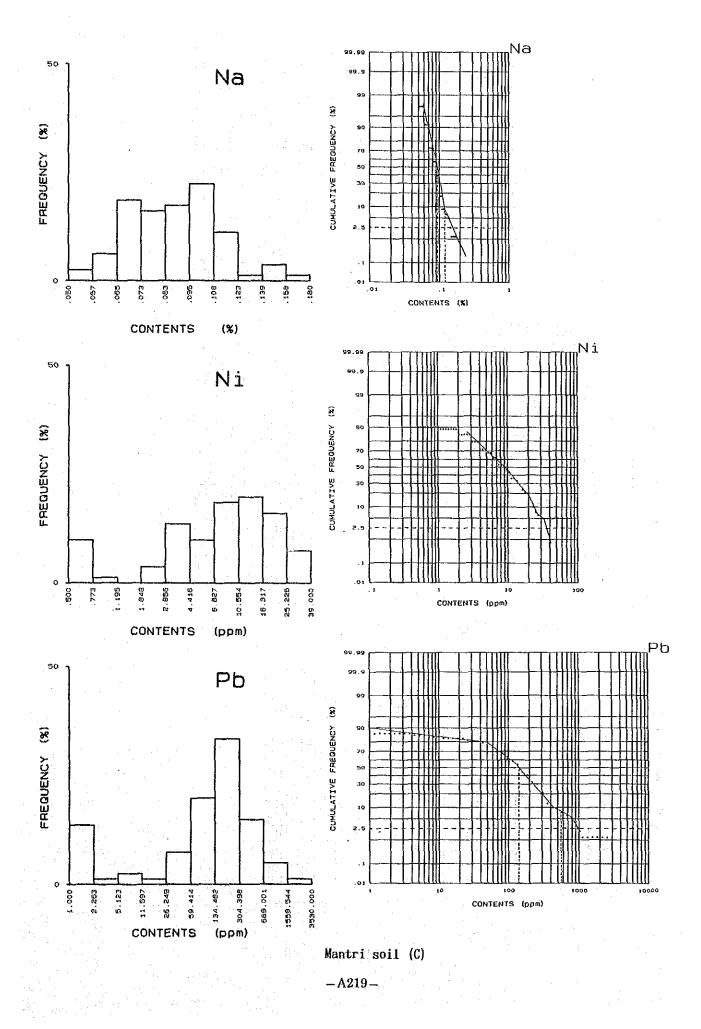
Mantri soil (C)

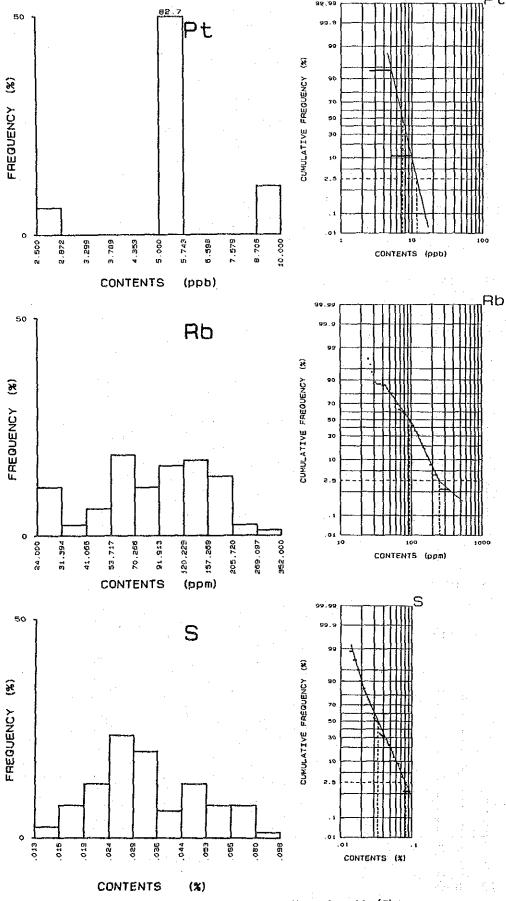


-A217-

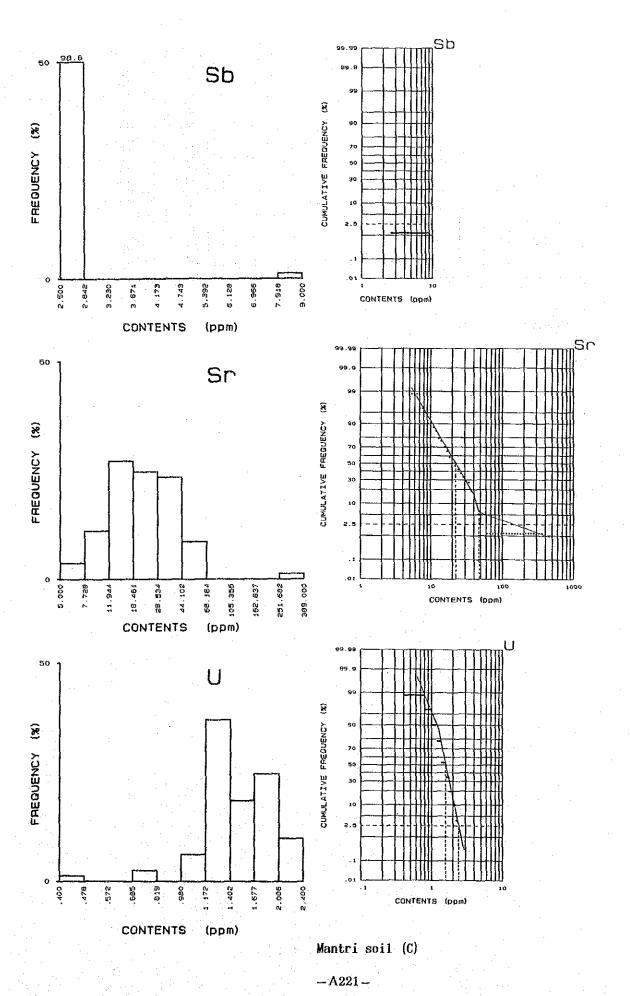


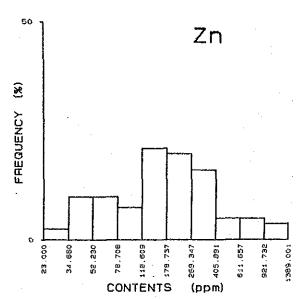
-A218-

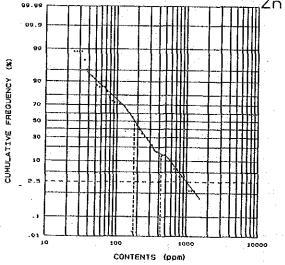




Mantri soil (C)









Appendix 20

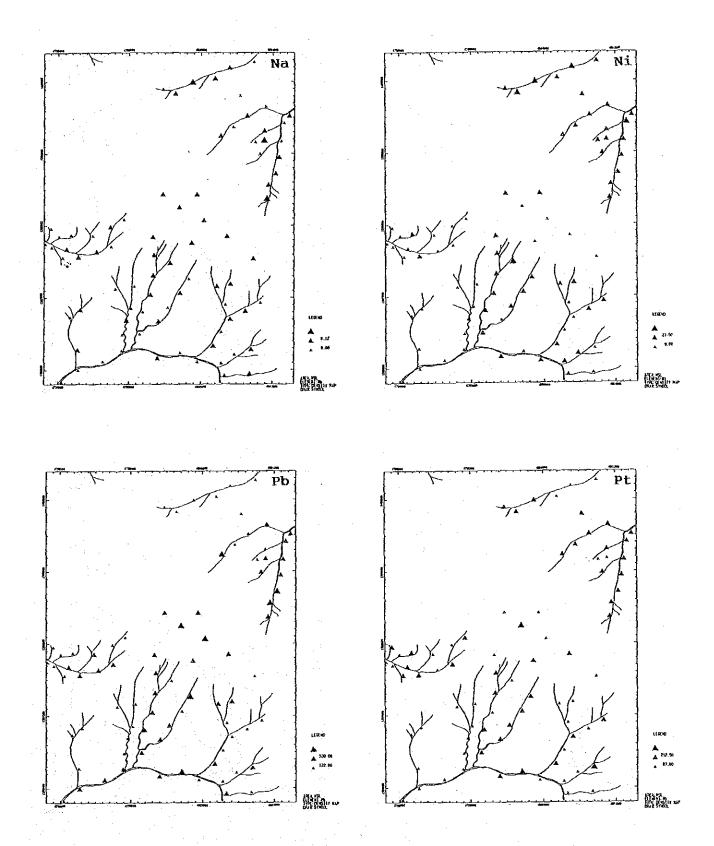
Mantri area: distribution map of element for soil




Mantri soil (B)



Mantri soil (B)



Mantri soil (B)



Mantri soil (B)

