CHAPTER 1 APPENDICIES FOR FINAL REPORT VOLUME 1

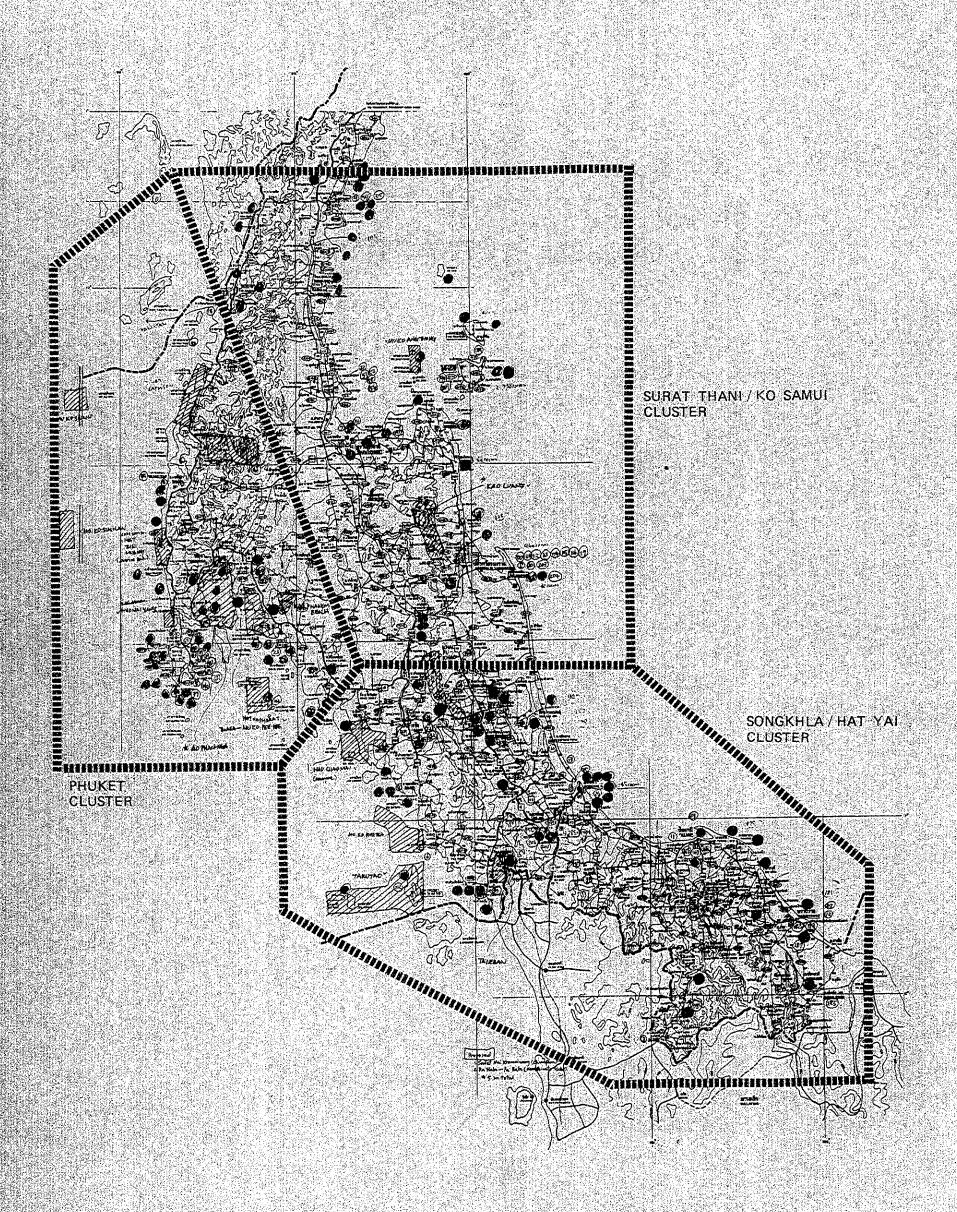
This Chapter provides detailed information and reference data of the Part-I Study for the bases of the Physical, Market, Promotion, Environment and Economic Study, and will be reinforced for Volume 1; Southern Thailand.

CHAPTER 1 APPENDICIES FOR FINAL REPORT VOLUME 1

| 1.3.2 TOURISM ATTRACTIONS | |
|--|-------|
| 1.3.3 TOURISM MARKET AND PROJECTION | 9 |
| 1.3.4 REGIONAL TOURISM STRUCTURE | 23 |
| 1.3.5 TRANSPORT NETWORK | 27 |
| 1.3.6 ENVIRONMENTAL CONSIDERATIONS ON BEACH RESORT | |
| DEVELOPMENT | |
| 1.3.7 TOUR PACKAGE AND TOURISM PROMOTION | 41 |
| 1.3.8 ECONOMIC IMPACTS AND DEVELOPMENT | |
| OPPORTUNITIES | 49 |
| 1.4.1 DEVELOPMENT GUIDELINE FOR PHUKET CLUSTER | ž57 |
| 1.4.2 DEVELOPMENT GUIDELINE FOR SURAT THANI CLUSTER | 65 |
| 1.4.3 DEVELOPMENT GUIDELINE FOR SONGKHI A/HAT YALCI USTE | -A 75 |

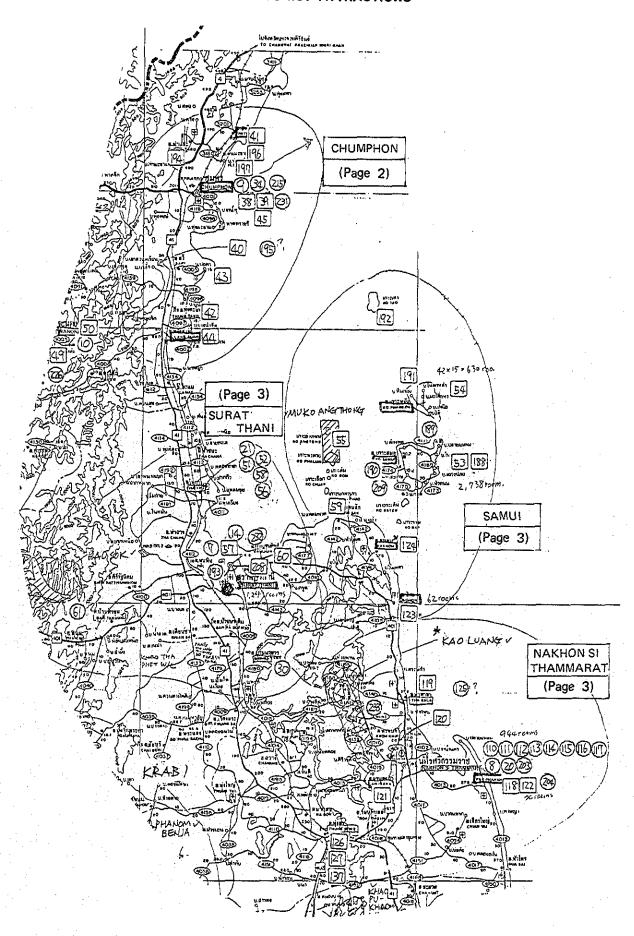
1.3.2 TOURISM ATTRACTIONS

FIG. 1-1 TOURIST ATTRACTIONS IN SOUTHERN REGION



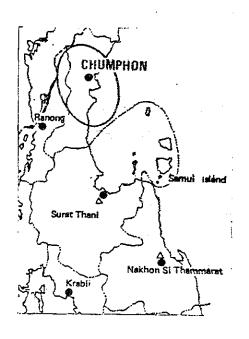
1. SURAT THANI/KO SAMUI CLUSTER

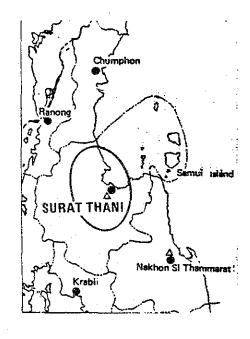
FIG. 1-2 SURAT THANI/KO SAMUI TOURIST ATTRACTIONS

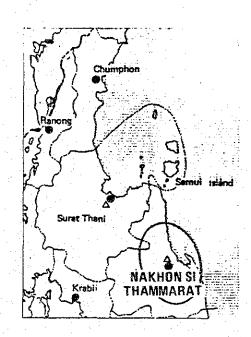


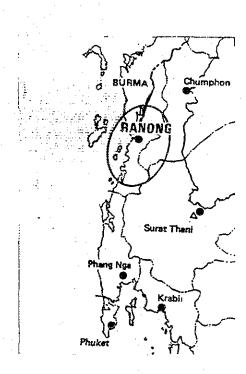
1.1 CHUMPHON

- 9 Sat Duan Sip Festival (Eap-Song Ta-Yai)
- 34 Coffee product
- 38 Mouth of Chumphon River
- 39 Sai-ree Beach shrine, garden
- 40 Kapaw Waterfall Forest Park at Salui Sub-District, Tha Sae District
- 41 Thung Wua Laen Bay beach/Bungalow
- 42 Arunothai Beach in Thung Tako Sub-District
- 43 Lanka Chiu Island, Bird's Nest Island and beautiful natural islands
- 44 Khao Ngern Cave in Lang Suan District and Khao Krieb Cave
- 45 Suwan Cave, Kralat Cave, Khun Krathing Cave and Khoram Cave in Muang District
- 194 Rab Ro Cave in Tha Sae District
- 195 Nam Tok Kra Pho National Park at Tambon Salui
- 196 Ao Phanang Tak and Ao Thung Wua Laen beaches in Pathiu District
- 197 Laem Thaen in Phthiu District
- 198 Ao Thap small fishing village and spot where Japanese entered Thailand during the Second World War
- 215 Bird's Nest Soup
- 231 Parading of Lork Buddha statue (Hephra) and boat racing









1.2 SURAT THANK

- Chak Phra Festival
- 14 Sea Food, esp. Big Oyster in Kanchanadit
- 21 Phumriang fabric in Chaiya District
- 30 Rong Rien species rambutan at Ban Na San
- Phra Boromthat Chaiya an ancient Pagoda at Wat Phrathat in Chaiya District housing Lard 51 Buddha relies. Reclining Buddha
- Suan Mokkha Phalaram meditation place, teaching pavilion, paintings and rooms 52
- <u>53</u> Lamai and Chaweng beaches in Samui District
- <u>54</u> Ko Pha-ngan
- <u>55</u> Ang Thong (Golden Bowl) Marine National Park and oysters
- Wat Wiang Sa, Wat Long and Wat Kaeo in Chaiya District 56
- Khao Tha Petch Arboretum panorama <u>57</u>
- Phumriang Village hand woven silk 58
- <u>59</u> Don Sak seashore
- <u>60</u> Wiphawadi Waterfall
- <u>61</u> Chulan Dam
- <u> 188</u> Hin Lat and Na Muang Waterfalls in Samui District
- 189 Buddha on Fan isle in Samui District
- 190 Na Thon in Samui District
- Than Sadet Waterfall in Ko Pha-ngan 191
- 192 Ko Tao scuba diving
- 193 Boat race on the Ta Pi River
- 208 Phra That Kao Tha Phet panorama to Surat Thani
- Buffalo fighting on Ko Samui 209
- 232 Rambutan fair

1.3 NAKHON SI THAMMARAT

- 8 Sat Duan Sip Festival (Rap-Song Ta-Yai)
- Pha Yak (a special design hand woven fabric), Yan Liphao wicker ware, Bamna trunk rope 20 products, rattan ware, silverware and lacquer ware
- 110 Wat Phra Mahathat with Museum, Reclining Buddha 1/
- 111 Phra Vihara Luang sanctuary or Vihara
- 112 Old city wall
- 113 Phra Buddha Sihing Tower
- Giant Swing and Branman Temple 114
 - Phra Isuan Tower 115
- 116 Sword Washing Pond
- Sala Pradoo Hok pavilion 117
- <u>118</u> Pak Phanang seaside resort
- <u>119</u> Pak Phaying beach in Tha Sala District
- <u>120</u> Phrom Lok and Nam Tok waterfalls at Nam Tok Ka Rom <u>121</u> Karoam Waterfall in Lan Saka District
- 122 Laem Talumphuk cape in Pak Phanang District <u>123</u> Hin Ngam beach in Pak Nam Si Chon
- Khanom beach 124
- <u>125</u> Sa Bua beach
- <u>126</u> Talod cave in Tung Song District
- 127 Tok Yoang waterfall in Tung Song District
- 203 City Pillar (San Phra Sua Muang) Chinese Temple
- 204 Laem Talum Phuk where Buddhism was first introduced to the Srivichaya Empire
- <u>233</u> Krung Ching waterfall

2. PHUKET CLUSTER

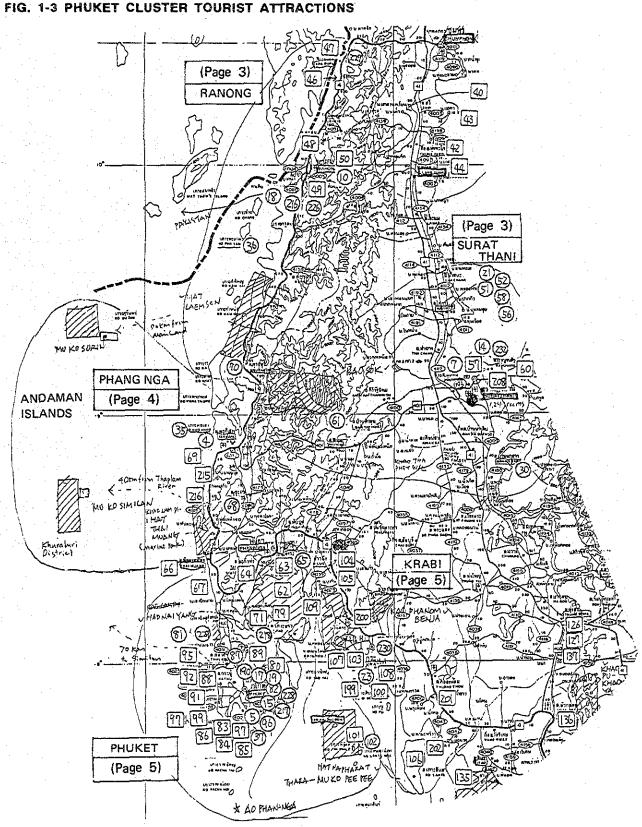
2.1 RANONG

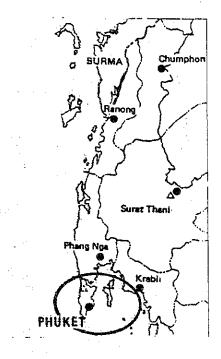
- Sat Duan Sip Festival (Rap-Song Ta-Yai) 10
- Mother-of-pearl 18
- 36 Pearl farming at Ko Payam
- Kra Isthums, the narrowest part of the Malaysian Peninsula <u>46</u>
- Phra Khayang Cave + Ceremony <u>47</u>
- Phuyaban Waterfall <u>48</u>
- Ngao Waterfall <u>49</u>
- <u>50</u> Hot Spring and Public Park "Raksa Warin" Pavilions and Bath Rooms
- 216 Hat Supin Tin Mining Village and Wat
- Buddha Statue Parading and boat racing fair at Amphore Laun 226
- 227 Buddha Statue parading and boat racing fair in Kraburi District

Note: No. means Natural Attraction and number without underline means Cultural/Historical Attraction

2.2 PHANG NGA

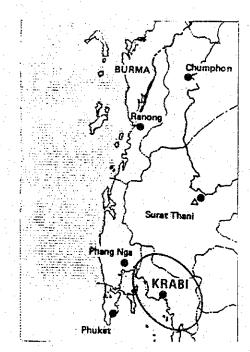
- Chao Le or "Oceanic Village" in Takua Pa District
- 35 Pearl farming at Ko Kho Khao Sub-District
- Phung Chang cave on Chang Mountain <u>62</u>
- Nam Phud cave in Muang District <u>63</u>
- Suwan Khuha cave in Takua Thung District <u>64</u>
- <u>65</u> Toan Phan-nga waterfall at Pa Kaw Sub-District in Muang District
- <u>66</u> Lampi waterfall in Thai Muang District
- Thai Muang seashore <u>67</u>
- Stone carvings from the episode of Ramayana Epic at Wat Khong, Leh Sub-District in Kapong 68 District
- Khao Pilai seashore at Khoke Kloi Sub-District in Takua Pa District <u>69</u>
- Ancient town of Ban Thung tug at Ko Kho Khao Sub-District in Takua Khura Buri District 70
- <u>71</u> Khao Khien water attraction
- <u>72</u> Panyee island
- <u>73</u> Ko Nom Sao
- <u>74</u> Ko Talu
- Ko Khao Ping Kan, land of beautiful tin mines, mountainous scenery, mangrove and <u>75</u> evergreen forest
- Ko Tapu (71-79) <u>76</u>
- Tham Lod water attractions in Phang Nga bay <u>77</u>
- <u>78</u> Khao Machu
- Ko Yao Yai <u>79</u>
- Bang Sak beach in Takuapa 215
- Khao Luk beach in Takuapa (36 km) 216
- Ancient paintings in the cave of Khao Kien in the Phang Nga bay 218





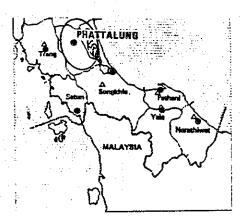
2.3 PHUKET

- 5 Chao Le or "Sea Gypsies" in Rawai, Sire Island
- 15 Local foods
- 17 Mother-of-Pearl ornaments
- 19 Shells, corals and stuffed king lobsters
- 37 Pearl farmings at Ko Nakha, Ko Rang, Ko Bon and Laem Panwa
- 80 Khao Rang public park in Phuket town
- 81 Sixty-years Pillar Monument
- 82 Wat Chalong
- 83 Laem Ka Noi and Laem Ka Yai cape close to Rawai beach
- 84 Rawai beach
- 85 Ko Kaeo Pissadan
- 86 Nai Han beach
- 87 Heroines monument at Tha Rua Sub-District in Thalang District
- 88 Surin beach
- 89 Ton Sai waterfall
- 90 Wat Phra Thong in Thalang District
- 91 Laem Sing
- 92 Kamala bay
- 93 Nai Yang beach
- 94 Mai Kao beach
- 95 Patong bay
- 96 Marine Biological Research Center and Phuket Aquarium
- 97 Phrom thep cape
- 98 Kata bay
- 99 Karon bay
- 217 Put Jaw Chinese Temple
- 228 Vegetarian festival
- 229 Turtle sightseeing fair



2.4 KRABI

- 23 Lamchiag (a kind of water palm) mats at Ban Klong Marg in Muang District
- 100 Nopharat Thara National Park
- 101 Phi Phi Don and Le islands diving fishing
- 102 Cave, ancient painting of ancient ships in Phi Phi Le island
- 103 Su San Hoi (Shell Cemetery Beach) in Muang District
- 104 Diamond cave in Ao Luk District
- 105 Than Bokkhorani Arboretum in Ao Luk District (birds)
- 106 Lanta island water Gypsy mixed blood of Malayan
- 107 Khao Khanab Nam Cave and mountain
- Ao Phra Nang and Hat Nopharat Thara at Ao Nang Village Chief, Ao Nang Sub-District in
 - Muang District small islands, a lot of swallows
- 109 Tham Lot and Tham Phie Hua Toh Caves at Tha Yang Canal, Ao Lug Tai Sub-District in Ao Lug
- 199 Khanab Nam Mount Cave in Muang District
- 200 Sua Cave with Wat Tham Sua (Tiger Cave Monastery)
- 201 Hin Phoeng waterfall
 - Underwater pleasures
 - The Viking cave bird's nest, ancient color paintings
- 203 Wan Ching Pret

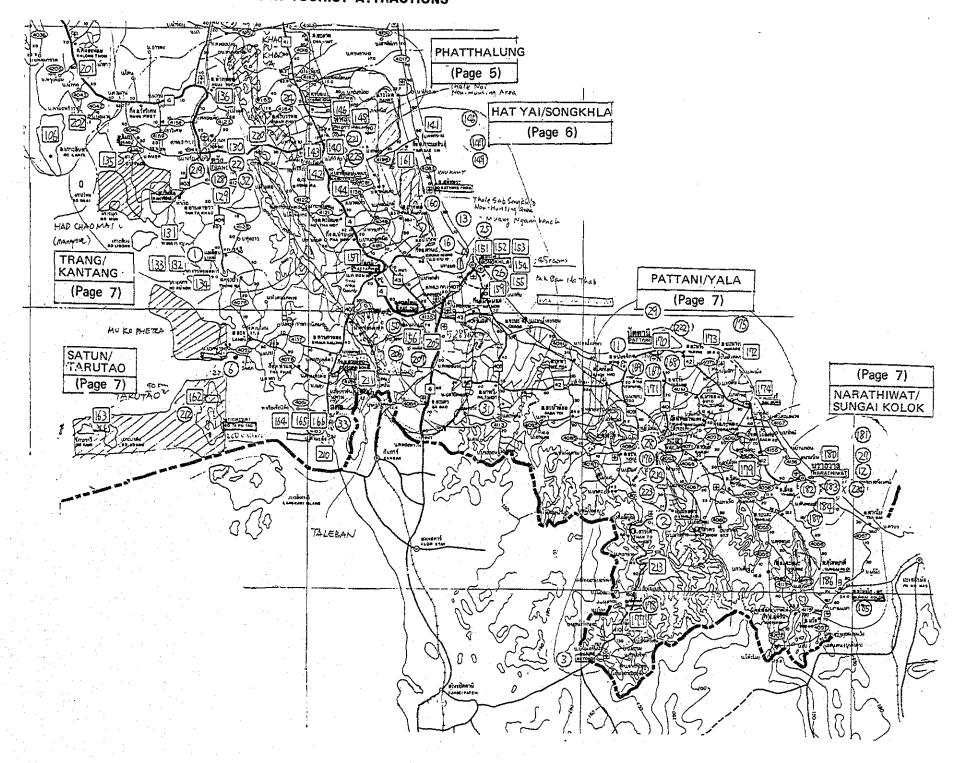


3. SONGKHLA/HAT YAI CLUSTER

3.1 PHATTHALUNG

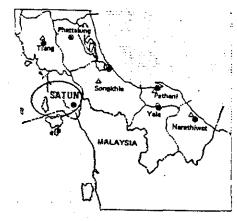
- 24 Krachoot (a kind of straw) mats in Khuan Khanun District
- 138 Manohra
- 140 Khuha Sawan cave and temple
- 141 Sansuk beach along the coast of Lam Pam Lake
- 142 Khao Khram Waterfall in Muang District
- 143 Tham Malai Cave
- 144 Khao Chaison Hot-cold water ponds in Khao Chaison
- 145 Phrathat Bang Kaeo at the old town of Bang Kaeo
- 46 Thale Noi big lagoon at Thale Noi Sub-District in Khuan Khanun District
- 147 Mon Jui waterfall at Amphoe Tamot
- 148 Ban Toan waterfall at Muang District
- 149 Rai Nua, Phraiwan, and Phraya Nakhon waterfalls at King Amphoe Si Banphot
- 220 Khao Chong Nature Reserve
- 221 Wat Wang
- 225 Nangtalung (entertainment)

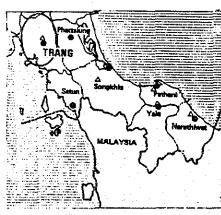
FIG. 1-4 SONGKHLA/HAT YAI CLUSTER TOURIST ATTRACTIONS



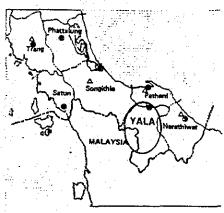
3.2 SONGKHLA

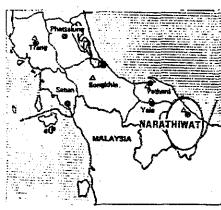
- 13 Buil fighting
- 16 Lobster
- 25 Hand woven fabric at Ko Yaw
- 26 Shrimp chips, dried shrimp and dried fish
- 31 Som Chung (a kind of orange) at Na Tawse District
- 150 Hat Yai shopping entertainment
- 151 Laem Samila
- 152 Ko Nu and Ko Maeo in front of Laem Samila
- 153 Khao Noi and Khao Tangkuan Park, Pagoda and Panorama
- 154 Kao Seng beach
- 55 Suan Toon waterfall, coconuts grove and park
- 156 Ton Nga Chang waterfall in Hat Yai District
- 157 Boripatr waterfall in Rataphun District
- 158 Songkhla lake cruise
- 159 Old town at the foot of Khao Daeng hill archeology sites
- 160 Wat Phra Kho in Sathing Phra District
- 161 Water birds park/Khu Khut
- 205 Hat Yai Municipal Park
- 206 Hat Yai Nai temple
- 207 Kick boxing











3.3 SATUN

- Chao Le or "Sea Gypsies" in varions Island 6
- Coffee product 33
- Tarutao Island National Park 162
- Adang-Rawi islands <u> 163</u>
- Khao To Ya Kong Moslem's recreational hill at Satur town 164
- <u>165</u> Thale Ban Marine National Park at Khuan Sato Sub-District in Muang District
- <u>166</u> Panan waterfall at Thungnui Sub-District in Muang District
- <u>210</u> Mang caves
- <u>211</u> Thaleban National Park in Khuan Don
- 212 Old prison

3.4 TRANG

- Ngo Sakai, local tribal people in Palian District
- Ban Na Mum Si hand woven fabric in Muang District 22
- Monument of Phraya Rasanupradit Mahissara Phakdi
- <u>129</u> Kaphang Surin Lagoon
- <u>130</u> Khao Chong Park and waterfalls
- 131 Kantang seaside resort
- 132 Surin cave in Palian District
- <u> 133</u> Town Teh waterfall in Palian District
- 134 Palian seaside resort Chao Somran & Tah Seh beaches and Ko Sukon off-shore islands
- Pak Meng beach in Sikao District <u> 135</u>
- <u>136</u> Pine hill in Huai Yot District
- Song Hong seaside resort at Bang Dee Sub-District in Huay Yot District <u>137</u>
- Ban Bang Rok Chinese temple 219

3.5 PATTANI

- 11 Celebration of Goddess Lim Ko Nieo
- Shrimp Chips, dried shrimp and dried fish 29
- Pattani Central Mosque 167
- Old mosque at Kru Se 168
- 169 Wat Chang Hai
- 170 Mouth of Pattani river beach
- 171 Sai Khao waterfall
- Panareh beach <u>172</u>
- <u>173</u> Khae Khae beach
- 174 Pafatimau beach in Saya Buri District
- 175 Pase Yawaw village of Kohlae boat building
- 222 Warirayaw festival

3.6 YALA

- Ngo Sakai-Local tribal people in Bannang Star District
- Ngo Sakai-Local tribal people in Betong District
- Shrimp chips, dried shrimp and dried fish 28
- Wat Khuha Phimuk (Wat Na Tham), Reclining Buddha one of the 3 most sacred Buddhist 176 structure in the south
- <u>177</u> Than to waterfall arboretum and picnic
- 178 Than to self help settlement
- Banglang dam on Pattani river 213
- 214 City pillar shrine and city park
- 223 Harirayaw festival

3.7 NARATHIWAT

- 12
- Shrimp chips, dried shrimp and dried fish 27
- Ba Cho waterfall in Ba Cho District 179
- Narathat beach 180
- Bang Nara fishery village 181
- Phra Buddha Thaksin Ming 182
- Thaksin Ratcha Nivet Palace 183
- <u>184</u> Tanyongmat hill
- 185 Sungai Kolok
- Chat Warin waterfall at To Deng Sub-District in Sungai Pade District <u> 186</u>
- Siri Maha Maya Pagoda 187
- 224 Harirayaw festival