
Appendix D

Phothographs of Noise Survey in Ang Mo Kio New Town







Photo 5



MO

S

Photo 4 From 4th floor

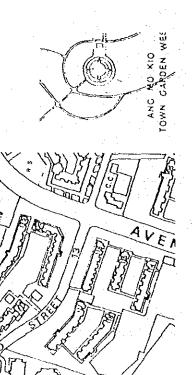
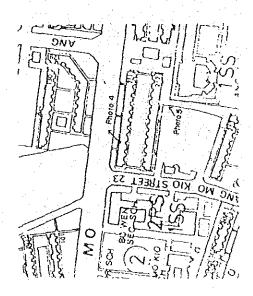



Photo 4

Photo 5








Photo 10 From 8th floor


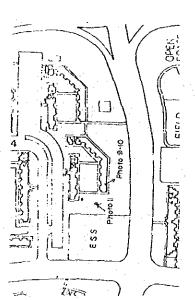
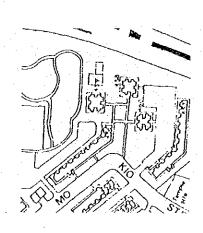


Photo 9



Bidg. No. 565 Photos 9-11





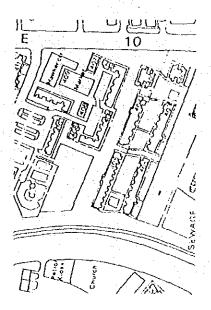

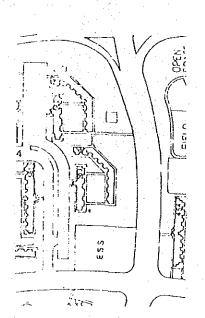
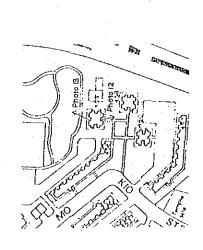


Photo 12

Francisco Property Control Pro







Photos 12 & 13

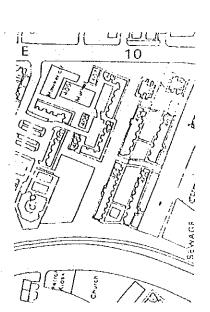
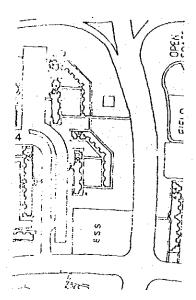
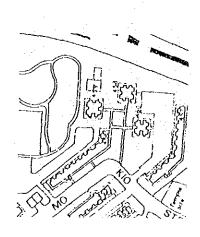


Photo 14 From 8th floor



Bldg, No. 406





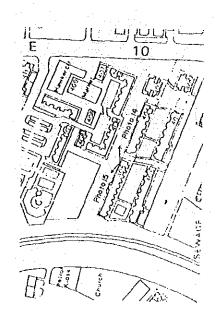
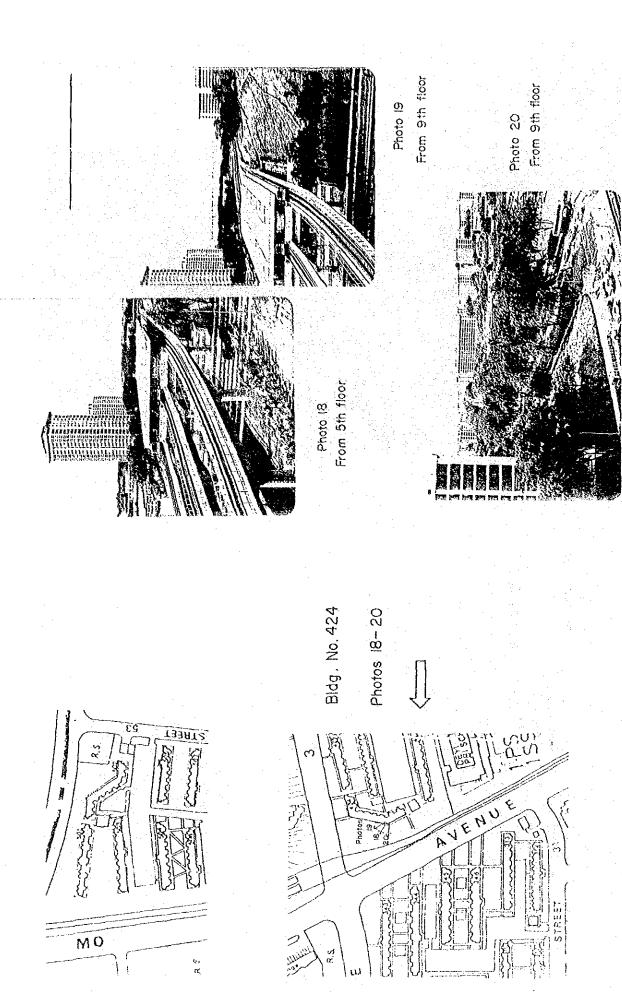
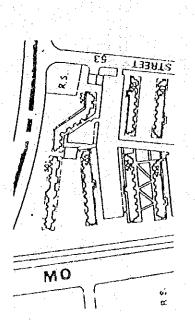
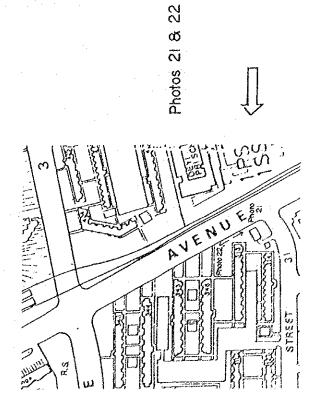


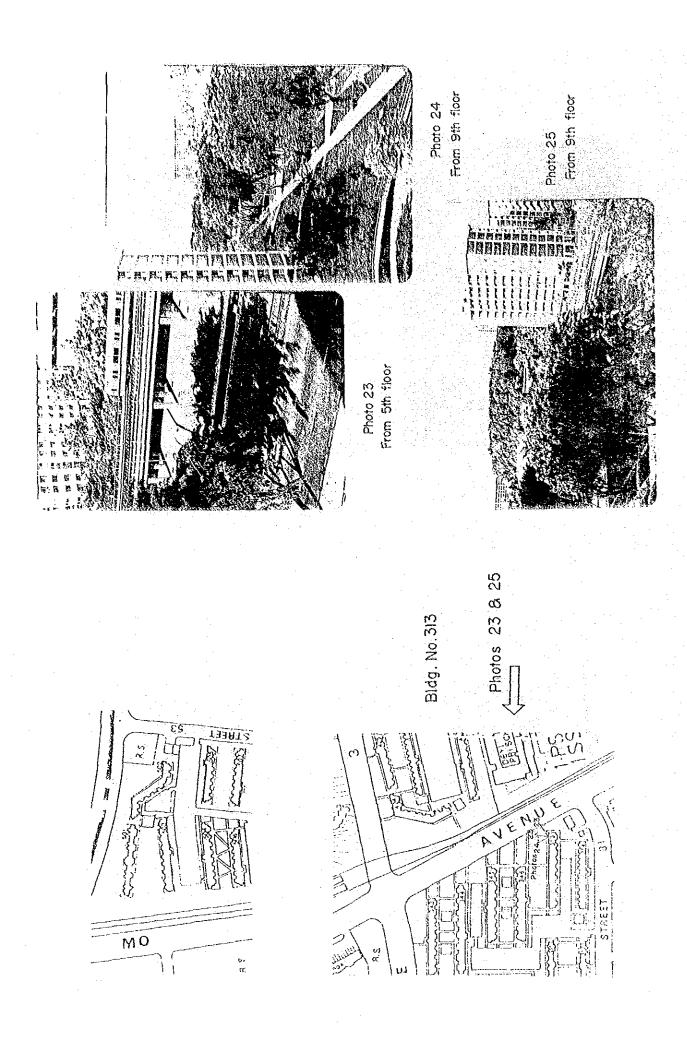
Photo 16 From 8th floor Bldg. No. 503 Photos 16 & 17







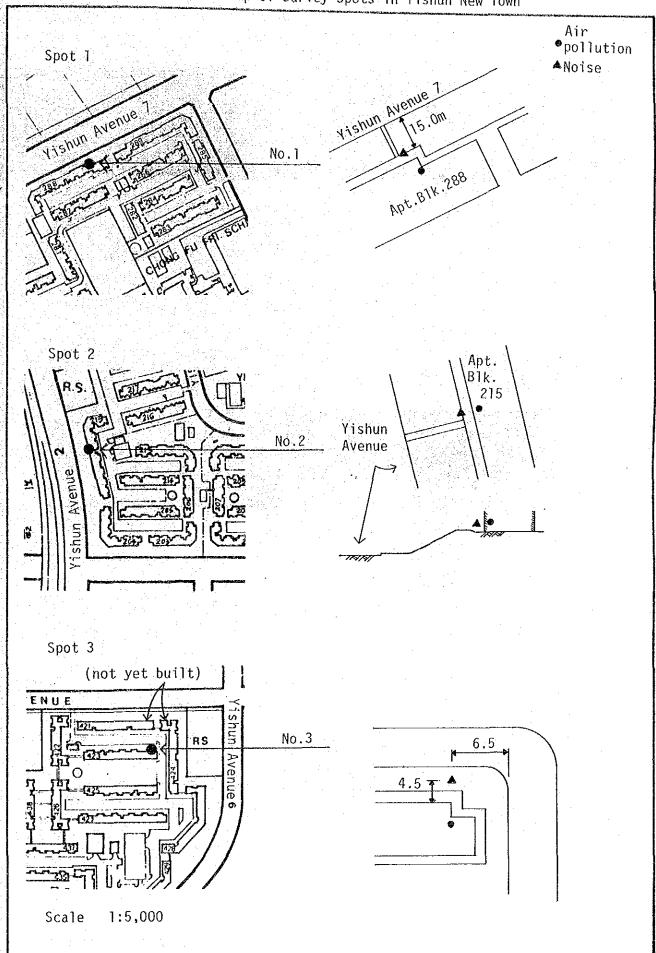


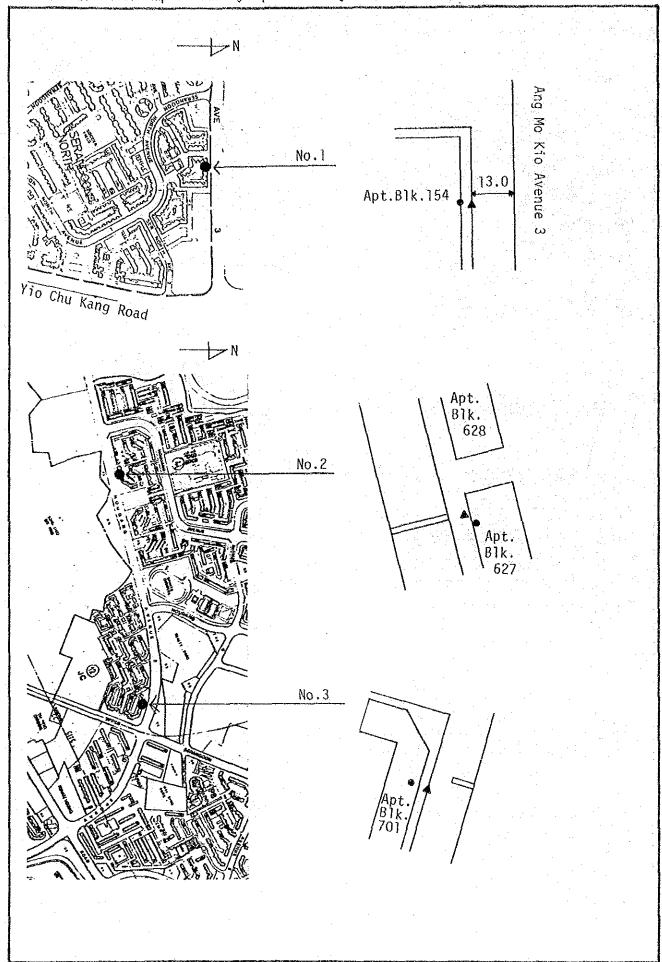


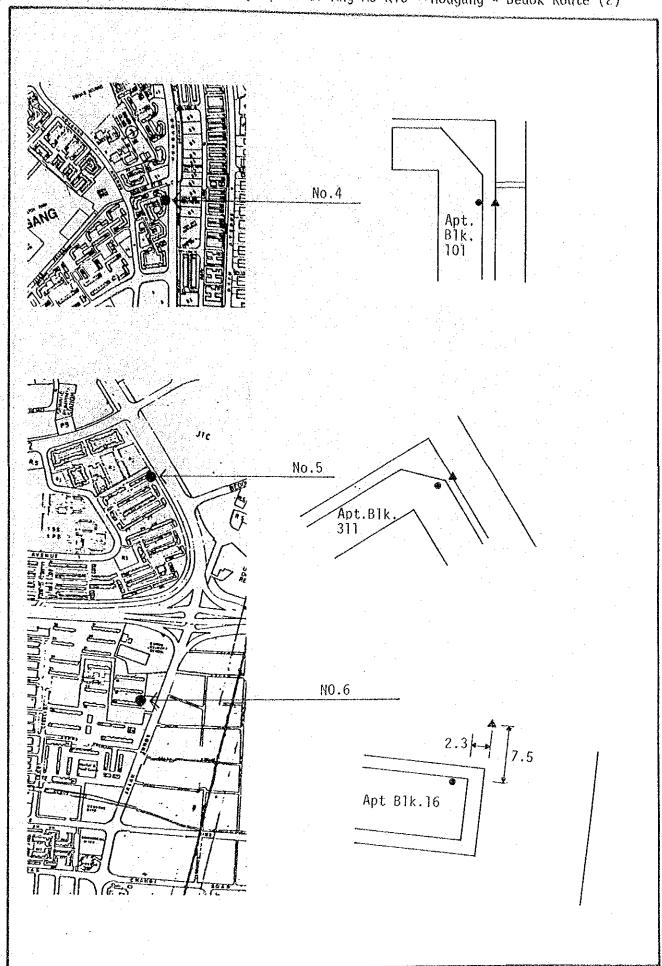
Appendix E

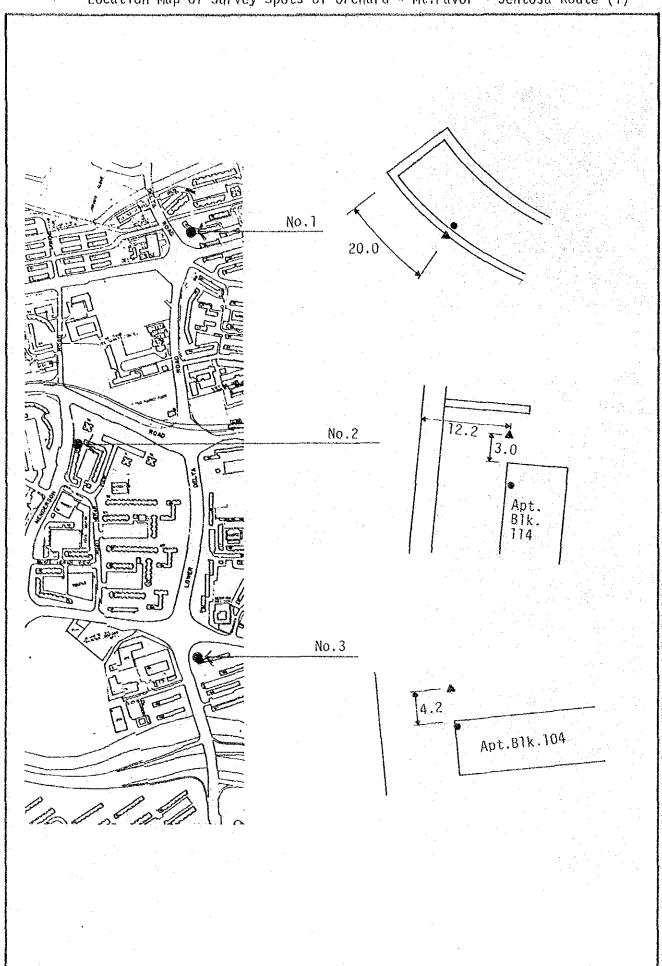
Location Map of Survey Spots on Alternative Routes

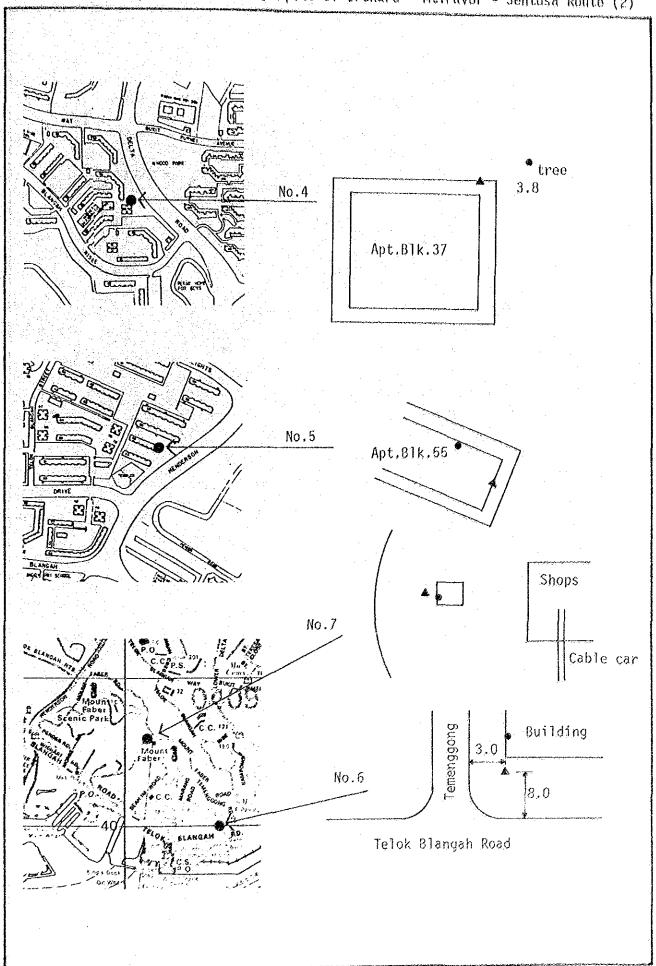
- 1 Yishun New Town
- 2 Ang Mo Kio Hougang Bedok Route
- 3 Orchard Mt. Faber Sentosa
- 4 Orchard Marina Centre Route
- 5 CBD Ring Routes (1) (3)

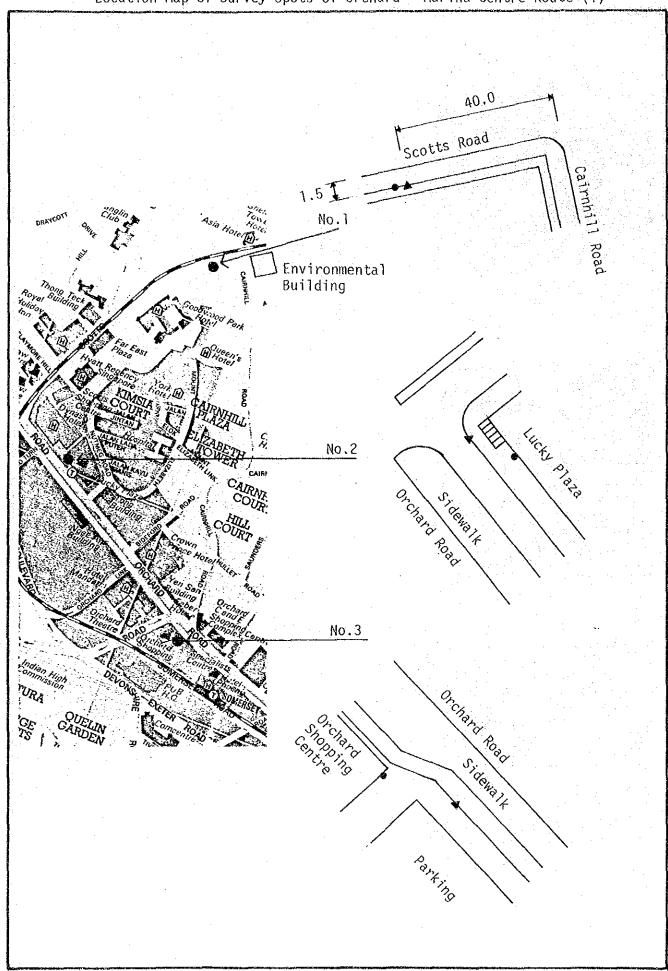


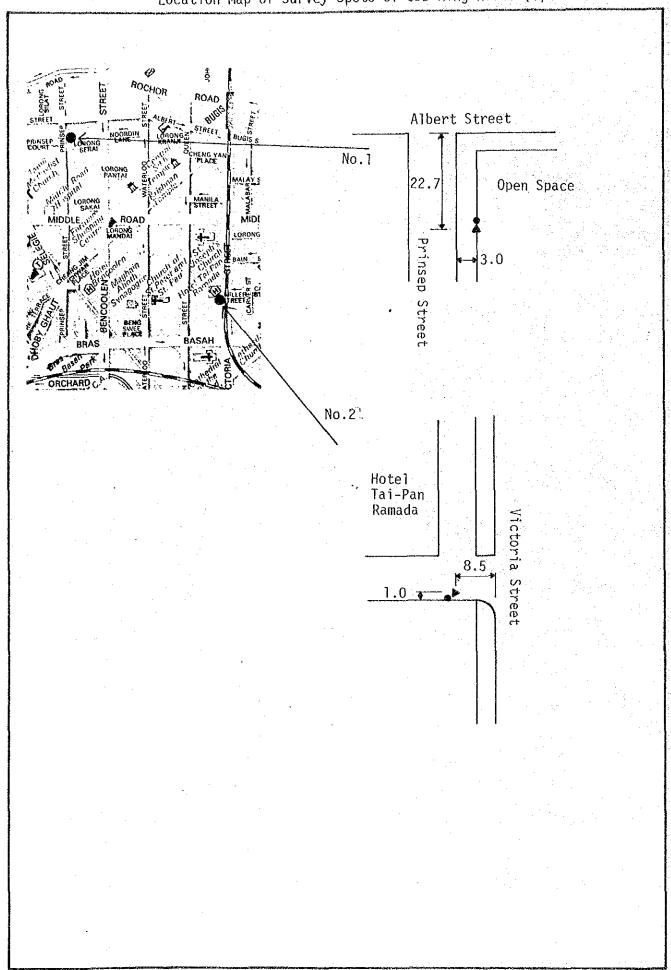


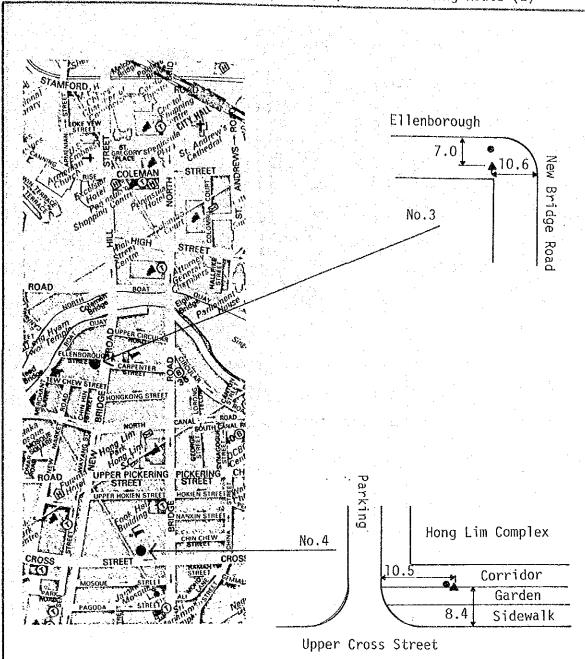


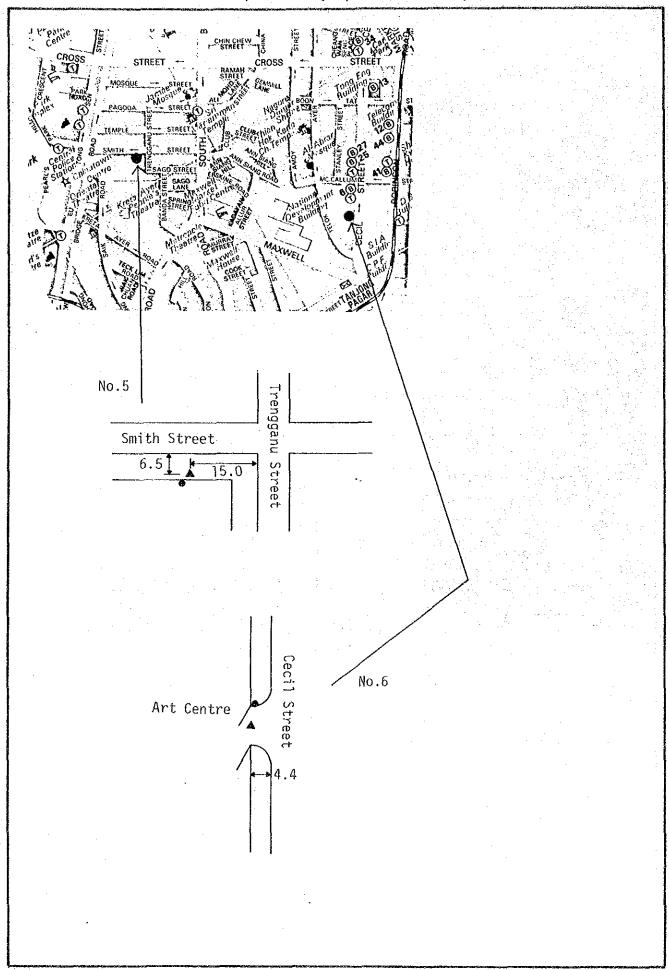















Appendix F


Photographs of Air Pollution Survey on Alternative Routes

- 1 Yishun New Town
- 2 Ang Mo Kio Hougang Bedok Route
- 3 Orchard Mt. Faber Sentosa
- 4 Orchard Marina Centre Route
- 5 CBD Ring Routes (1) (3)












F-4

Photographs of Air Pollution Survey Spots of Orchard - Mt. Favor - Sentosa Route (2)







F-7

