モロッコ王国カサブランカ 新高架交通システム建設計画 調査報告書 (図面集)

1987年7月

国際協力事業団





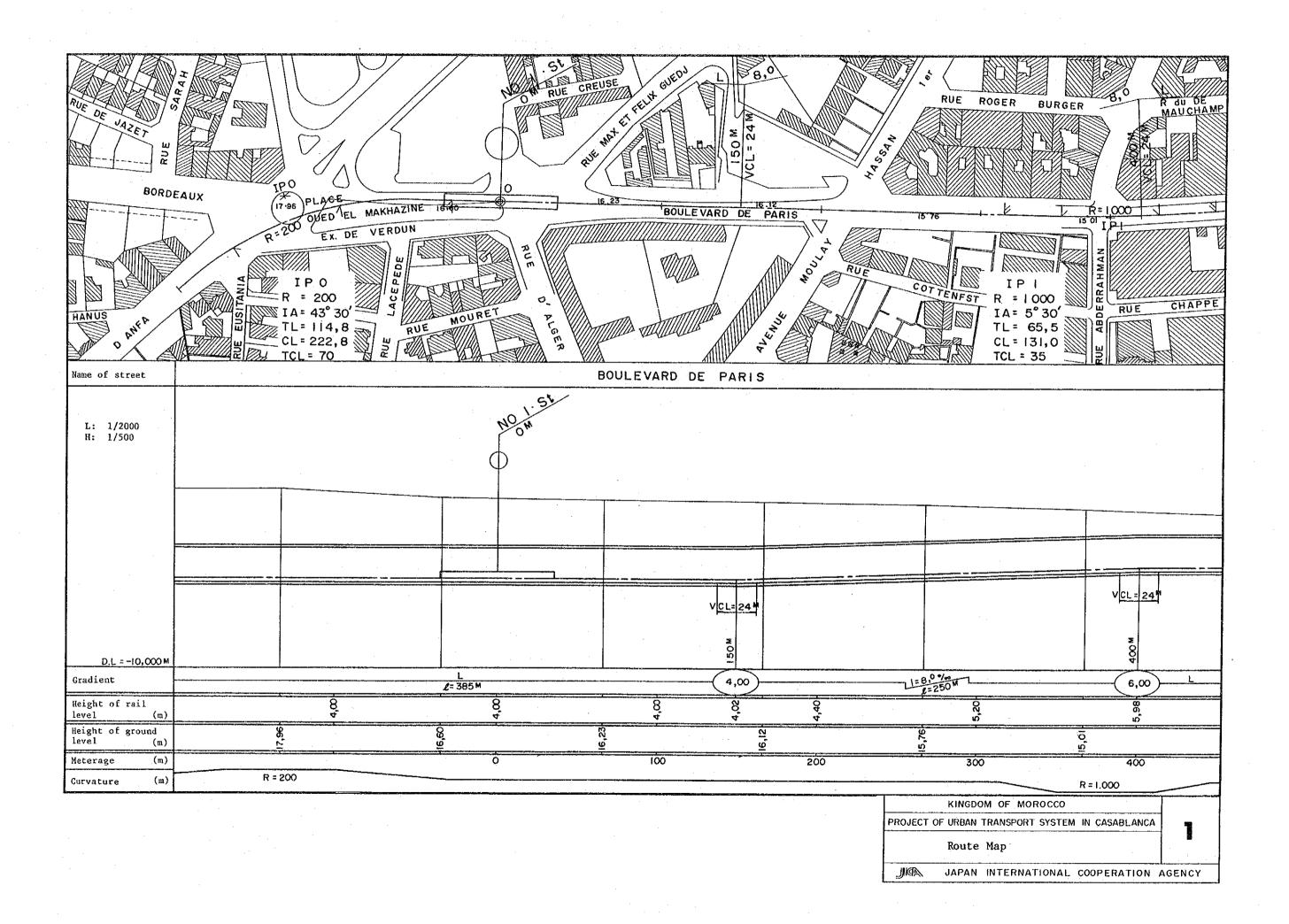


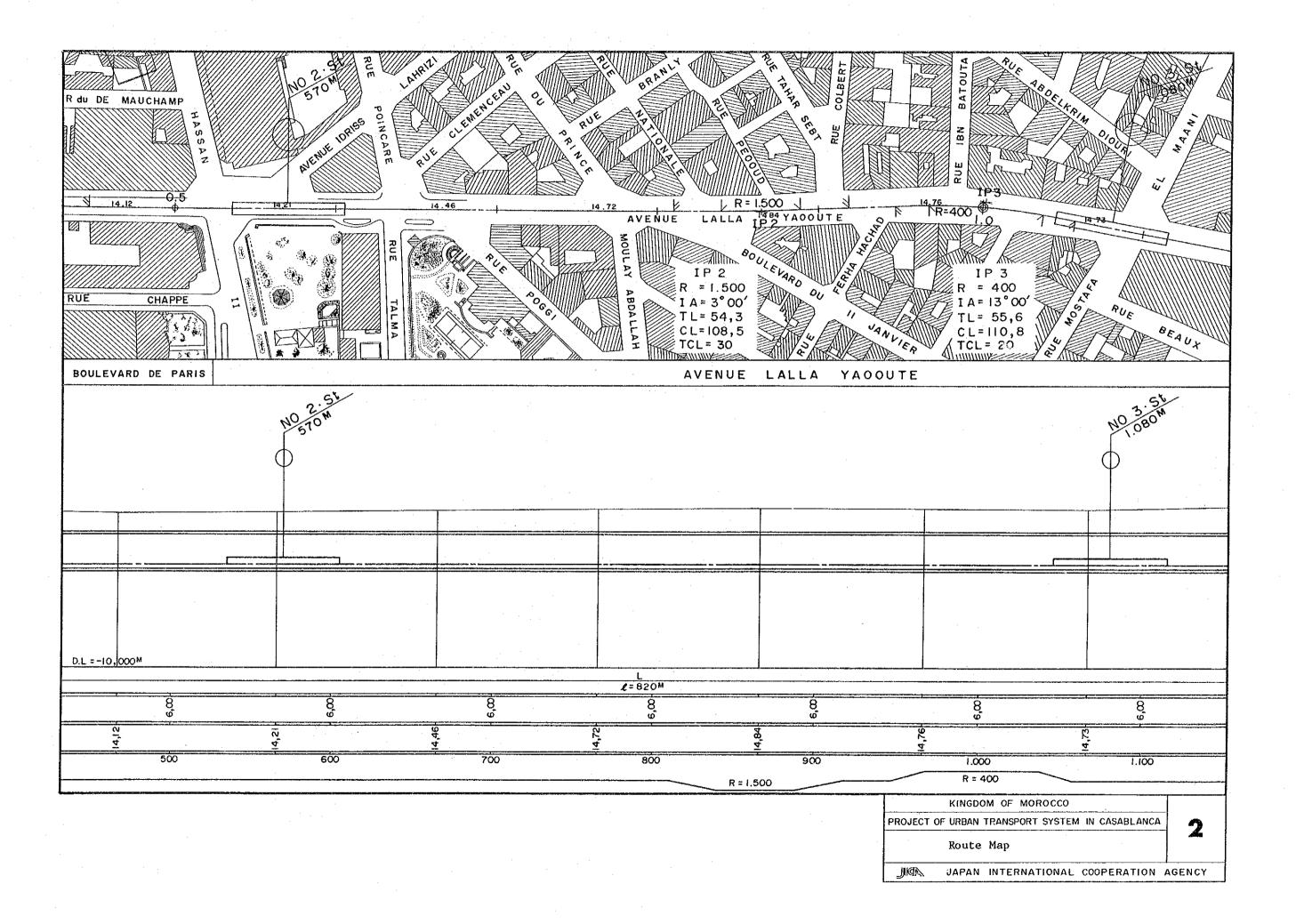
モロッコ王国カサブランカ 新高架交通システム建設計画 調査報告書 (図面集)

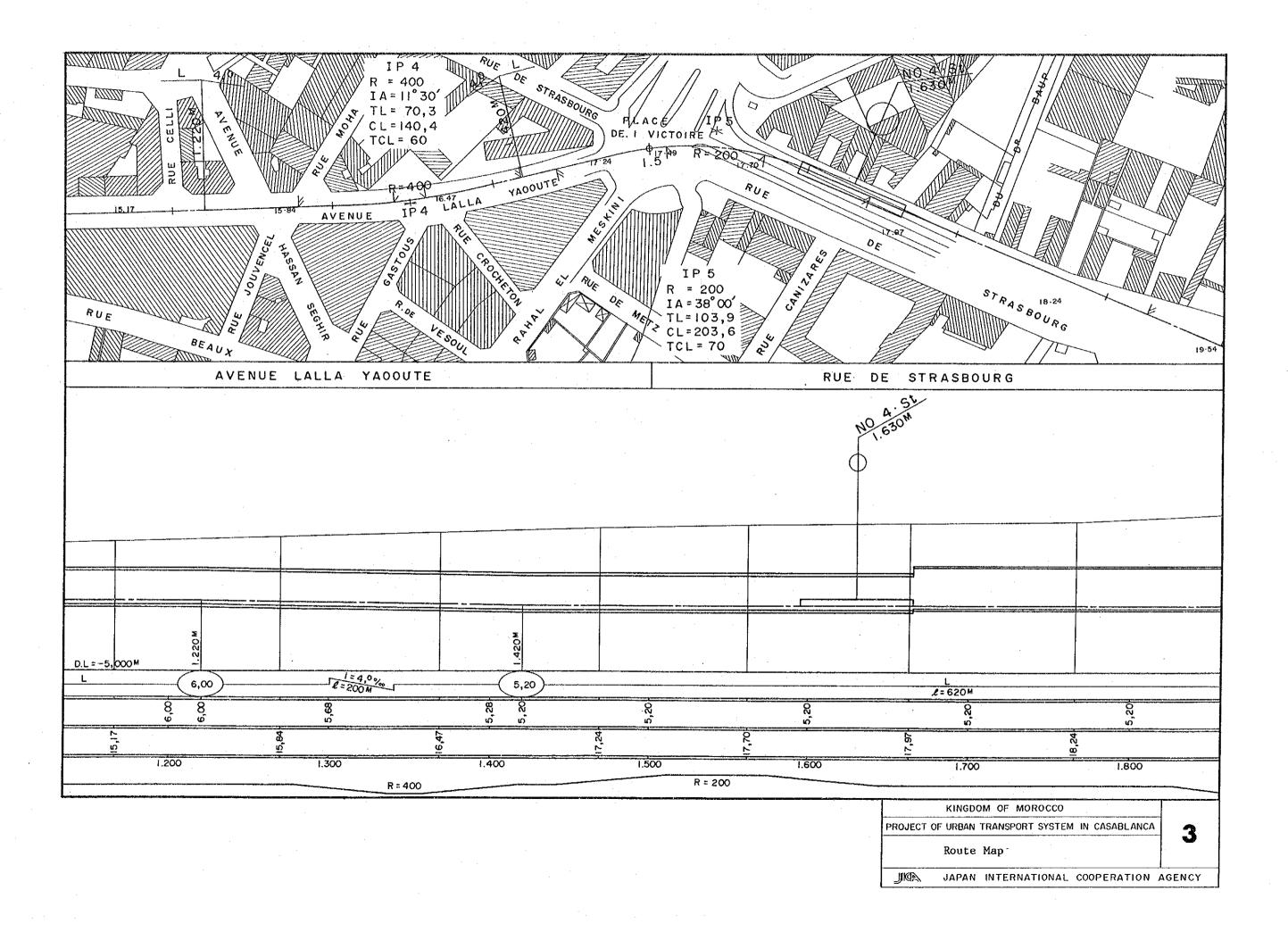
国際協力事業団 受入 '87.10.20 L411 月日 74 Abo. 16929 SDF

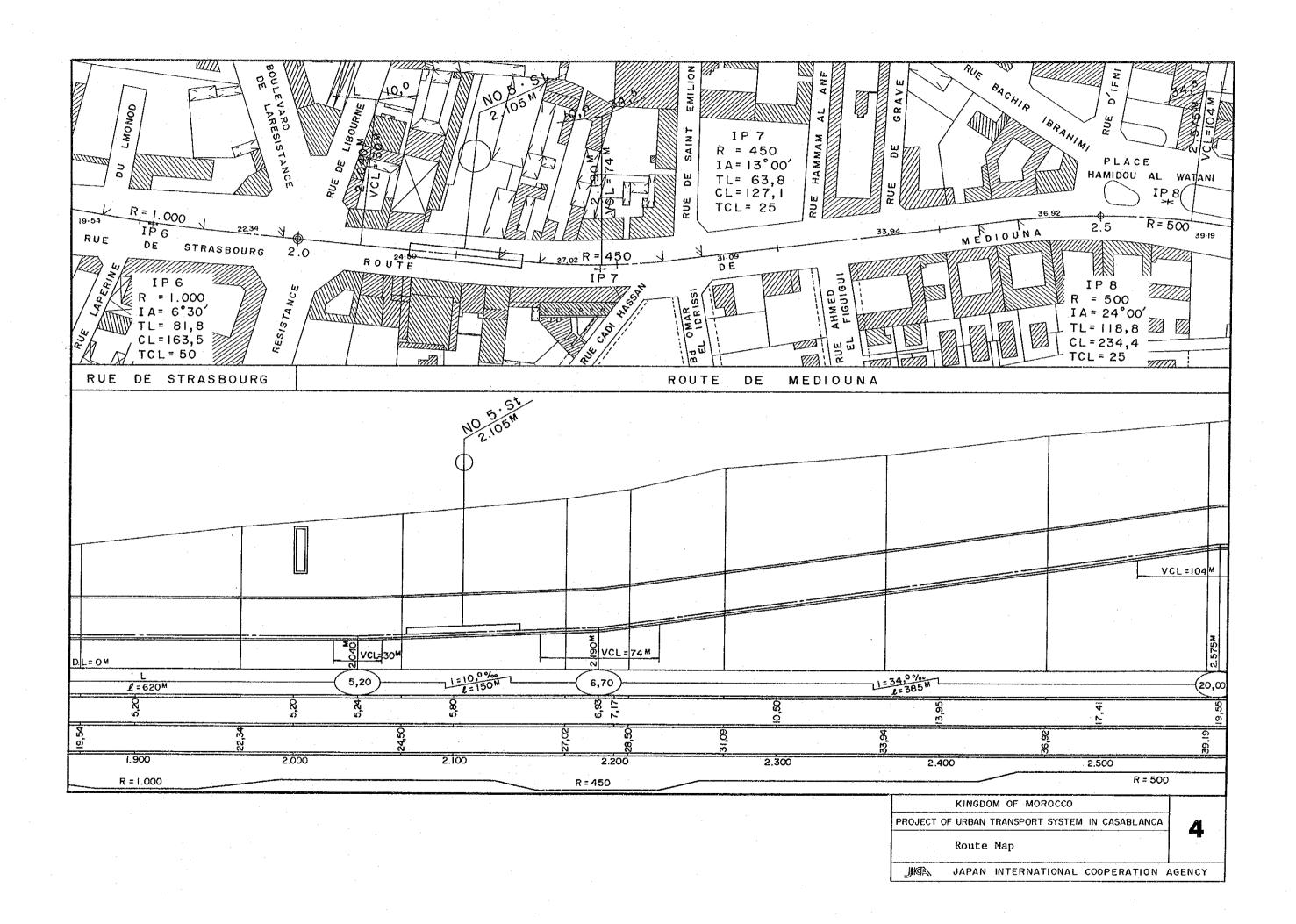
目 次

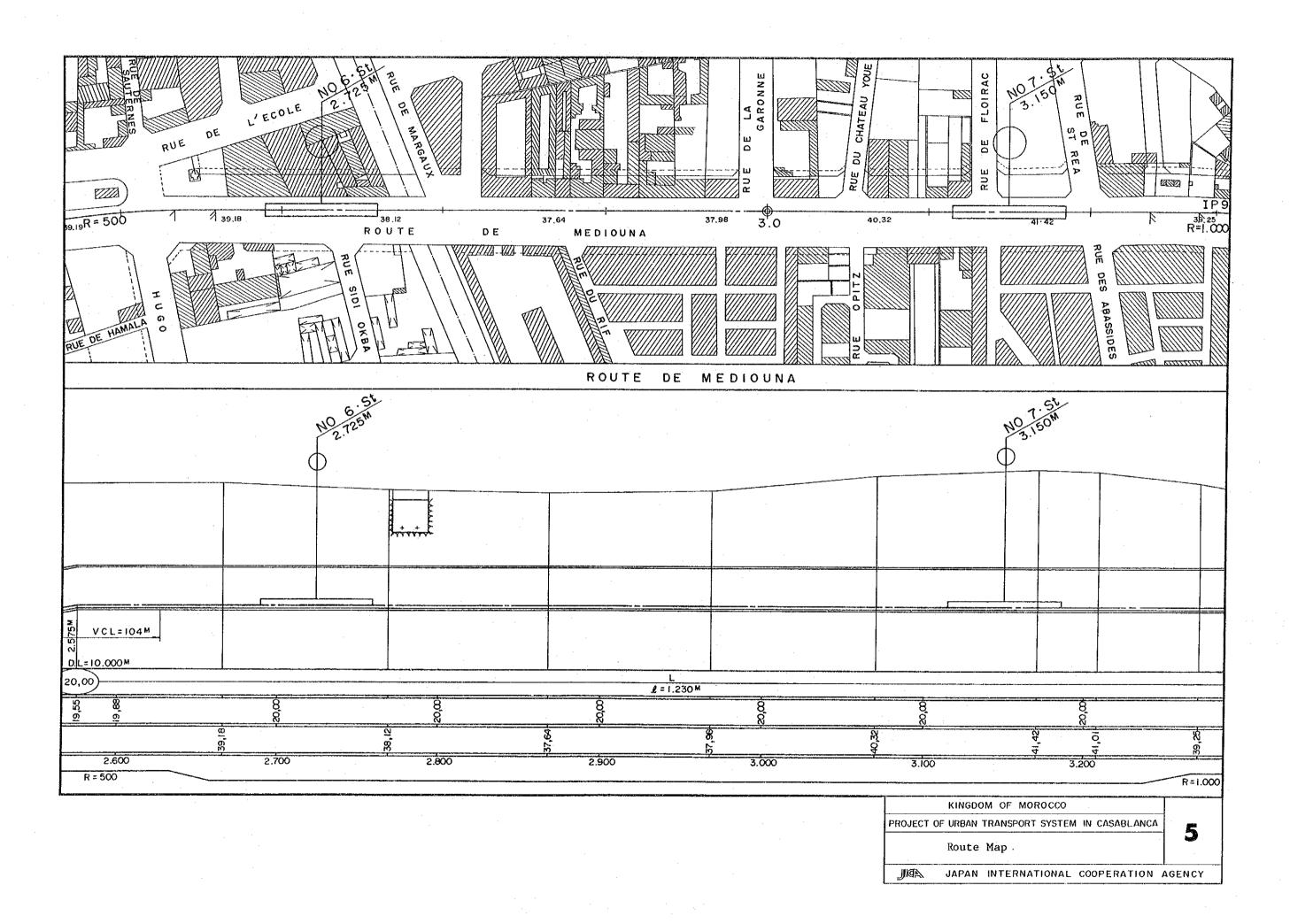
Route Map	1
Route Map	2
Route Map	3
Route Map	4
Route Map	5
Route Map	6
Route Map	7
Route Map	8
Route Map	9
Route Map	10
Route Map	11
Route Map	12
Route Map	13
Route Map	14
Route Map	15
Route Map	16
Route Map	17
Route Map	18
loute Map	19
loute Map	20
Route Map	21
Route Map	22
outline of Track Layout	23
st Station	24
nd Station	25
th Station	26
lth Station	27
2th Station	28
4th Station	29
mprovement Plan of Place Oued el Makhazine Bus Terminal	30
ayout of Car Shed Complex	31

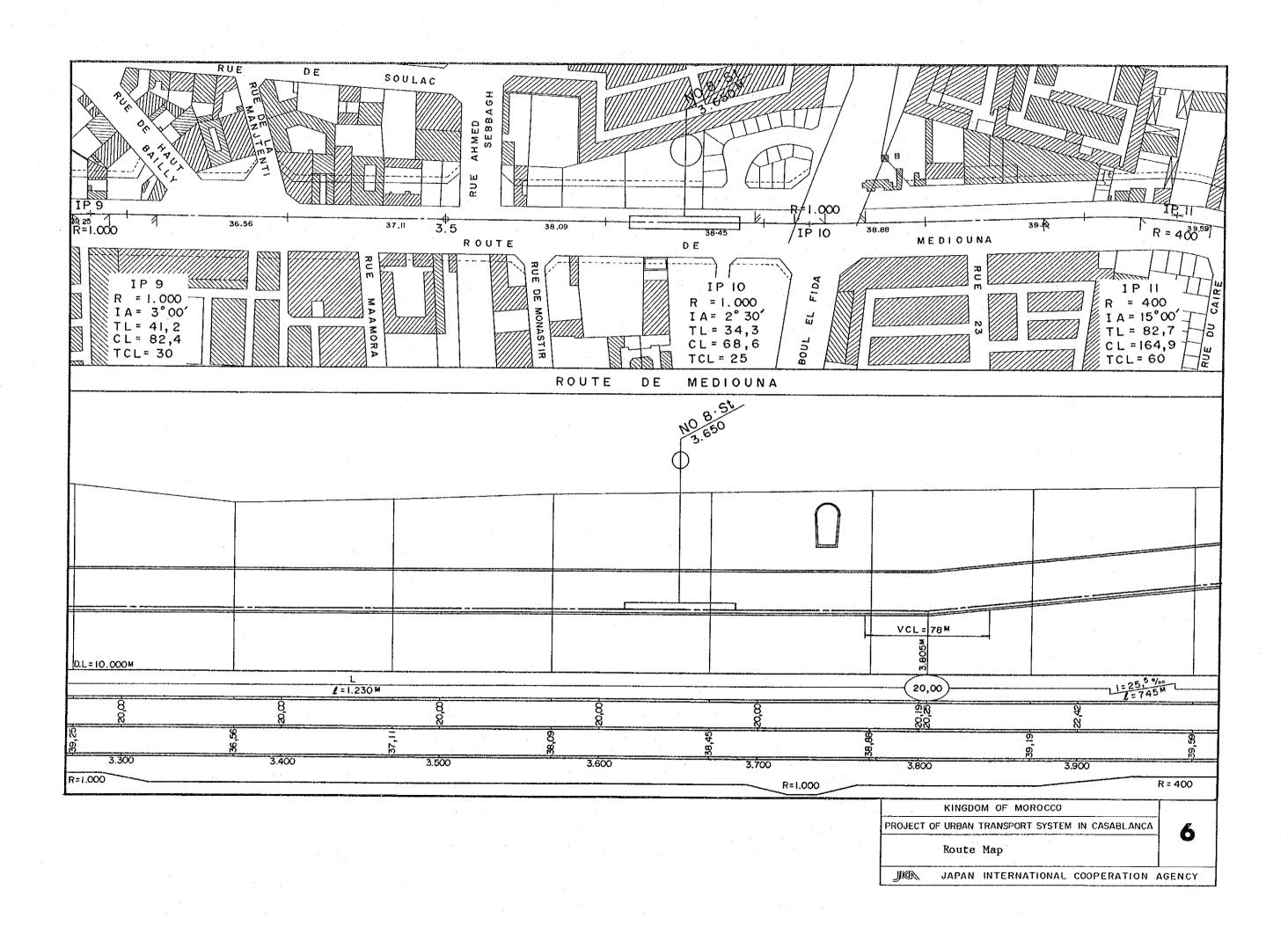


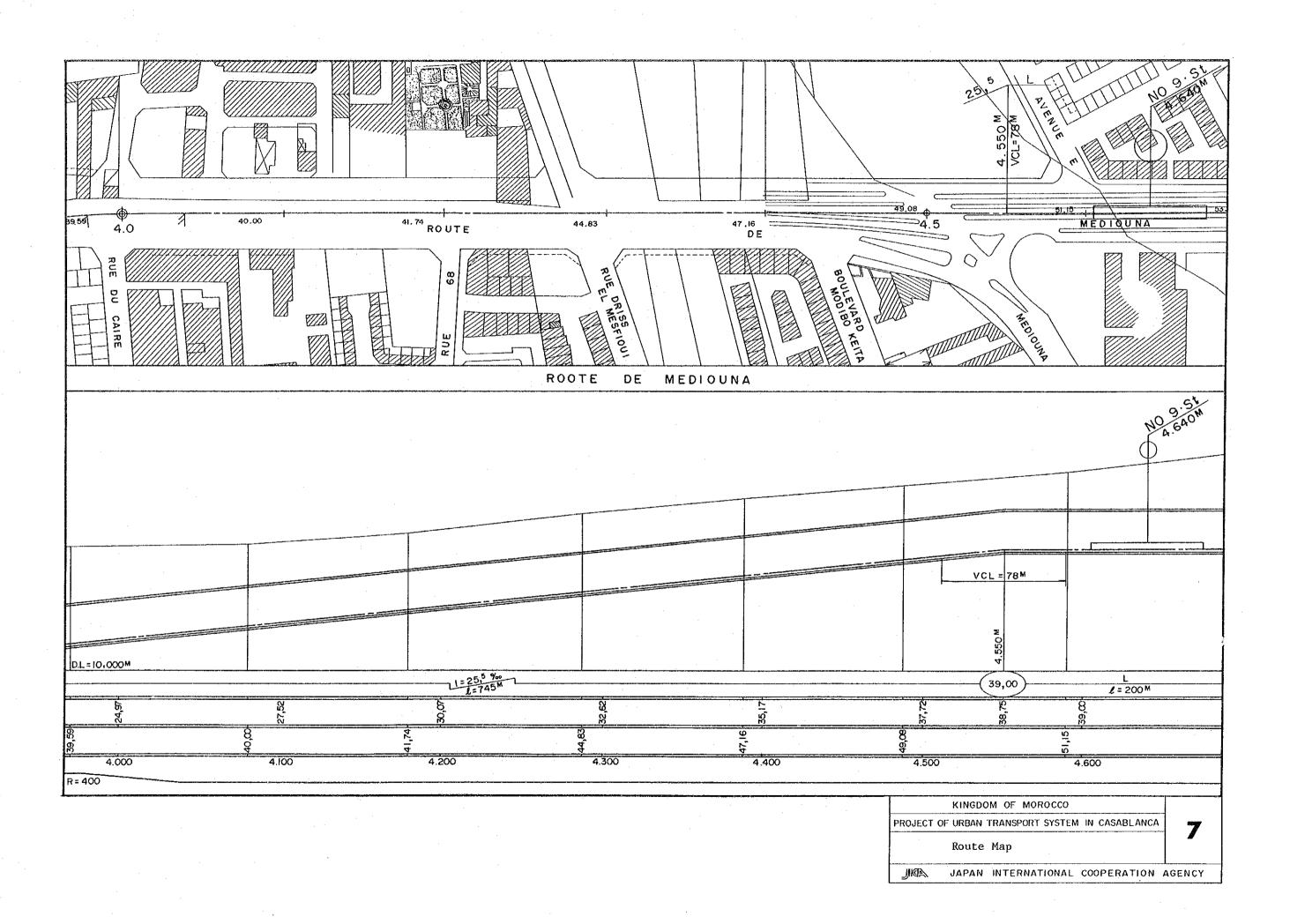


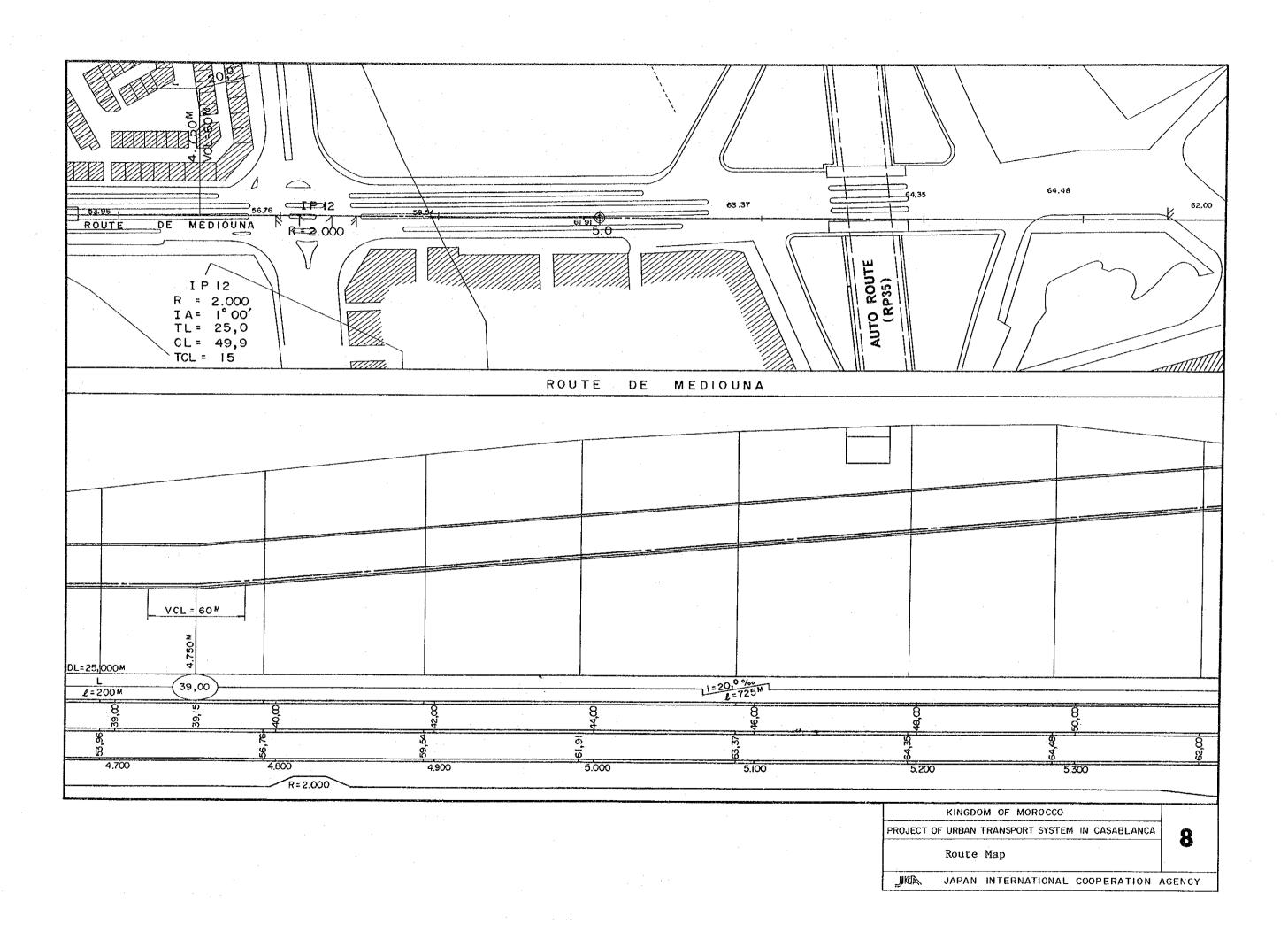


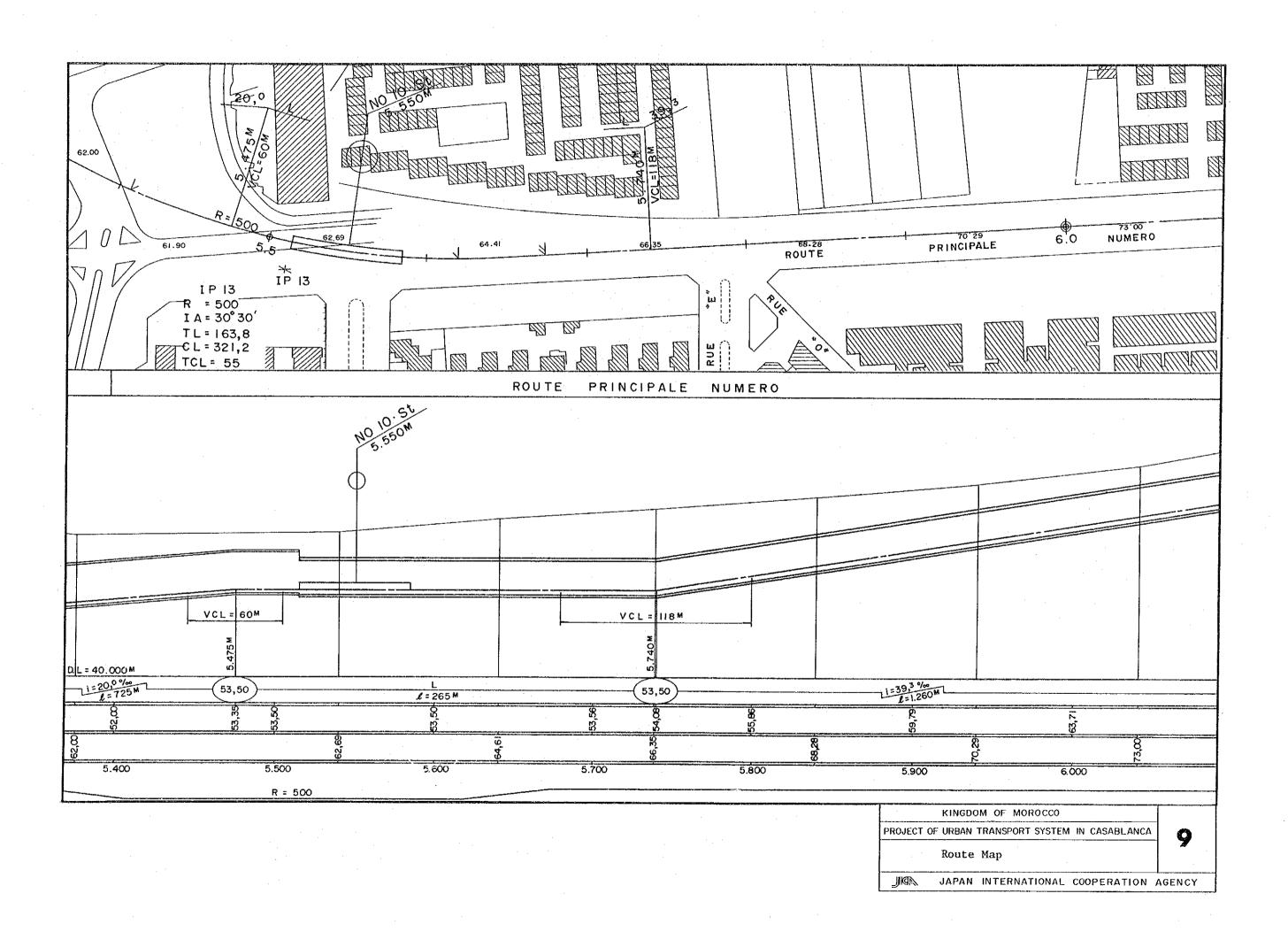


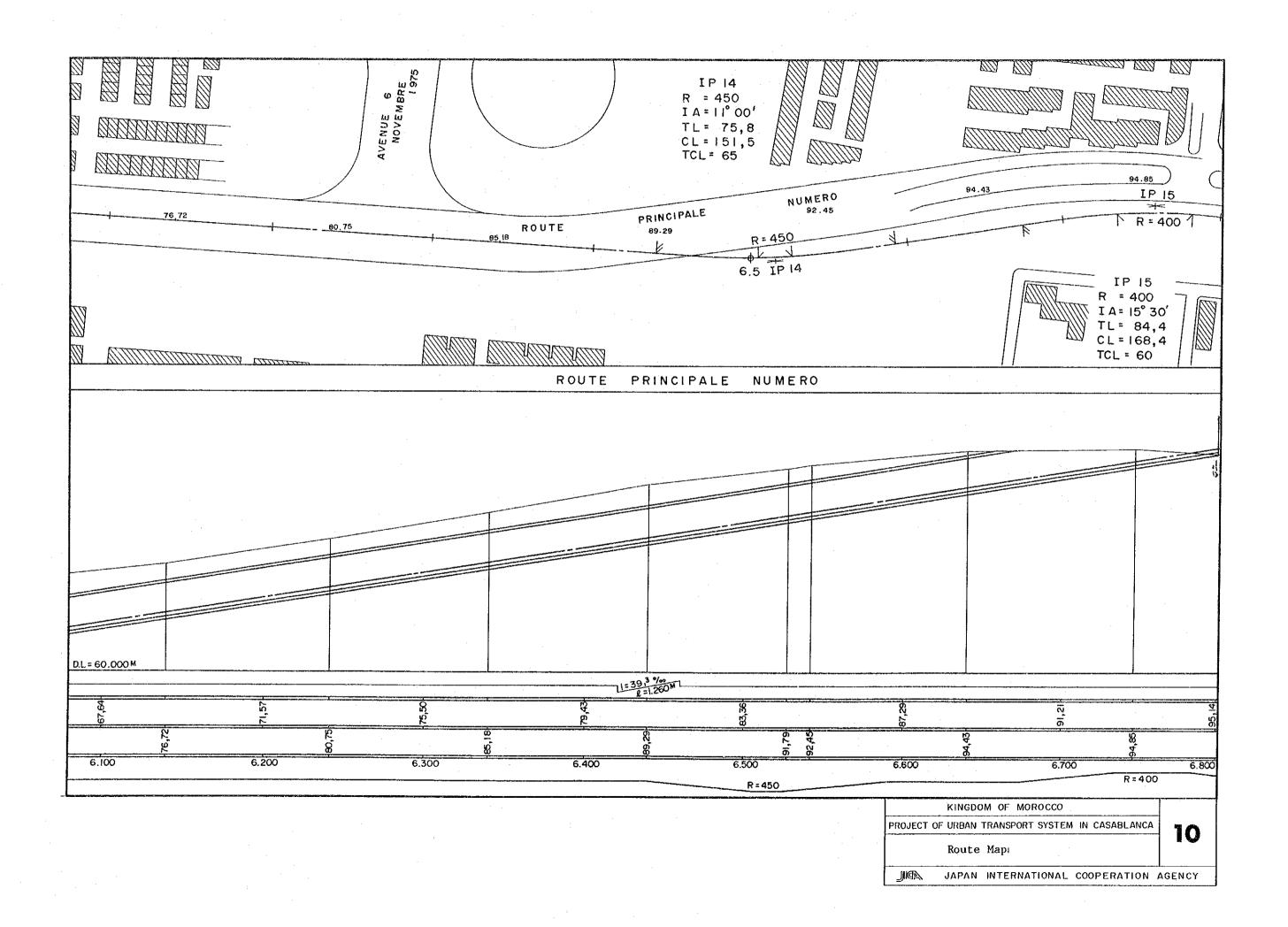


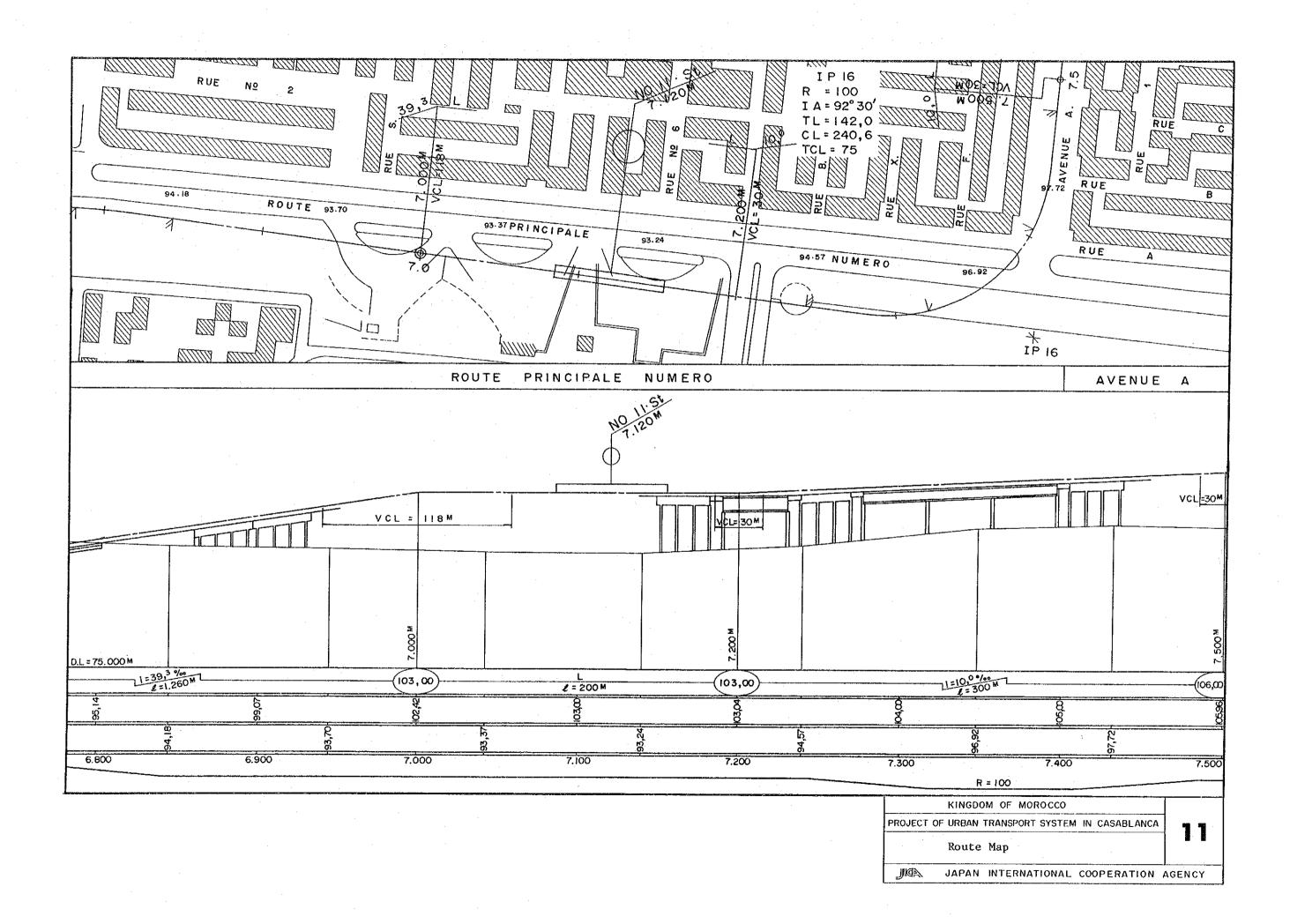


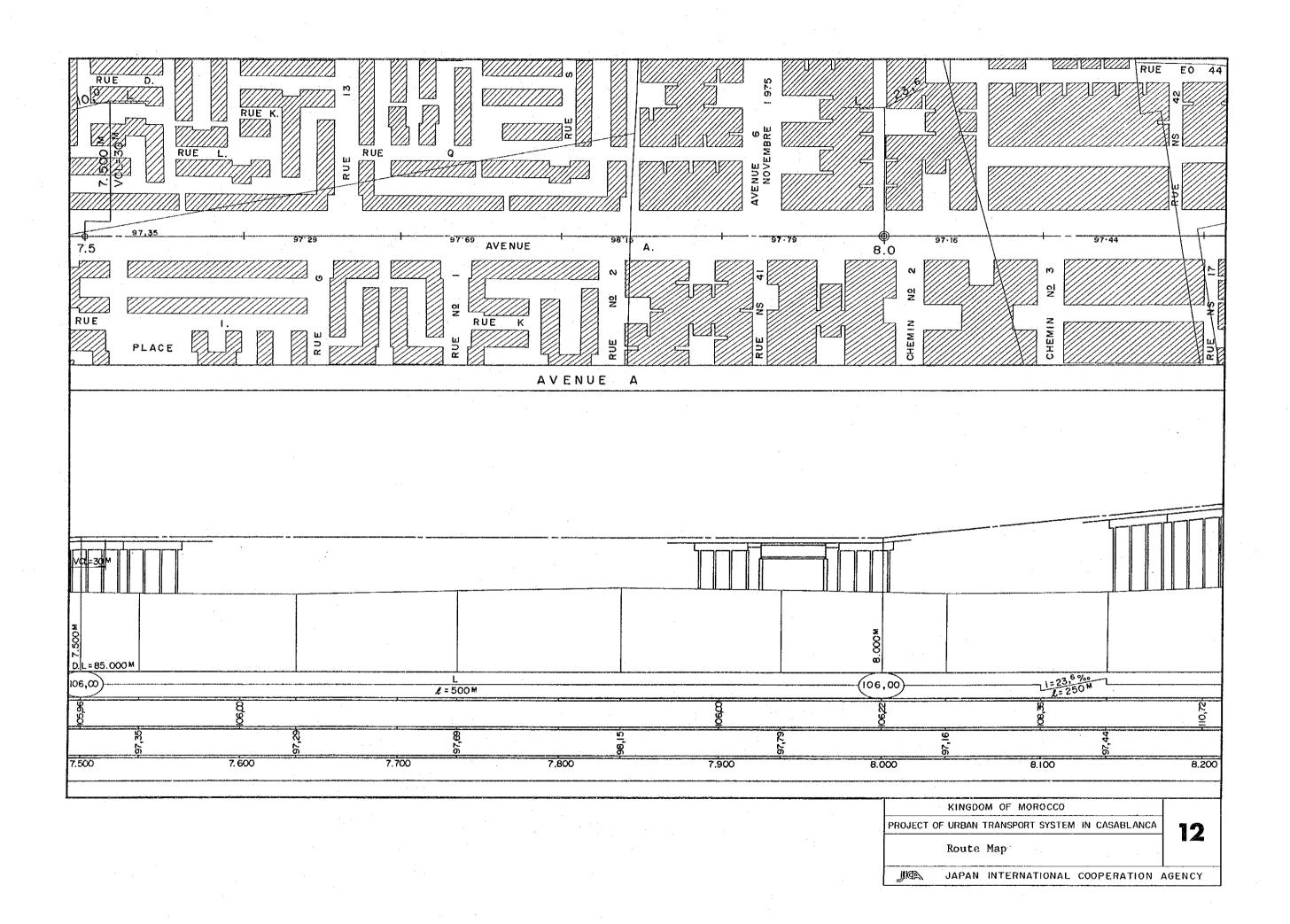


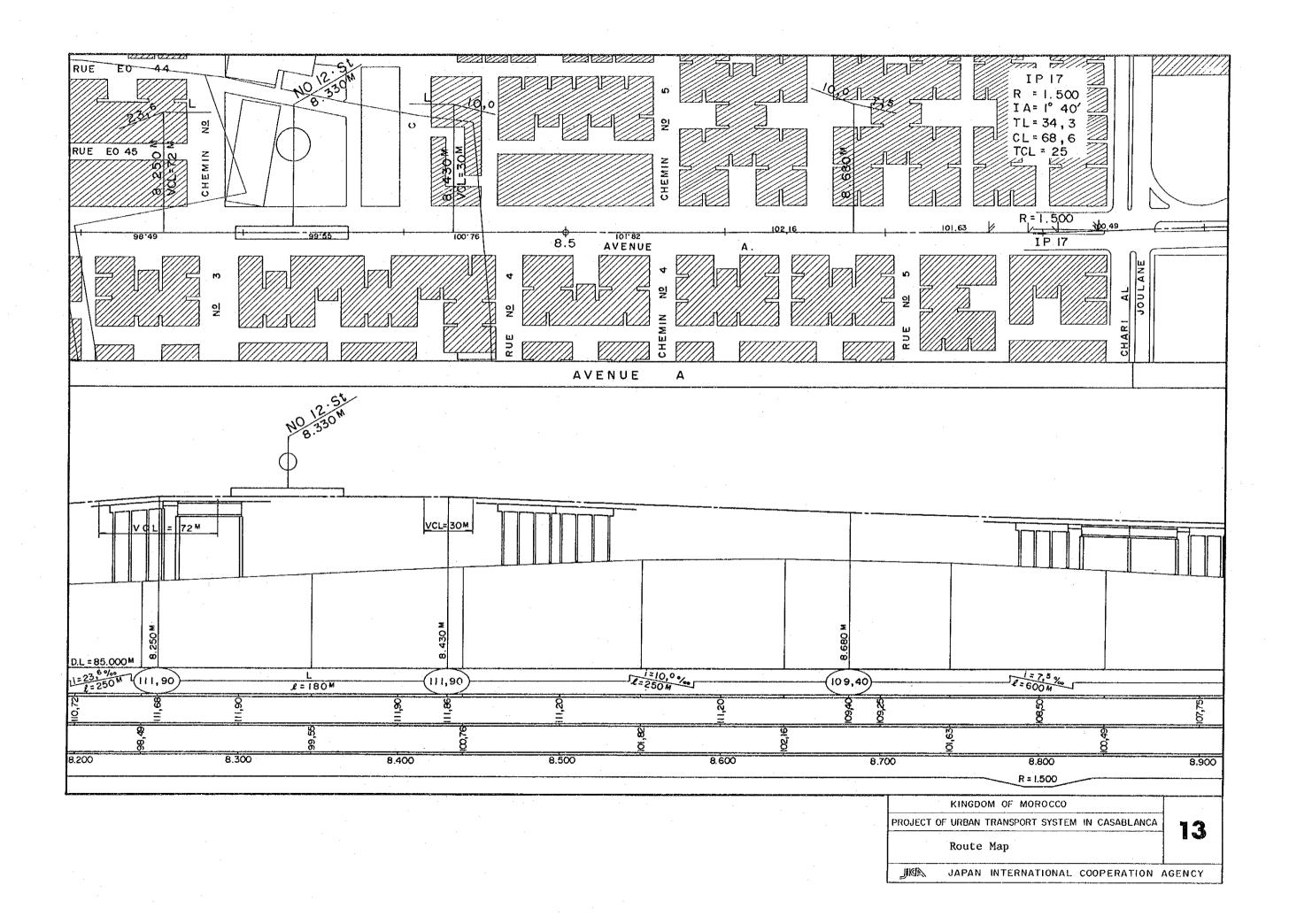


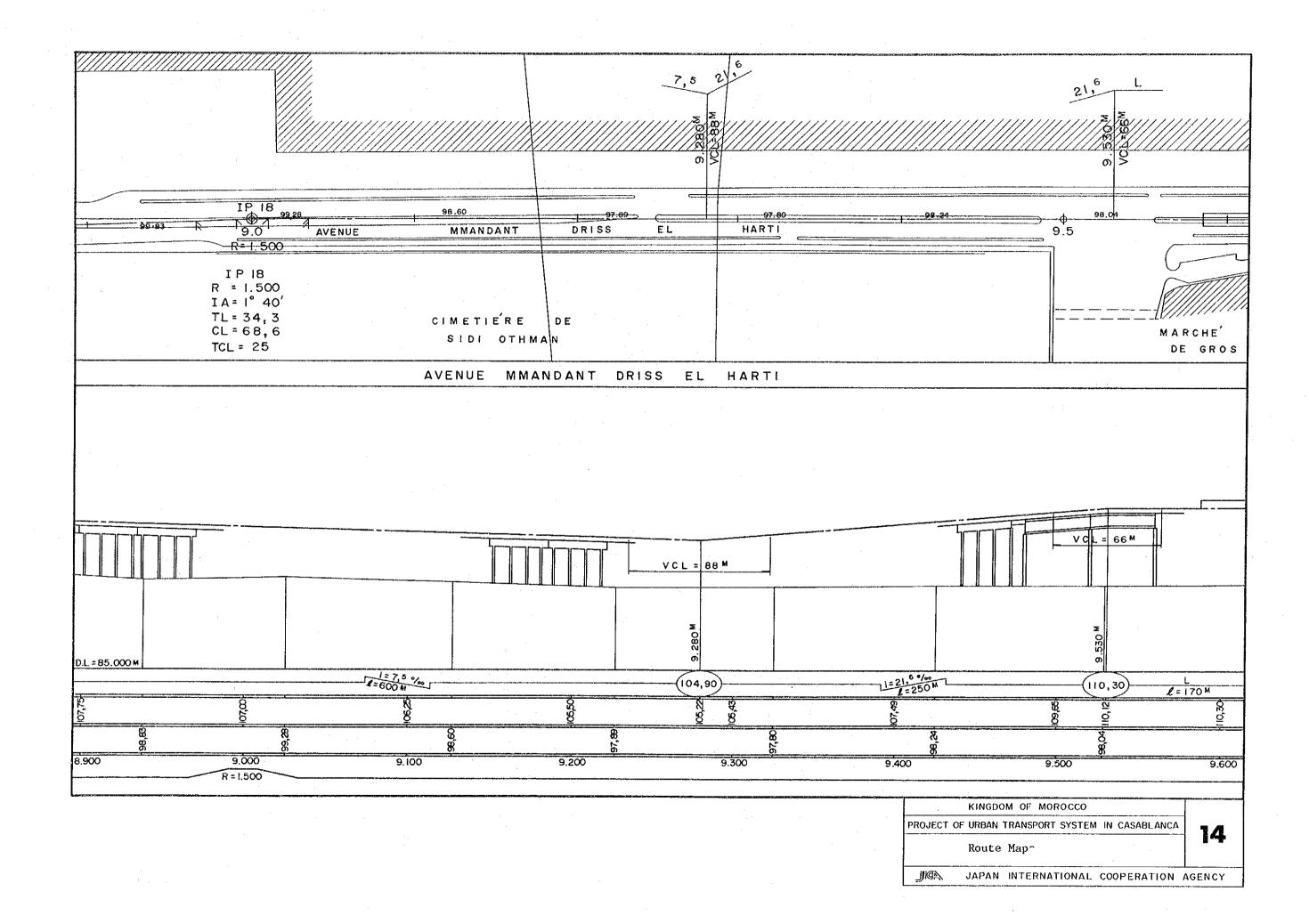


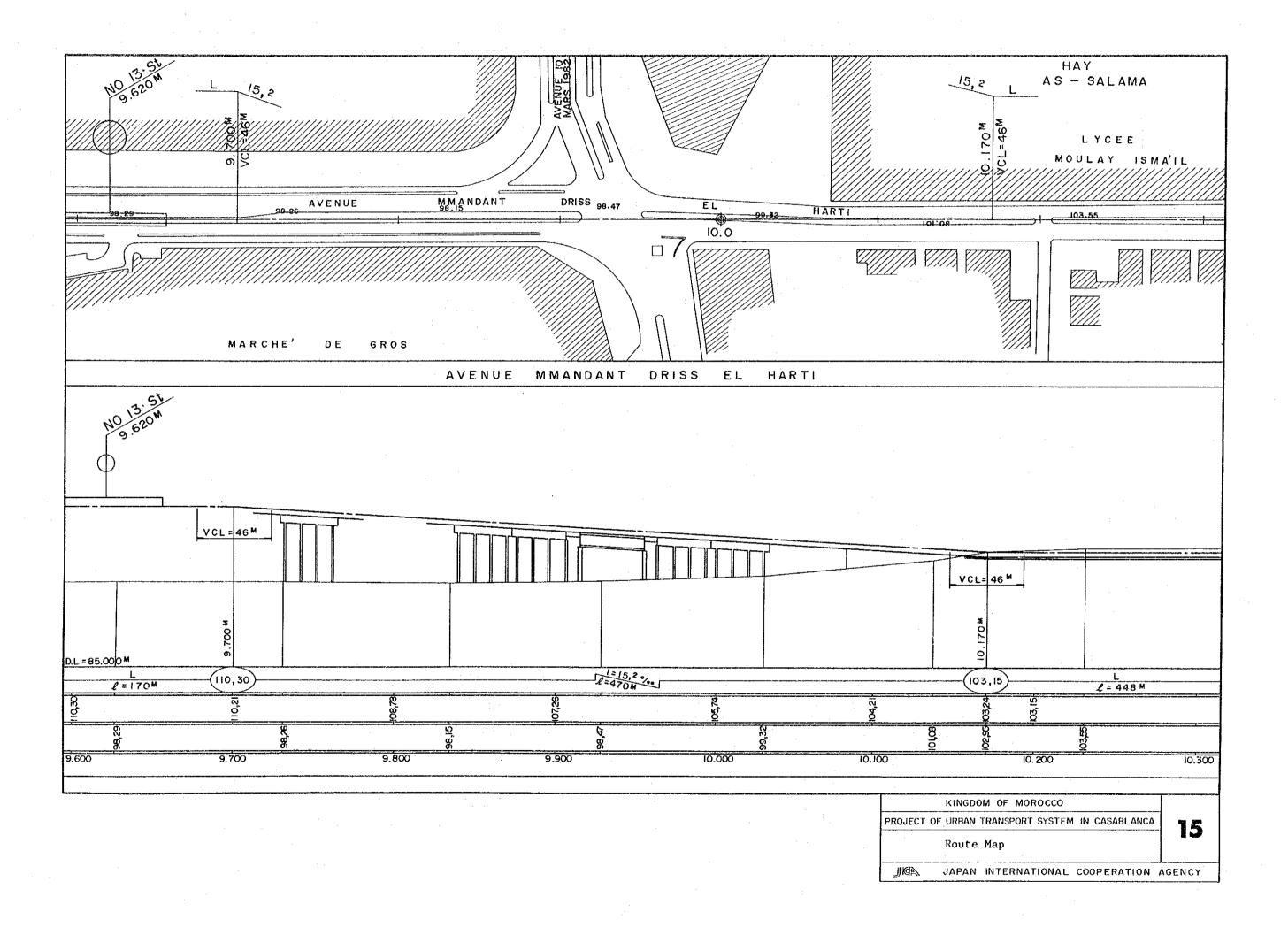


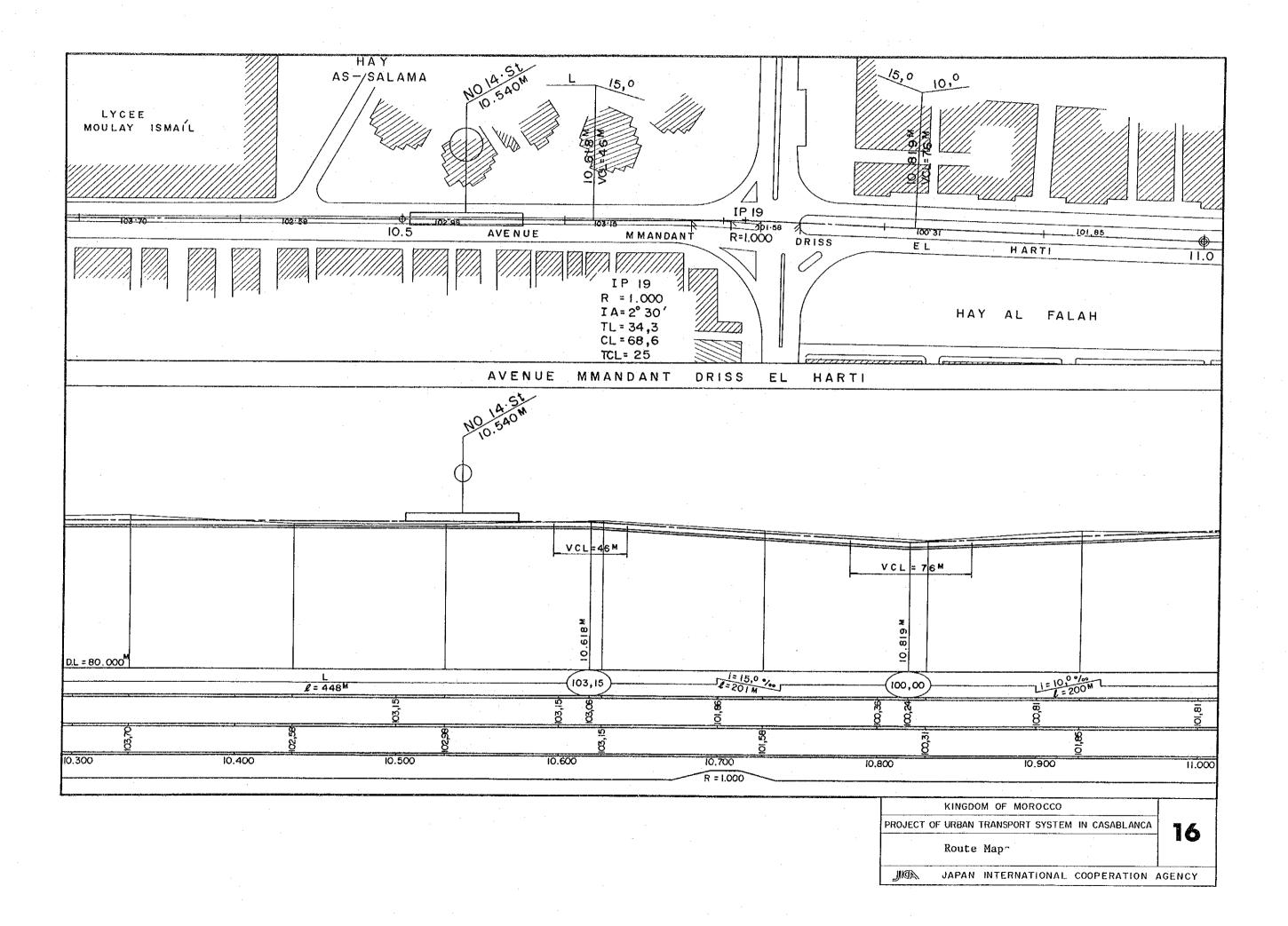


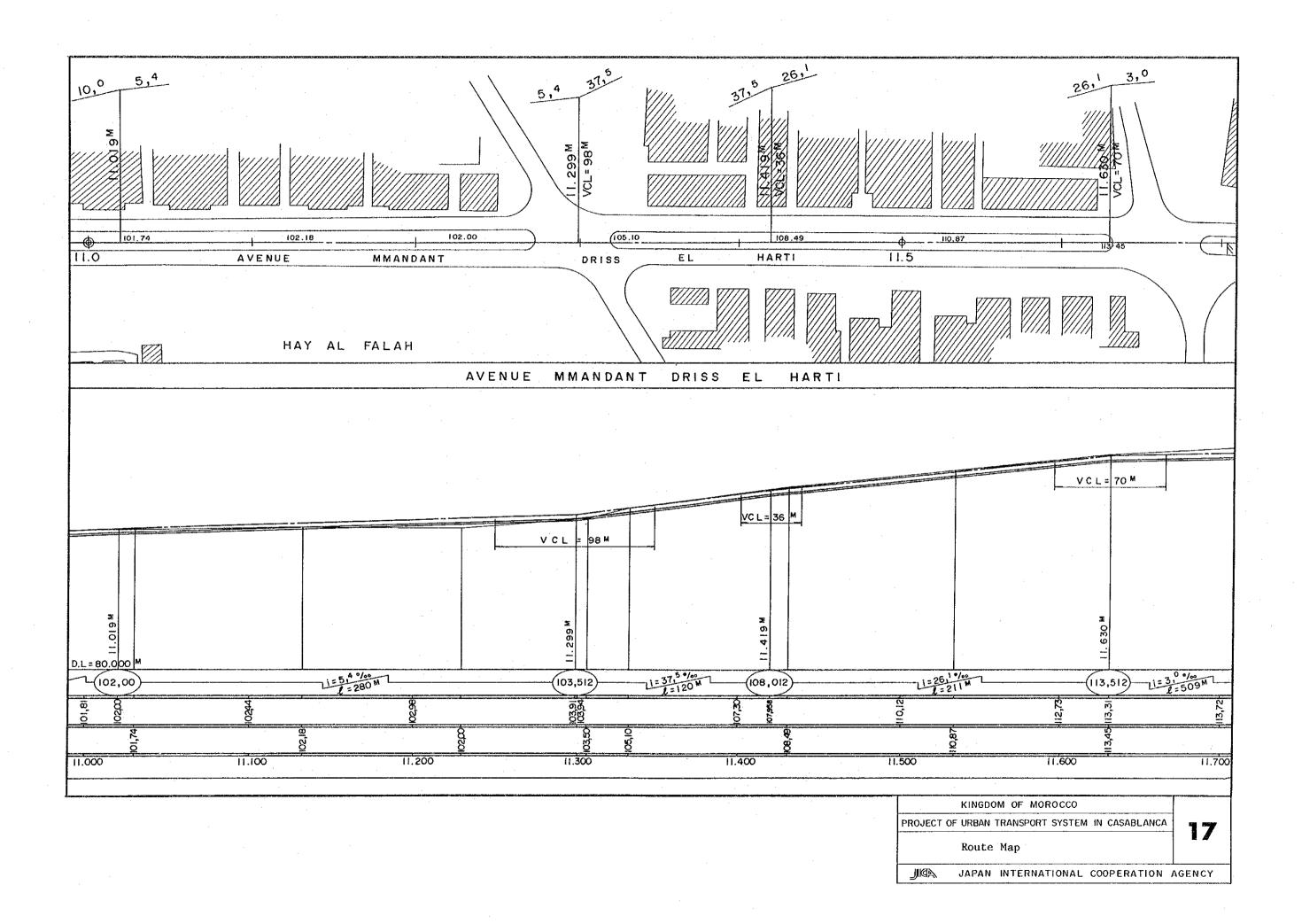


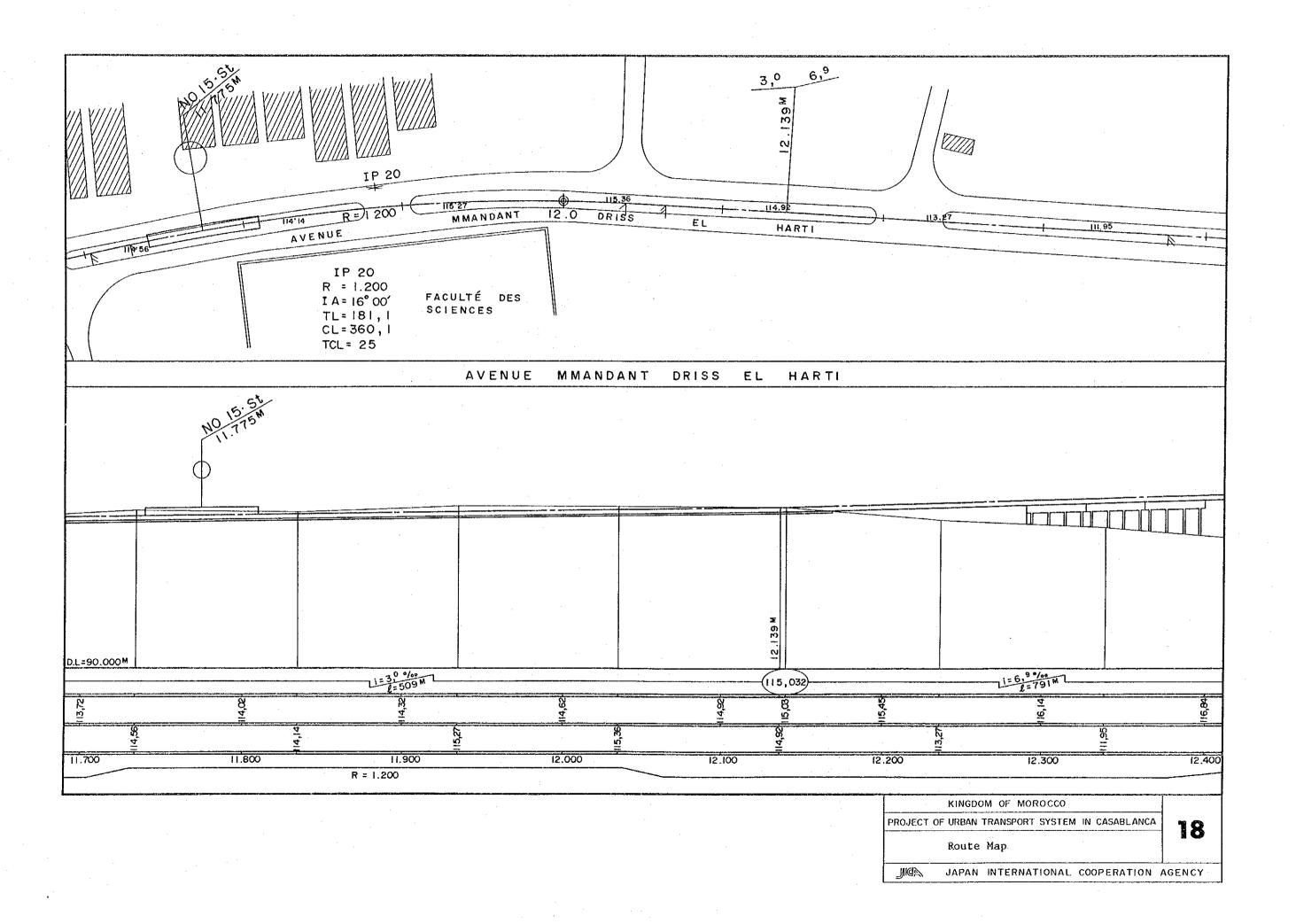


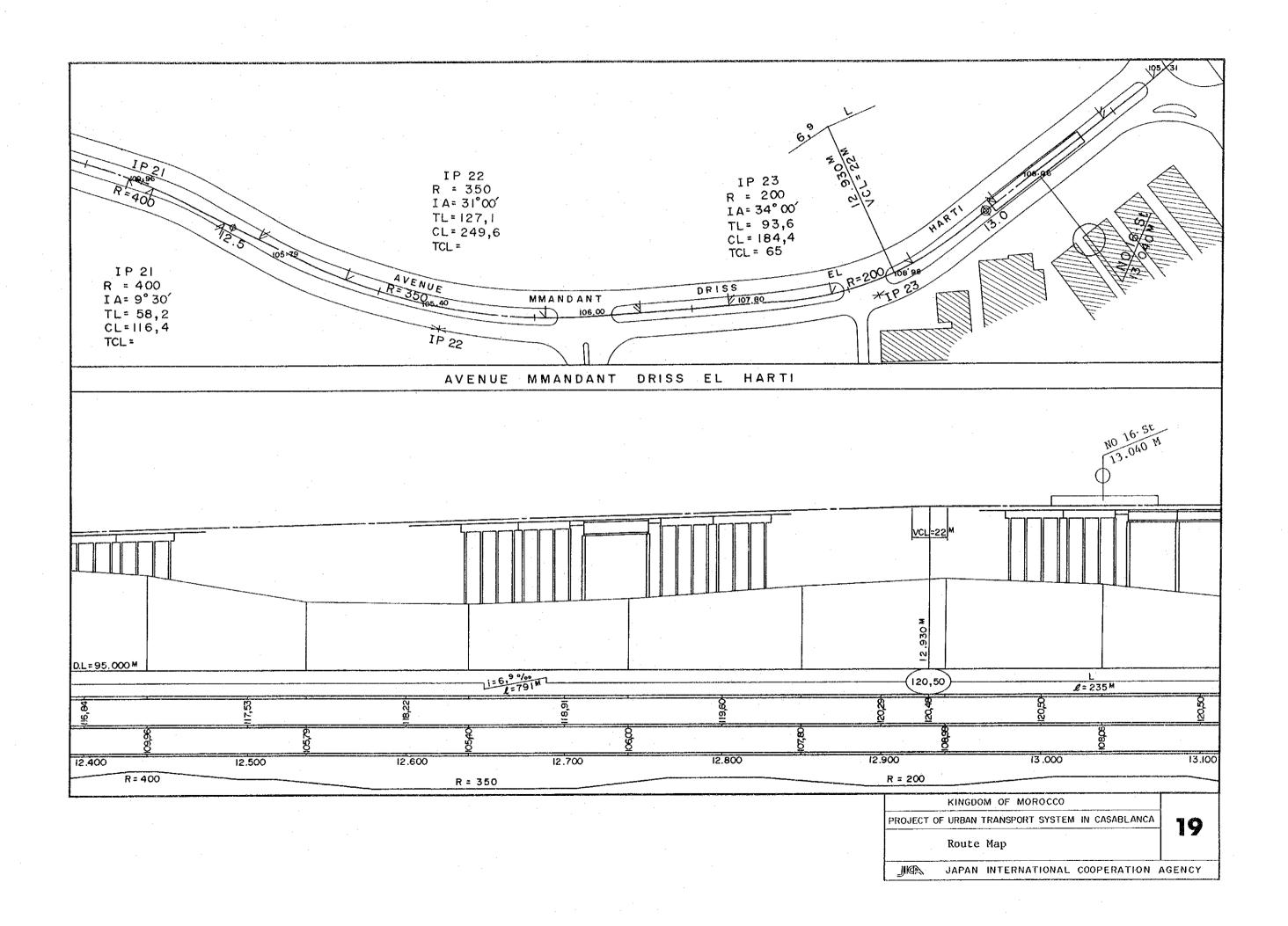


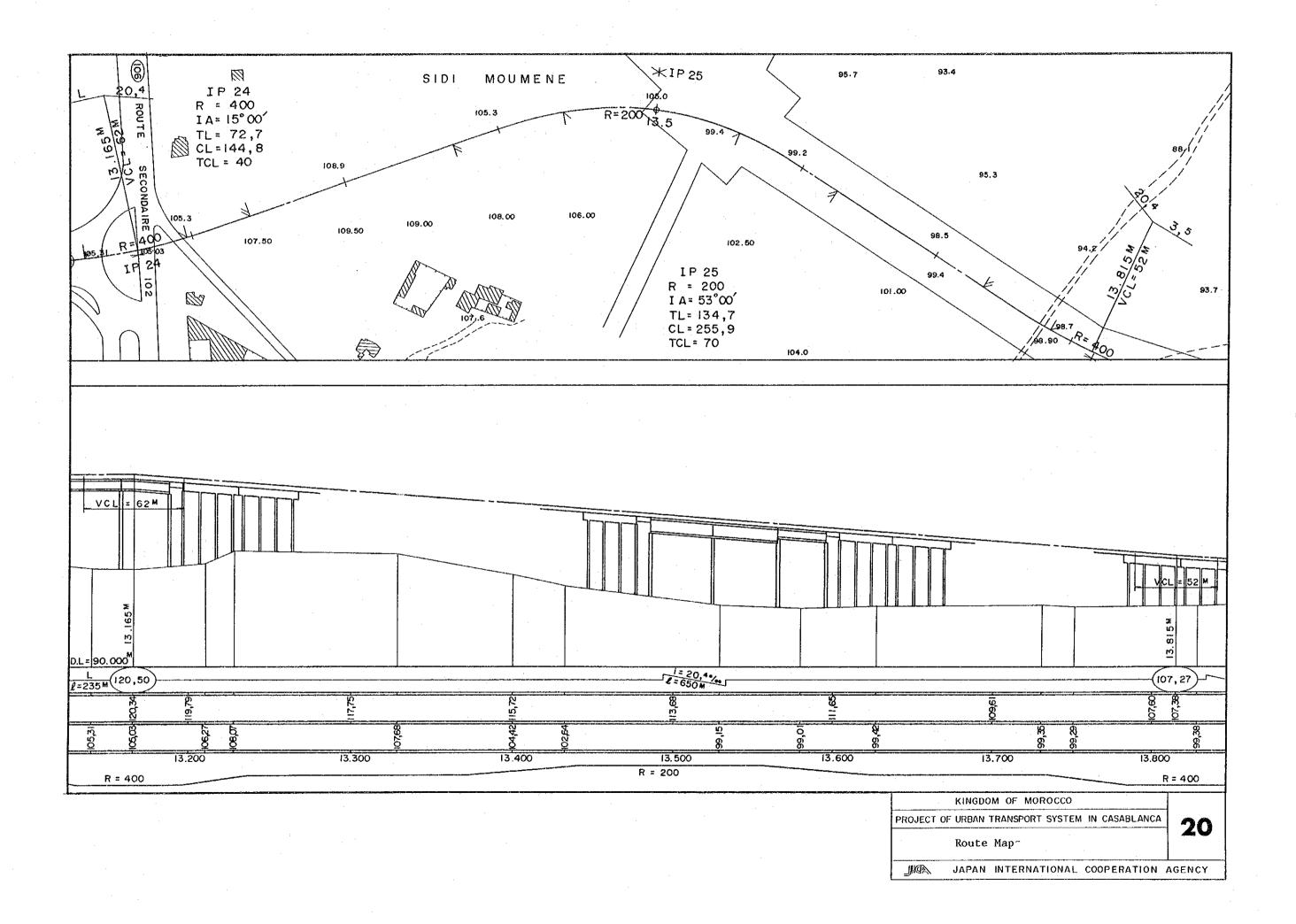


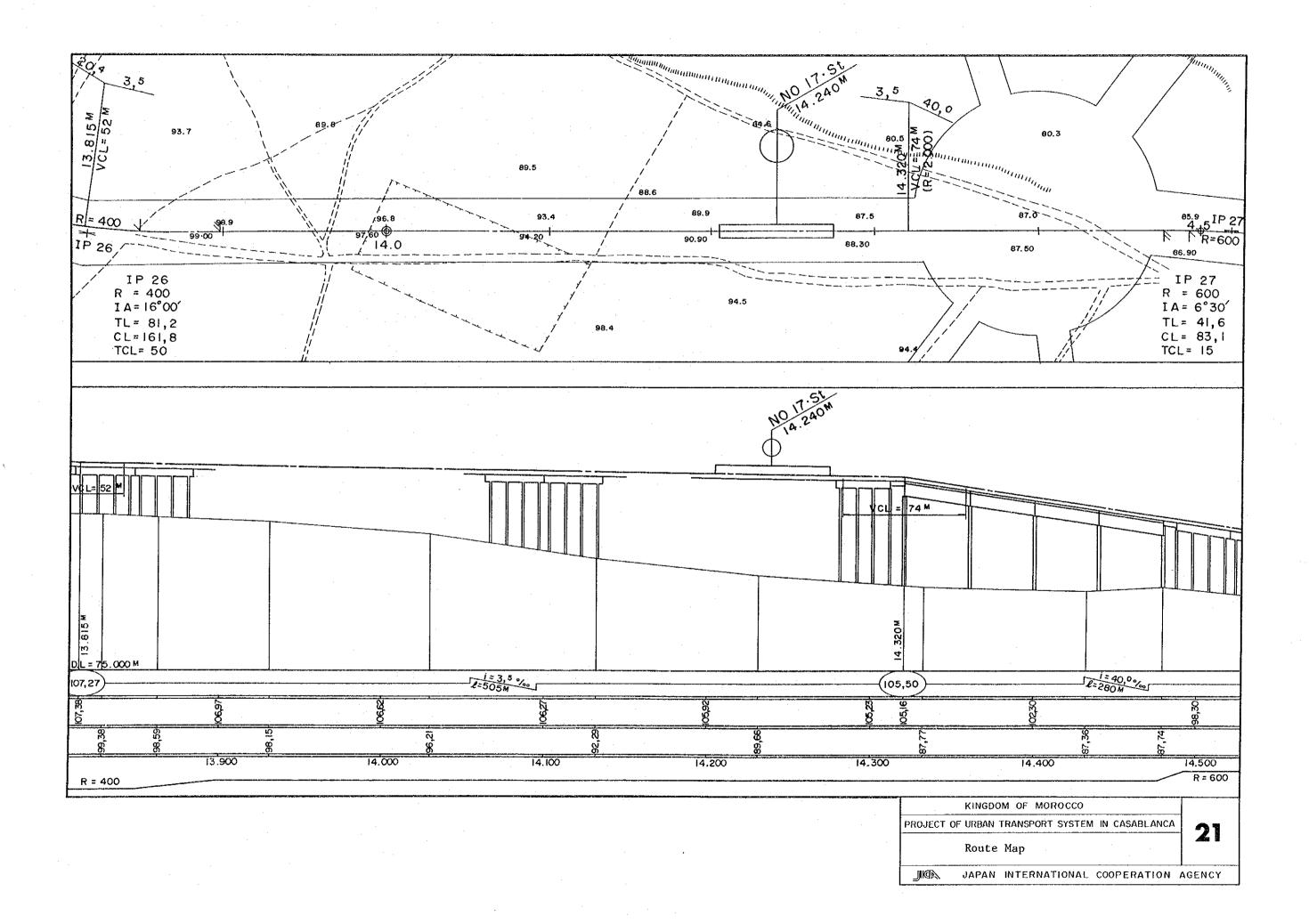


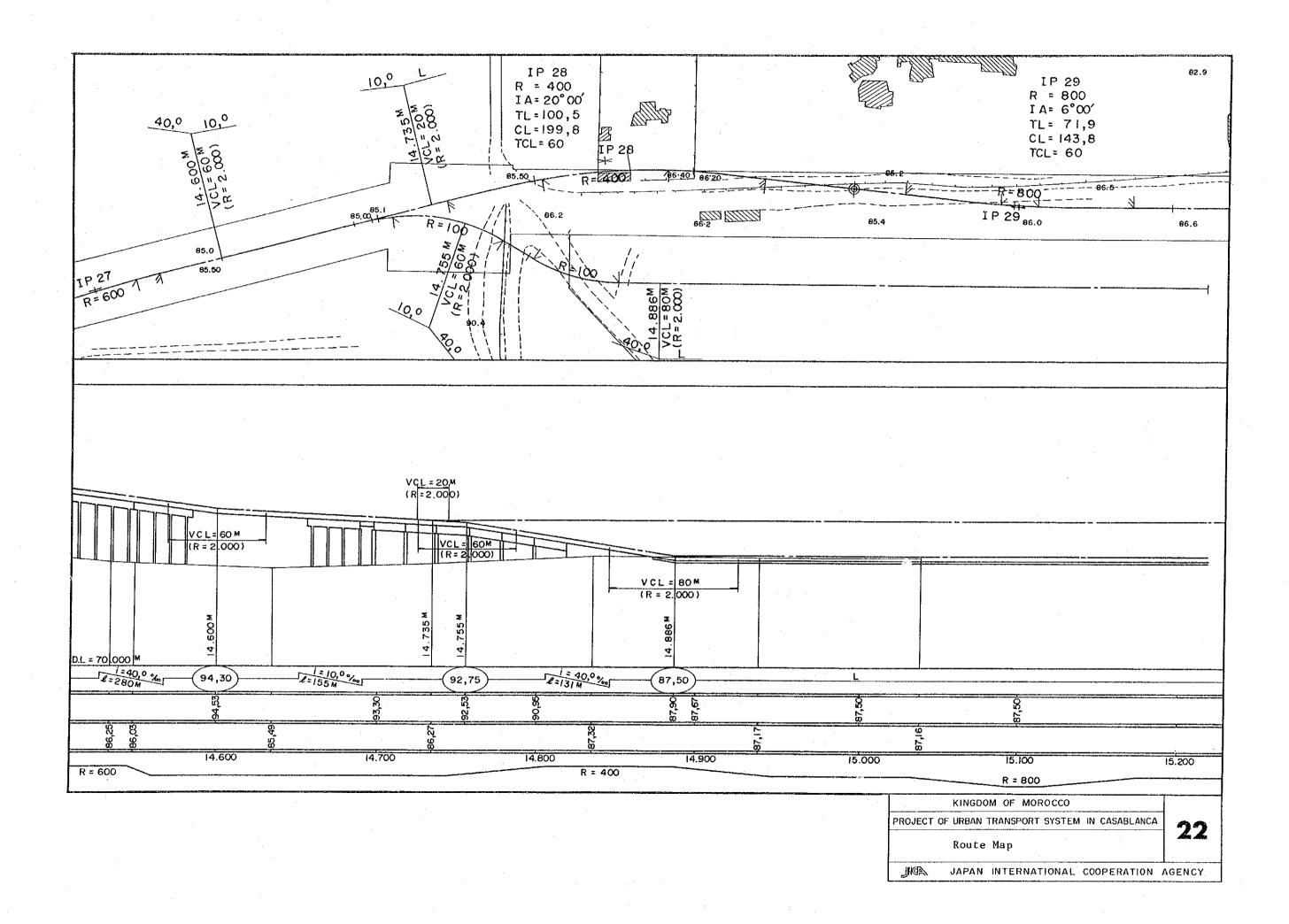





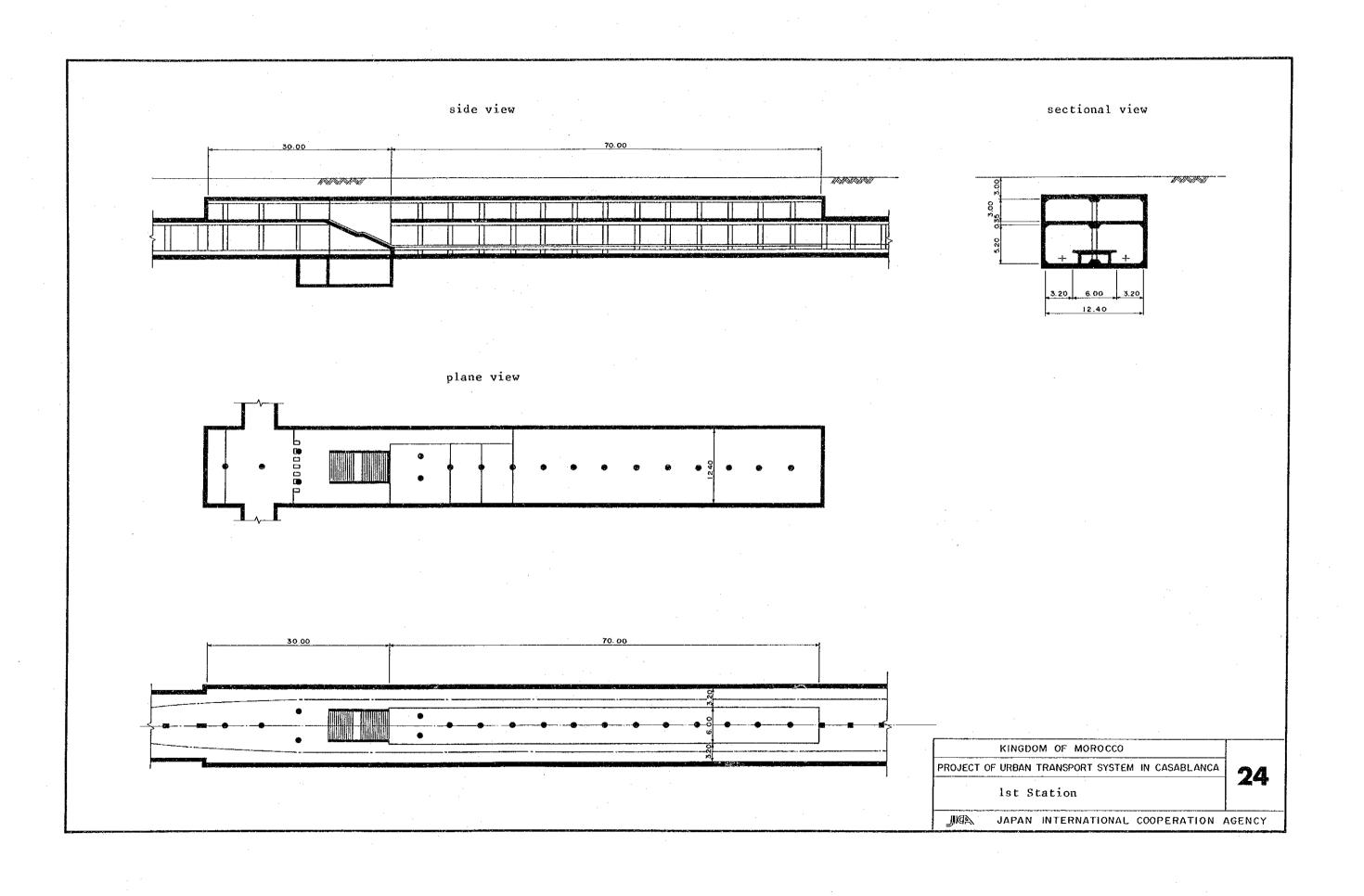


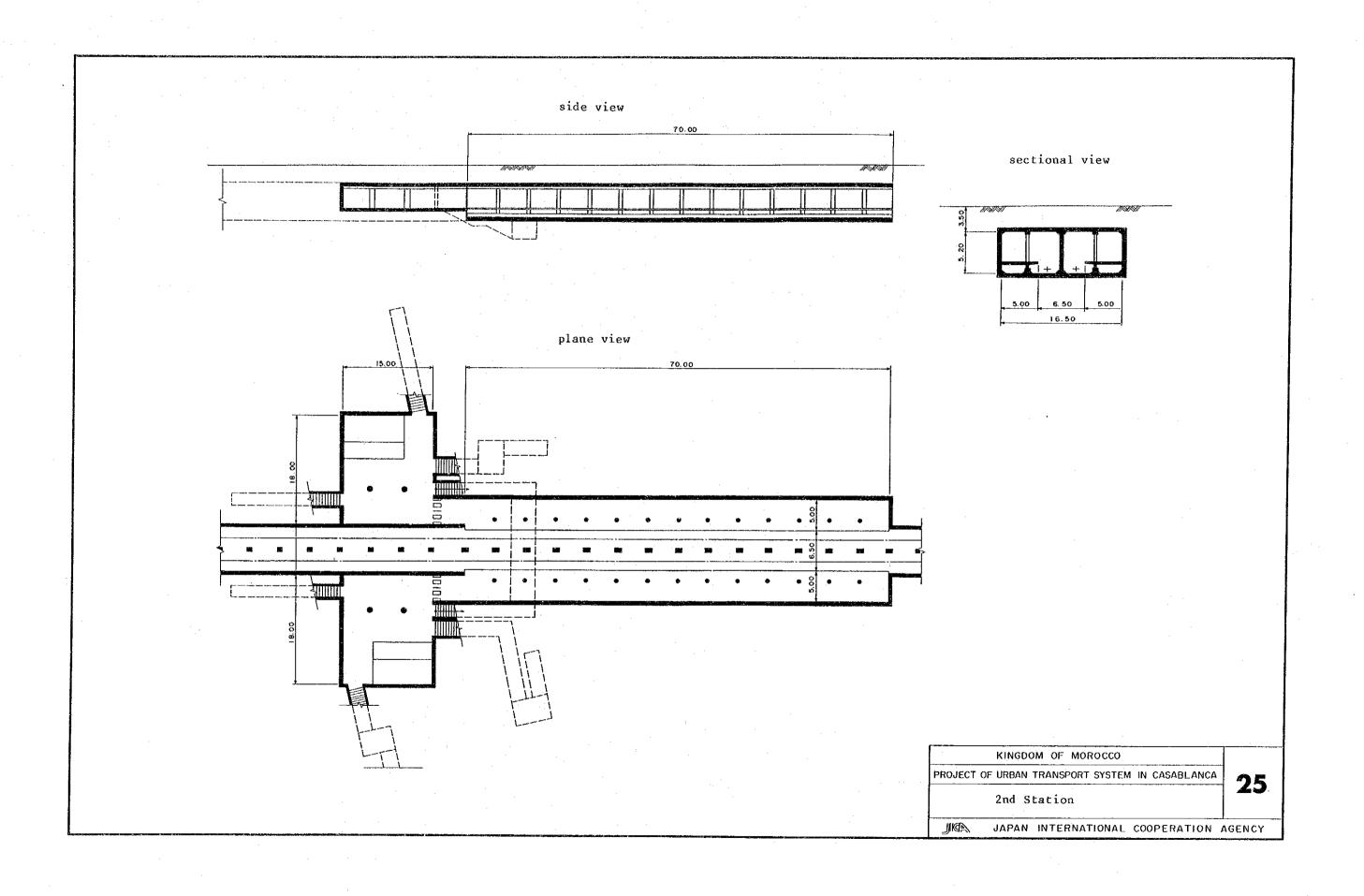


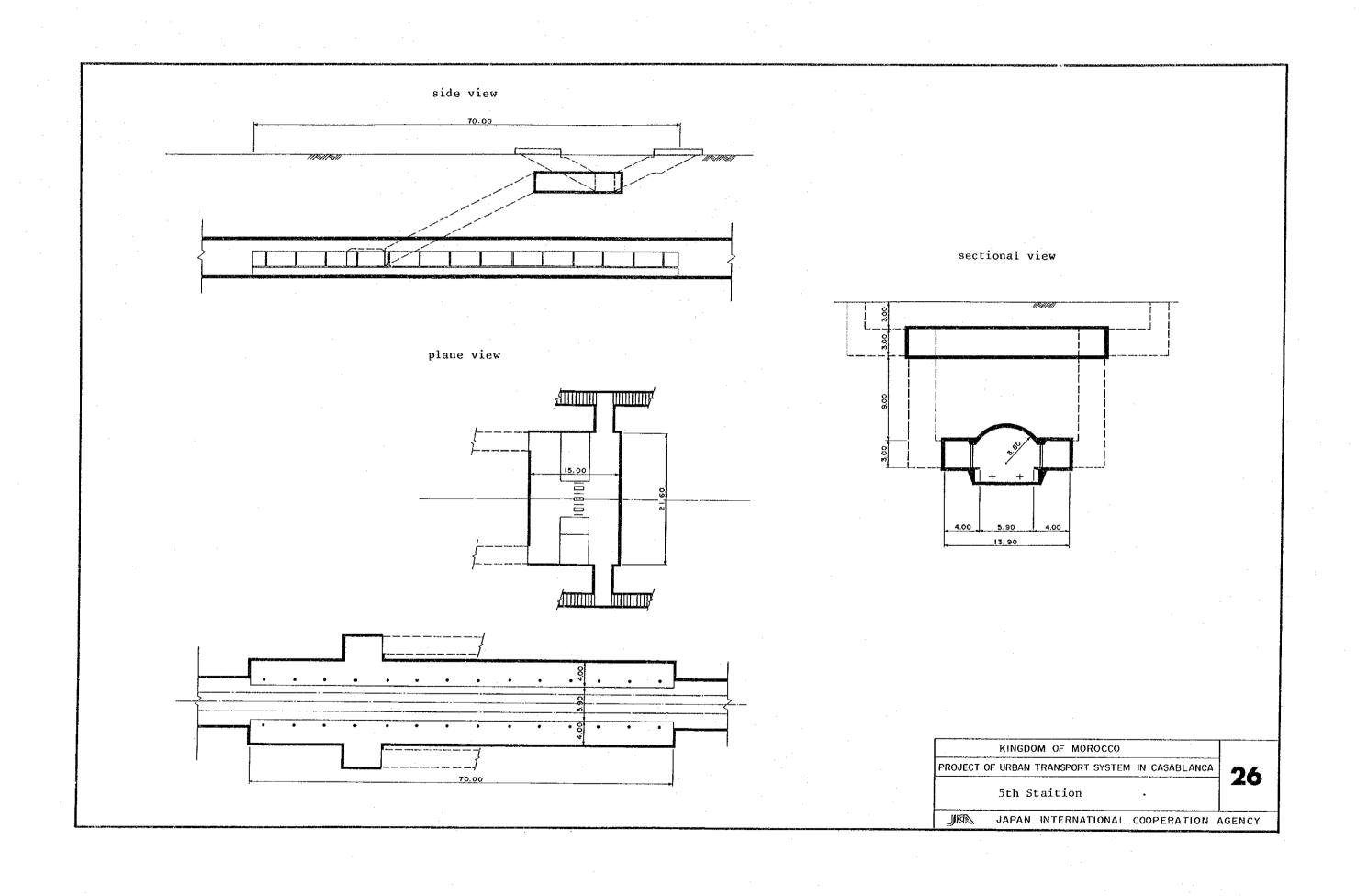


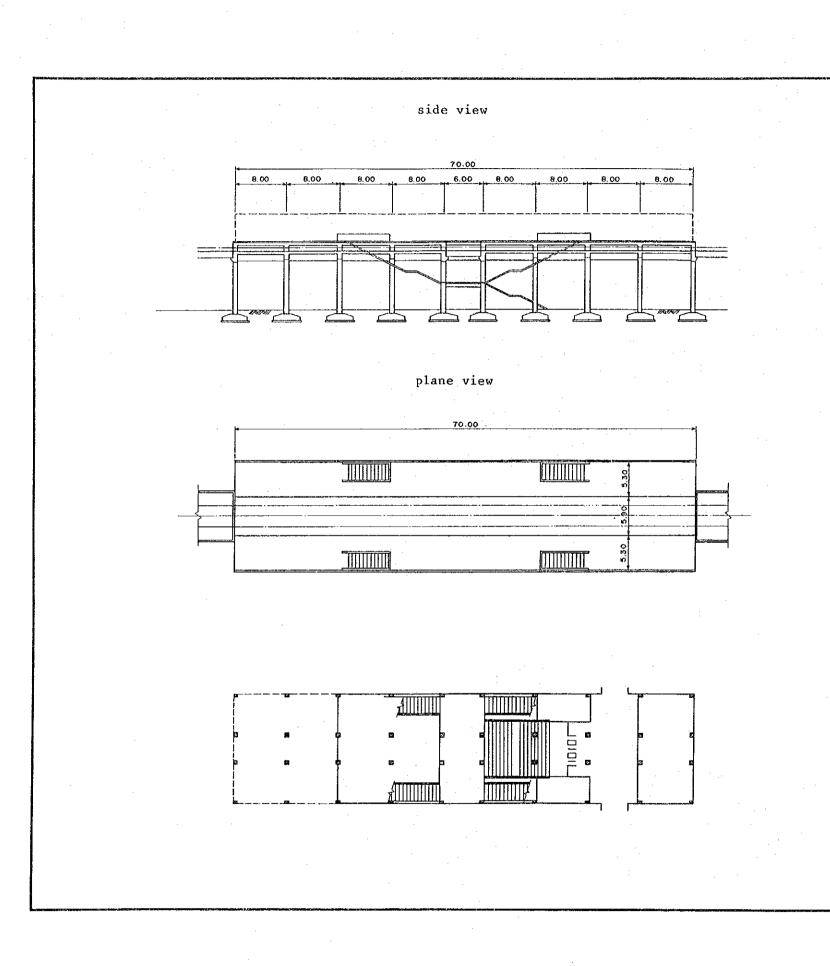




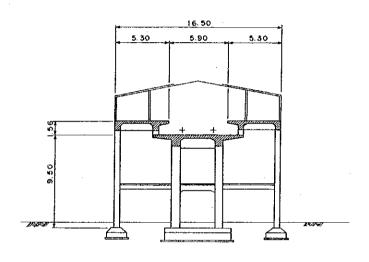








sectional view



KINGDOM OF MOROCCO		
PROJECT OF URBAN TRANSPORT SYSTEM IN CASABLANCA	27	
11th Station	A. I	
JIMA JAPAN INTERNATIONAL COOPERATION	AGENCY	

