

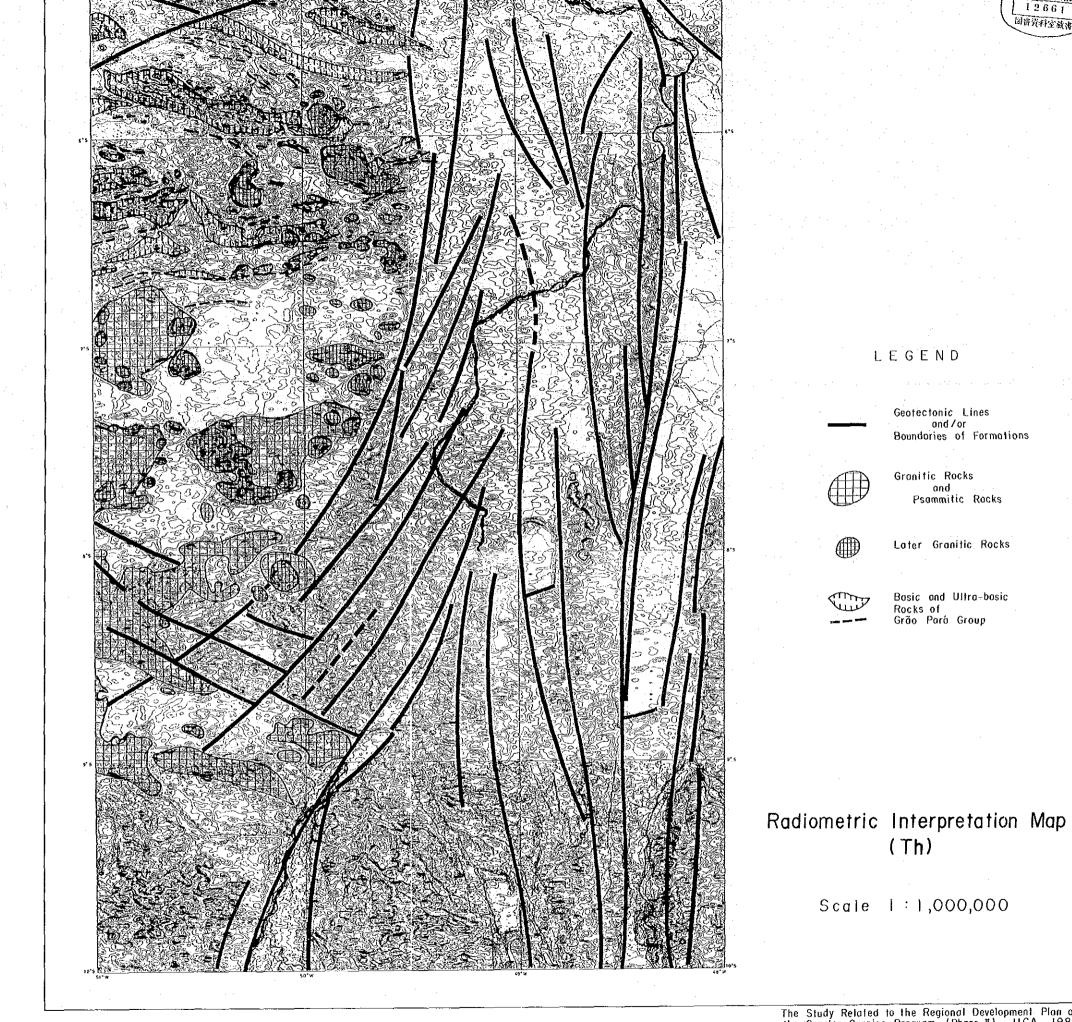


Geotectonic Lines and/or Boundaries of Formotions


Granitic Rocks and Psammitic Rocks

Later Granitic Rocks

Basic and Ultra-basic Rocks of Grão Pará Group



The Study Related to the Regional Development Plan of the Greater Carajas Program (Phase II), JICA, 1985



LEGEND

Geotectonic Lines and/or Boundaries of Formations

Granitic Rocks and Psammitic Rocks

Later Granitic Rocks

Basic and Ultra-basic Rocks of Grão Pará Group

(Th)

Scale | : 1,000,000

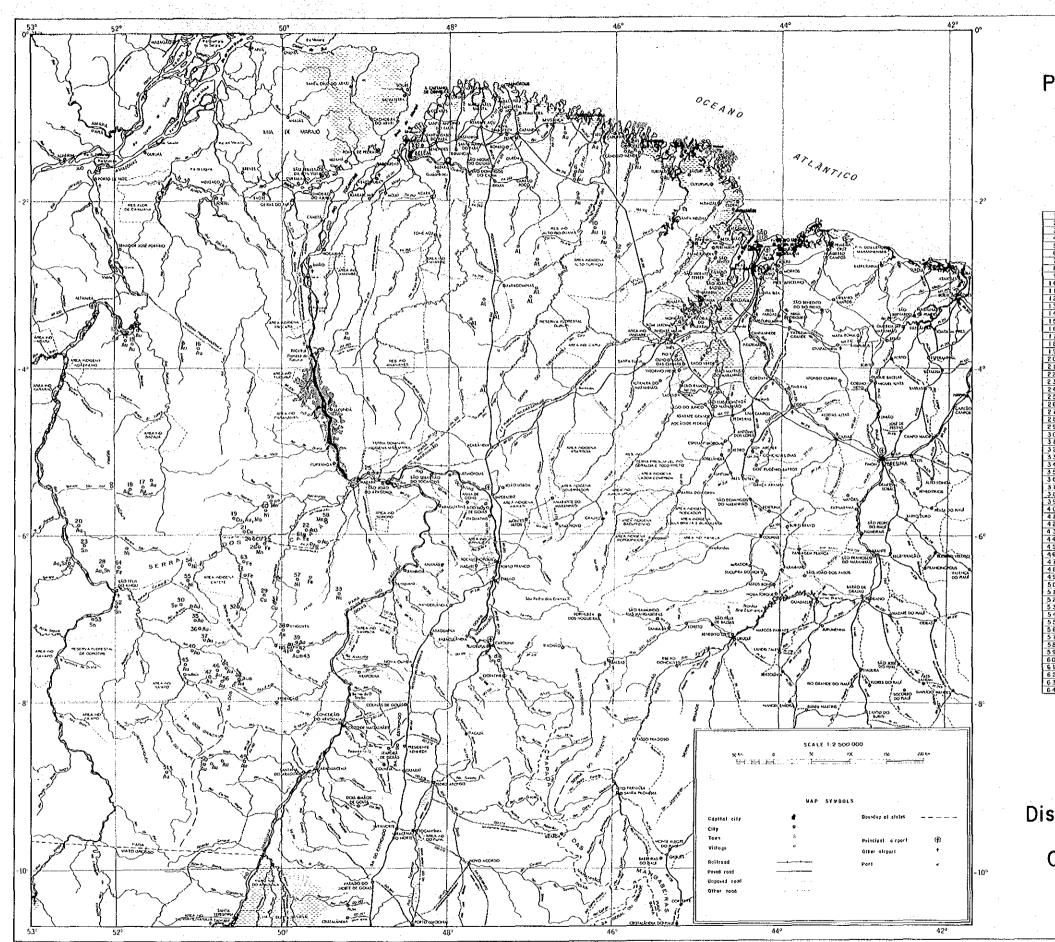


Plate IV-1

国際協力非業団 12661 図書資料室蔵書

	4
	ame of Ore Deposits
1	Mboroj Aurizono
3	Pirecouo
4	Murici
5	Formigueiro Macocos
7	Caltevaro
8	Cachoeleo S.pedeo
10	Chega - Tudo
11	Olinda
12	Nontes Aureos Groto Funda
14	Grota do Japão
.15	Grota do Acci
16	Joel
18	Joel I Joel 2
19	Salobo 3A
20	São Jose Pojuco
22	Serra Pelada
23	Porto Estrela
24	Bohio Mae Maria
26	Azul
27	Triunto
28	Aalānio Vicente Parauapebas
30	Velho Guilherme
31	Diademo
32	Pium Serra do Tepa Campos. Allos
34	Campos Allos
35	Bateio
36	Giovani Pisto Branco
38	S. Miguel
39	ldentidade Cruz
41	Lagoa Seca
42	Mamão
43	Bobecu
45	Macedănia Morio Bonita
46	Esoadika
47	Torzan Guará – Paró
49	Forguiho
50	Seera do Inojo
51	Rio Dourado Mocombo
53	Sao Francisco
54	Pumo
55 56	Onça Camaru
57	Vermelho
58	Sereno
59 60	Serro Buritiroma Madeiro
61	Comine & Lasse
62	Carajas S. Norte
63 64	Carajos S. Sul Carajas S.S. Felix
<u> </u>	

Distribution Map of Ore Deposits

The Study Related to the Regional Development Plan of the Greater Carajas Program (Phase II), JICA, 1985

